STATE OF MONTANA SALE #2040 PROPERTY REAL ESTATE APPRAISAL VALLEY COUNTY, MONTANA



PREPARED FOR

STATE OF MONTANA DNRC ATTN: BRENT NEACE P.O. BOX 201601 1539 ELEVENTH AVENUE HELENA, MT 59620-1601

PREPARED BY

J. SCOTT CROSBY MONTANA CERTIFIED GENERAL REAL ESTATE APPRAISER COWLEY, WYOMING

&

VALERIE CROSBY MONTANA CERTIFIED GENERAL REAL ESTATE APPRAISER COWLEY, WYOMING

> APPRAISAL REPORT DATE OF VALUATION – APRIL 23, 2024

Crosby Analytics, LLC P.O. Box 742, Cowley, WY 82420 • Phone: (307) 548-2079 • Email: scottcrosby@crosbyanalytics.com

June 17, 2024

State of Montana DNRC Attn: Brent Neace Real Estate Specialist P.O. Box 201601 1539 Eleventh Avenue Helena, MT 59620-1601

Re: State of Montana Sale #2040 Real Estate Appraisal, Valley County, MT

Dear Mr. Neace:

Transmitted herewith is our report covering the findings and conclusions resultant from our inspection of the above referenced property. The facts and opinions of the As Is Fee Simple Market Value, based on cash, as of April 23, 2024 as follows:

State of Montana Property Real Estate & Improvements	\$115,000.00
State of Montana Property Real Estate	\$ 85,000.00
Improvements	\$ 30,000.00

The main body of our report provides you with detailed studies, as well as the assumed limitations placed upon this work product by the undersigned. You will also find the development of Market Value. If any of the Hypothetical Conditions or Extraordinary Assumptions on page 10 are different from what is shown, the market value may change. The use of these Hypothetical Conditions might have affected the assignment results. The Appraisers have not performed appraisal services regarding the subject property within the three-year period immediately preceding the agreement to perform this assignment. Please review this material carefully so that you will properly understand our working guidelines.

We trust this report will be found satisfactory for your needs. The appraisal is an Appraisal Report and the clients are State of Montana, Montana Board of Land Commissioners (Land Board), and Department of Natural Resources and Conservation (DNRC). The values of the appraised property are based on cash. If any additional detail is required, please do not hesitate to call upon us. Our conduct in the preparation of this report has been governed by the Code of Ethics of the various professional organizations in which we ascribe.

Your confidence in allowing us to serve you is greatly appreciated, and we consider this work a privilege.

Respectfully submitted,

Scott Cuosly

J. Scott Crosby Certified General Real Estate Appraiser Wyoming Certificate #1512, Montana Certificate #8183 Idaho Certificate #4314, North Dakota Certificate #21769 South Dakota Certificate #1659CG-R

Valence Croshy

Valerie Crosby Certified General Real Estate Appraiser Wyoming Certificate #1995, Montana Certificate #13693

• Real Estate Appraisals •

Title Page	1
Transmittal Letter	2
Table of Contents	3
Summary of Salient Facts	5
Introduction	6
Authorization	6
Statement of Limiting Conditions	6
Appraisal Process	8
Statement of Competency	8
Purpose of Appraisal	9
Effective Date of Appraisal	9
Estate to be Appraised	
Intended Use of Appraisal	9
Sale History of Property	9
Hypothetical Conditions	.10
Extraordinary Assumptions	.10
Distribution of Value	.10
Scope of Work	.10
Map Sources	.11
Legal Description	.11
State Location Map	.12
County Location Map	.13
Area Description	.14
Property Description	.14
Location & Roads	.14
Markets	
Community Facilities	.15
Climate	.15
Property Operation	.15
Land Use	.15
Flood Plain	.15
Accessibility	.15
Physical Features	.16
Soils	.16
Vegetation	.16
Weeds	.17
Water	.17
Government Programs	.17
Livestock Carrying Capacity	.17
Hazards & Detriments	.17
Garbage Dump	.17
Fuel Tanks	.17

TABLE OF CONTENTS

Zoning & Mineral Rights	17
Fences	17
Utilities	17
Real Estate Taxes	
Environmental Audit	
Valuation	
Highest & Best Use	
Market Value	20
Exposure Time	20
Marketing Time	20
COVID-19 Pandemic	21
Approach to Value	21
Comparable Sales	21
Comparable Sales Chart	26
Improvement Description & Valuation	27
Cost Approach	
Sales Comparison Approach	
Income Approach	
Reconciliation	
Appraisal Certificate	
Qualifications of Appraiser	34
Addendum	
Engagement Letter	
Scope of Work	
Appraiser License	
Photographs of Property	
Picture Location Map	
Land Mix Adjustments	
Property Map	
Topography Map	
Soils Map	
Comparable Sales Location Map	
Exposure Time Support	
Market Adjustment Support	
Water Right	

SUMMARY AND SALIENT FACTS

<u>Owner of Record:</u>	State of Montana General Delivery Helena, MT 59620
Location:	Nashua, MT.
Property Address:	Nashua Boulevard/Old US 2 Nashua, MT 59248
Property Parcel #'s:	4002000936
Interest Appraised:	Fee simple unencumbered value of the property as a whole for Sale #2040.
Date of Value:	April 23, 2024
Property Description:	2.82 acres of land.
Zoning:	None
Highest and Best Use:	Rural Residential
<u>Conclusion of Value:</u> State of Montana Real Estate & Improvem State of Montana Real Estate Improvements	ents \$115,000.00 \$ 85,000.00 \$ 30,000.00

Authorization:

Scott Crosby and Valerie Crosby have been authorized to appraise real estate vested to the State of Montana. The property is in Valley County, Montana. Authorization to do the appraisal was given by Deidra Kloberdanz, Lands Section Supervisor, DNRC, PO Box 201601, Helena, MT 59620-1601. The clients are the State of Montana, the Montana Board of Land Commissioners (Land Board), and the Department of Natural Resources and Conservation (DNRC). The appraisal is written as an Appraisal Report under the guidelines of the Uniform Standard of Professional Appraisal Practice.

Statement of Limiting Conditions:

- 1. The information contained in this report was gathered from reliable sources, but is no way guaranteed.
- 2. It is assumed that the title of this property is good and merchantable and that there are no encumbrances which cannot be cleared through regular processes.
- 3. The Appraisers did not search validity of title, nor do they assume responsibility for corrections which survey of the property may reveal. A title report was not provided to the appraisers showing the legal description, easements or any clouds that may be on the title. It is assumed that there are no clouds on the title that would affect value. The legal description of the various properties was taken from the respective County Assessors computer records. It could be possible that not all the properties were on the computer records. A title search would be the only way to verify the accuracy of the legal description used for this appraisal.
- 4. This report is not to be reproduced in part without written consent of the Appraisers.
- 5. The employment of Crosby Analytics to make this appraisal is not in any manner contingent upon the value reported.
- 6. The value of the land and improvements (if applicable) as contained in this report are constituent parts of the total value and neither is to be used in aiming a summation appraisal by a combination of value created by another Appraiser.
- 7. The total purchasing power of the dollar is the basis for the value reported.
- 8. We are not required to give testimony in court with reference to the subject property unless further written arrangements are made.
- 9. Scott Crosby personally inspected the appraised property.
- 10. Neither all nor any part of the contents of this report shall be used for any purposes by anyone but the client without the previous written consent of the Appraiser; nor shall it be conveyed by anyone to the public through advertising, public relations, news, sales, or other media without the written consent and approval of the author, particularly as to valuation and conclusions, the identity of the Appraisers or firm with which they are connected.
- 11. The Appraisers assume that there are no hidden or unapparent conditions of the property, subsoil, or structures, which would render it more or less valuable. The Appraisers assume no responsibility for such conditions, or for engineering which might be required to discover such factors.
- 12. Unless otherwise stated in this report, the existence of hazardous or nonhazardous material, which may or may not be present on the property, was not observed by the Appraisers. The Appraisers have no knowledge of the existence of such materials on or in the property. The Appraisers, however, are not qualified to detect such substances. The presence of substances such as asbestos, ureaformaldehyde am insulation, pesticides, herbicides, petroleum products, or other potentially

hazardous materials may affect the value of the property. The value estimate is predicated on the assumption that there is no such material on or in the property (unless specifically identified) that would cause a loss in value. No responsibility is assumed for any such conditions, or for any expertise or engineering knowledge required to discover them. The reader is urged to retain an expert in this field.

- 13. This appraisal can be reviewed by the American Society of Farm Managers and Rural Appraiser Ethics Committee for compliance with their Code of Ethics and Standards of Professional Practice without permission of the Client.
- 14. Should mathematical, judgmental, or data errors be found in this report the Appraisers reserve the right to make corrections.
- 15. The Appraisers are **not responsible** for any Federal or State Income Tax consequences that may result from the values arrived at in this appraisal.
- 16. The **liability of the Appraiser and employees is limited to the client and to the fee collected.** Further, there is no accountability, obligation, or liability to any third party. If this report is placed in the hands of anyone other than the client, the client shall make such party aware of all limiting conditions and assumptions of the assignment and related discussions. The Appraiser assumes no responsibility for any costs incurred to discover or correct any deficiencies of any type present in the property; physically, financially, and legally.
- 17. The State of Montana is a "non-disclosure" state and as such, sale prices of real estate are not publicly recorded, therefore, few centralized sources of sale prices for real estate transactions exist. In addition, no one associated with a real estate sale transaction is obligated to release or verify information. The client is hereby notified that it is possible there may be sales of comparable properties of which we have no knowledge and, therefore, have not been analyzed herein. The information presented herein has been gathered from sources deemed reliable and every effort has been made to ensure its accuracy.
- 18. If applicable, furnishing and equipment, personal property or business operations except as specifically indicated and typically considered as part of the real estate, have been disregarded with only the real estate being considered in the value estimate unless otherwise stated. If applicable, all irrigation equipment including pumps, sprinkler systems, gated irrigation pipe, headgates and any other items required to provide irrigation water to the land are included in the irrigated land value.
- 19. This appraisal is written as an Appraisal Report according to the Uniform Standards of Professional Appraisal Standards. Our office file may contain additional information relating to valuation not included in this report.
- 20. Unless otherwise disclosed in this report, we have provided no services, as an appraiser or in any other capacity, regarding the property that is the subject of this report within the three-year (36-months) period immediately preceding the agreement to perform this assignment.
- 21. ACCEPTANCE OF, AND/OR USE OF, THIS APPRAISAL REPORT BY THE CLIENT OR ANY THIRD PARTY CONSTITUTE ACCEPTANCE OF THE ABOVE CONDITIONS.

Appraisal Process:

An appraisal is defined as:

"The act or process of developing an opinion of value; an opinion of value. An appraisal must be numerically expressed as a specific amount, as a range of numbers, or as a relationship (e.g., not more than, more than, not less than, less than) to a specified amount." (Appraisal Institute, The Dictionary of Real Estate Appraisal, Sixth Edition)

An appraisal is based on an impartial or unbiased perspective; it is not made for the purpose of favoring a specific cause or any particular part. The appraisal process is an orderly procedure in which the data used in estimating the value of the subject property is assembled, classified, analyzed, and interpreted into a final opinion or conclusion. The conclusion of market value is developed through a course of accepted analytical procedure reflecting only the opinion(s) of the appraisers involved in the analysis.

The first step in this process involves defining the appraisal problem: that is, the identification of the real estate, the effective date of value estimate, the identification of the property rights to be appraised, and the type of value sought. Detailed market information pertaining specifically to the subject property's value is then collected and analyzed. This market information includes an area and neighborhood analysis, site and improvement analysis, highest and best use analysis, and the application of specific approaches used in estimating the property's value. The final step in the appraisal process is the reconciliation of correlation of the values as indicated by the applicable valuation approaches. The following report details the entire appraisal process.

Statement of Competency:

The Competency Provision of the <u>Uniform Standards of Professional Appraisal Practice</u> (USPAP) recognizes that the background and experience of appraisers can vary widely, and that a lack of knowledge or experience can lead to an inaccurate or inappropriate appraisal practice. Perfection is impossible to attain, and competence does not require perfection. However, an appraiser must not render appraisal services in a careless or negligent manner. This rule requires an appraiser to use due diligence and due care. The Competency Provision states:

An appraiser must determine, prior to agreeing to perform an assignment, that he or she can perform the assignment competently. Competency requires:

- 1. the ability to properly identify the problem to be addressed;
- 2. the knowledge and experience to complete the assignment competently; and
- 3. Recognition of, and compliance with, laws and regulations that apply to the appraiser or to the assignment.

The knowledge and experience of the signatory of this appraisal in the valuation of agricultural property is established, it is confirmed through the successful completion of numerous appraisals completed over the last 11 years. The signatory appraiser is certified as a General Real Estate

Appraiser by the Montana State Appraisal Board, in addition the appraiser is considered an Associate Appraiser by the American Society of Farm Managers and Rural Appraisers.

It is the opinion of this appraiser that all necessary and appropriate steps were taken to ensure that a properly developed appraisal has been completed. Valerie Crosby, General Real Estate Appraiser, assisted at a value and writing this appraisal.

Purpose of Appraisal:

The purpose of this appraisal is to determine the As Is Market Value (based on terms of cash) of the property. The definition of Market Value is included in the section of the report titled "Valuation."

Effective Date of Appraisal:

The effective date of the appraisal for the subject property is April 23, 2024. The property was inspected on April 23, 2024. This report was written on June 17, 2024.

Estate to be Appraised:

The estate or property right being appraised is the surface rights of record in the real property known as the State of Montana Sale #2040 property.

A title search has not been seen by the appraiser. The appraisal assumes that full and complete marketable title is available to the subject property, subject to standard easements, such as power lines and underground oil or gas pipelines.

Intended Use of Appraisal:

The intended use of the appraisal is to provide the State of Montana, the Montana Board of Land Commissioners (Land Board), and the Department of Natural Resources and Conservation (DNRC) (intended users) with a market value estimate of the property to be used in the decision-making process concerning the potential sale of said subject property. This is an **Appraisal Report**. The clients are the State of Montana, the Montana Board of Land Commissioners (Land Board), and the Department of Natural Resources and Conservation (DNRC).

Sales & Transfer History of Property:

The appraised property has been owned by the State of Montana for more than three years and is not listed for sale as of the date of this report. There have been no deed transfers on the property over the last three years. A deed filing does show up on the property, but it is in reference to a new survey, which was completed on the property.

Hypothetical Conditions:

Uniform Standards of Professional Appraisal Practice defines a hypothetical condition as "that which is contrary to what exists but is supposed for the purpose of analysis." The following are the hypothetical conditions upon which this appraisal is based:

- 1. The land and improvements are in fee simple ownership.
- 2. The land is vacant for arriving at a value on the state-owned home site.

The readers of this report need to be aware that the use of any Hypothetical Conditions might have affected the assignment results.

Extraordinary Assumptions:

An extraordinary assumption presumes as fact otherwise uncertain information about physical, legal, or economic characteristics of the subject property or about conditions external to the property. There are no extraordinary assumptions upon which this appraisal is based.

Distribution of Value:

Value as assigned in this report applies to the real estate as described and is based on the unencumbered value. It does not consider the value of personal property. As noted herein, a separate contributory value analysis of any existing mineral rights or water rights is not made. Water rights are considered as part of the overall values as assigned to the real estate and their values are reflected by the land values exhibited in the market. In other words, water rights are considered part of the value identified for the various land classes. All livestock water facilities such as dams, wells, spring developments, fences, and irrigation equipment, if applicable, are included in the land value.

Scope of Work:

The property was inspected on April 23, 2024. Scott Crosby inspected the property. Brent Neace and Don Pyrah, DNRC representatives, accompanied the appraiser. Valerie Crosby assisted in analyzing sales comparisons, writing the appraisal, gathering information, and creating maps. The final opinion of value was determined by Scott Crosby and Valerie Crosby. A conversation was had with Brent Neace and Don Pyrah concerning the appraised property. We analyzed several real estate sales that have taken place in the area during the last 3 to 4 years. We considered the cost, sales, and income approach to value in arriving at the final value of the property.

The income approach will not be utilized in arriving at a value for the subject property. The subject is located in an area with rural residential appeal. Buyers of the property would be more interested in the location of the property for rural residential use and/or as an add-on property rather than the income earning potential of the property. For these reasons, the income approach will not be used in this report.

Background property information was gathered from several sources including the County Assessor, the County Clerk and Recorder, the USDA Farm Service Agency, the State of Montana Department of Natural Resources, plus personal knowledge of the local and surrounding area.

The sales comparison, cost and income approaches to value were considered. To develop the opinion of value, the appraisers performed a complete appraisal process. In developing the Appraisal Report the appraiser uses (or considers) all applicable approaches to value and the value conclusion reflects all known information about the subject property, the market conditions and all pertinent available information. The appraiser is not responsible for unauthorized use of this report.

Map Source:

Included as an integral part of this appraisal report are maps of the appraised property. These maps were prepared by Valerie Crosby or others and, although they do not purport to represent a survey accuracy, it is believed that they are substantially correct and therefore adequately serve as visual reference to the property.

Legal Description:

The following is the legal description of the deeded lands being appraised. The acreage shown are the assessed acres and were verified with Valley County records and matches the legal description provided to the appraisers in the contract.

Township 28 North. Range 41 East. M.P.M., Valley County, Montana.

Section 36: C.O.S. 484, ACRES 2.82, TRACT 1 (24)	<u>2.82</u> AC
Total State of Montana Sale #2040 Deeded Land	2.82 AC

Leases

No leases are being considered in this report. A hypothetical condition is being used in this report that the property is not encumbered with a lease.

State Location Map



County Location Map



AREA DESCRIPTION

Valley County is located in the northeast portion of the state of Montana. The County is bordered by Canada to the north, Roosevelt County to the east, Phillips County to the west and McCone and Garfield Counties to the south. Created in 1893, Valley County is home to agricultural lands a former Air Force Base which gave way to the village of St. Marie. According to the United States Census Bureau, the county has a total area of 5,062 square miles, of which 4,926 square miles is land and 136 square miles is water. It is Montana's fourth-largest county by total area.

The 2020 census figures place Valley County's population at 7,578. Valley County ranks 28th in population among Montana's 56 counties. The age of the population was well distributed with 28.0% under the age of 18, 48.3% from 18-64, and 23.7% who are 65 years of age or older. The median age was 44.4 years, compared to 40.1 years for Montana as a whole.

Glasgow, the county seat, is located in northeast Montana. Glasgow had a 2020 population of 3,202. The population of northeastern Montana has been decreasing for several years. In Glasgow you'll find shopping, restaurants, and most of the county's commerce. Though it's a small town, you have choices of accommodations.

The Recreation areas around Fort Peck Lake are the largest draws for tourists to the county. These are well maintained by the Forest Service and offer camping, fishing, and hiking when in season. In particular, anglers visit the area seeking walleye trout, often during the annual fishing competition at Fort Peck.

U.S. Highway #2 crosses the county from east to west. State Highway #24 is the main north to south highway. Aside from the highways, the general area is well supplied with graded gravel and dirt county roads which make the main highways accessible to rural areas the majority of the time.

The major economy for the area is agricultural. The County has dry and irrigated cropland in addition to many acres of grazing lands. The Fort Peck Lake does provide good recreation income for the area.

PROPERTY DESCRIPTION

Location & Roads:

The State of Montana Sale #2040 property is located in Nashua, MT. The property is reached by traveling south from Nashua, where Highway 2 intersects Highway 117, on Highway 117 for approximately 0.04 miles. Turn right (southwest) onto Nashua Boulevard, a paved road, and travel for approximately 0.36 miles. This brings you to the turn-in to the improvements along the southern property boundary. The property is located near south central Valley County.

State and county location maps are shown on page 12 and 13.

Markets:

Grain markets are located at Nashua, Glasgow or Wolf Point, Montana. Livestock auction markets are located at Miles City or Sidney, Montana or Williston, North Dakota. Shopping markets are in Glasgow.

Community Facilities:

School for grades K-12 are located at Nashua, Montana. School bus service is reportedly available to the subject property. Medical facilities, including a hospital clinic, are located in Glasgow, MT. Major medical services are located in Billings, MT.

<u>Climate:</u>

The average annual precipitation, according to precipitation maps, is approximately 13.56 inches. The average precipitation for April 1 to September 31 is 10.48 inches. The frost-free period is an average of over 100 days.

Property Operation:

The property has historically been operated as rural residential use for a homesite. The land consists of slightly sloping, mostly open land with some improvements. There are some trees around the improvements and on the eastern side of the property. Water is provided by a well or city water.

Land Use:

The land current use as a whole is for a homesite.

Site 2.82 Ac

The land consists of mostly open grassland that is slightly sloping with improvements located on the property. There is water on the property for use through a well and city water.

Flood Plain:

There can be some occasional flooding of land along drainage ways. This flooding is generally due to rapid snow melt or heavy thundershowers. The property, as of the date of this report, is not located in a flood zone.

Accessibility:

The property is accessed off Nashua Boulevard/Old US 2, a paved road, which makes up the southern property boundary. The following map shows the property access road in yellow.



Physical Features:

The land is typical of land located in this part of Valley County. The land consists of a slightly sloping homesite area with grass and trees surrounding it. The elevation of the property is approximately 2,075 feet. The topography of the unit as a whole is conducive to its use as a homesite.

Soils:

The Soil Conservation Service has completed a published soil survey of Valley County. The title of the publication is "Soil Survey of Valley County Area, Montana." A copy of this publication can be had at the local FSA office. The following information was taken from online mapping software and is assumed to be correct. This is not a warranty.

Following is a brief description of the major soils that make up the State of Montana Sale #2040 Property:

SOIL CODE	SOIL DESCRIPTION	ACRES	%	CPI	NCCPI	CAP
46	Phillips loam, 0 to 4 percent slopes	2.5	88.97	0	18	3e
60	Sunburst clay loam, 15 to 60 percent slopes	0.31	11.03	0	4	7e
TOTALS		2.81(*)	100%	-	16.46	3.44

These soils are typical for the area and are suitable for a rural residential site.

Vegetation:

Dominant grassland species in the area include native grasses. There are some trees on the eastern side of the property.

Weeds:

No noxious weeds were seen on inspection. This is not a warranty.

Water:

Domestic water is provided by a well and city water. A water right was found through a simple search to be filed with the Montana Department of Natural Resources for the subject property. This water right will transfer with the property and can be found in the addenda of this report.

Government Programs:

The appraiser is not aware of any FSA grain base with the property. This information was not provided to the appraiser. Any grain base with the property would not alter the market value.

Hazards and Detriments:

The main hazards in the area of the subject property consist of normal climate problems such as frost, severe winters, and drought. Hail also can be a problem. These hazards are normal for this area of Montana.

Garbage Dump:

A garbage dump was not seen during the inspection. This is not a warranty.

Fuel Tanks:

No evidence of underground fuel tanks was seen during the property inspection. This is not a warranty.

Zoning and Mineral Rights:

There are no zoning ordinances in the area and the property is classified as agriculture land. However, the property is subject to State of Montana subdivision laws which restrict development of larger parcels into 160 acres or less. Also, general county and state sanitation regulations apply. No opinion of value for any mineral rights with the property is being given in this appraisal.

Fences:

The property is partially fenced. There is currently no fencing in place that would contain livestock.

Utilities:

There is electricity and telephone service at the farmstead. Waste disposal is by city sewer. Domestic water is provided by a well and city water. The dwelling is heated by natural gas.

Real Estate Taxes:

The subject property is State land and exempt from being taxed. If the State land property were taxed, it is estimated that the tax amount would be less than \$500. These taxes are typical for the area. Taxes in the county are stable with no foreseeable increases or decreases that are abnormal.

Environmental Audit:

The appraisers are not an expert in the field of environmental hazards or toxic substances and has not completed an environmental audit of the subject property. During the property inspection no visible environmental hazards were evident and no buried fuel tanks were observed on the property. The property is being appraised assuming there are no toxic or hazardous substances located on the subject property that would render the property more or less valuable. Should it be discovered that there are toxic or hazardous substances located on the subject property, the appraisers reserve the right to re-analyze the situation and adjust values if deemed necessary.

VALUATION

Highest and Best Use:

The determination of the market value includes consideration of the highest and best use for which the appraised property is clearly adapted.

Highest and Best Use is the legal and probable use that supports the highest present value, as defined, of vacant land or improved property, as of the date of the appraisal.

It is that use found to be:

- 1. Legally Permissible
- 2. Physically Possible
- 3. Financially Feasible
- 4. Maximally Productive

Consideration is given to trends of recent land sales, economic factors, and strength of the local market. An analysis of the highest and best use of the property forms a basis for the valuation of the property. Highest and best use serves as a guide in the selection of comparable sales to be used in the analysis of the subject property.

The definition applies specifically to the highest and best use of the land. It is to be recognized that in cases where a site has existing improvements, the highest and best use may very well be determined to be different from existing use. The existing use will continue, however, unless and until land value in its highest and best use exceeds the total value of the property in its existing use. These definitions imply a recognition of the contribution of existing specific uses to the community environment or to community development goals in addition to increasing the wealth of individual property owners.

The final determination of the highest and best use is a result of appraisers' judgement and analytical skills. The use determined from analysis represents an opinion, not a determination of fact. Consideration must be given to that range of uses which fit the appraised property. Consideration must be given to alternative uses, as well as existing uses.

The property has a current existing use of rural residential. Using the property as a homesite is the rural residential use.

Highest and Best Use As Vacant

The land value is based on a premise of the Highest and Best Use of the property as though vacant. The four test of Highest and Best Use, as stated above, have to be considered.

Legally Permissible:

This use is legally permissible in this area of Valley County, as the land is classified as rural.

Physically Possible:

The current use is physically possible as this has been the use of the property for many years.

Financially Feasible:

The current use is financially feasible. The subject property can create a net income as a rural residential property.

Maximally Productive:

The maximally productive use is the use that will yield the highest net present value for the property. When considering the maximally productive use of a property, consideration is given to other possible uses that may yield a higher value than the existing use.

The property generates the most income through rural residential use. Properties that have substantial rural residential amenities like the subject does are often purchased for rural residential use. Such properties are purchased with the expectation that the buyer can rent out the dwelling(s) and/or outbuildings to create income. While doing this, properties can also capitalize on the recreational amenities to provide hunting and add additional income. Recreational influence is not a factor due to the location of the property and wildlife in the area for the subject property. There are city subdivisions located near the subject property. However, the population in the town of Nashua has been substantially decreasing since 1970 except for a slight increase in the last census. The town is not experiencing significant growth or development. Also, given the size and location of the subject property, it is unlikely it will be considered for a city subdivision. There are no commercial properties located in the area of the subject nor does it appear that there will be in the foreseeable future. The maximally productive use of the State of Montana Sale #2040 Property is for rural residential.

Therefore, the highest and best use of the subject as vacant is for rural residential.

Highest and Best Use As Improved

The last step in the highest and best use analysis is to consider the existing improvements considering the highest and best use conclusion of the underlying land value as vacant.

The buildings currently on the land conform to the highest and best use. The land, with buildings, has no physical limitation for the type of rural residential buildings located on the land.

The highest and best use of the State of Montana Sale #2040 Real Estate as improved is for rural residential.

Conclusion

The conclusion is that the highest and best use of the State of Montana Sale #2040 Real Estate property is for rural residential both as **unimproved** and **improved**.

Market Value:

Current fair market value. (12 C.F.R. § 34.42 (h)) Market value means the most probable price which a property should bring in a competitive and open market under all conditions requisite to a fair sale, the buyer and seller each acting prudently and knowledgeably, and assuming the price is not affected by undue stimulus. Implicit in this definition is the consummation of a sale as of a specified date and the passing of title from seller to buyer under conditions whereby:

- (1) Buyer and seller are typically motivated;
- (2) Both parties are well informed or well advised, and acting in what they consider their own best interests;
- (3) A reasonable time is allowed for exposure in the open market;
- (4) Payment is made in terms of case in U.S. dollars or in terms of financial arrangements comparable thereto; and
- (5) The price represents the normal consideration for the property sold unaffected by special or creative financing or sales concessions granted by anyone associated with the sale.

Exposure Time:

The amount of time that a property such as this can be expected to stay on the market is no more than one year.

Marketing Time:

The amount of marketing time for a property such as this is estimated to be between three months and six months.

COVID-19 Pandemic:

As of the date of this report the COVID-19 Pandemic is on the decline. This has impacted the economy as a whole. However, in this part of the country where the subject is located, the markets have been affected positively. Having discussed this with numerous buyers as an appraiser, buyers are still motivated but increasing interest rates and uncertainty regarding the economy have made buyers more cautious. Scott Crosby is also a realtor and has discussed the impacts of COVID-19 with numerous buyers and other realtors about motivations and what they are seeing in the market currently. However, Buyers are still looking to leave places of higher populations and political unrest to be in remote areas. With more work being done remotely, people are realizing they do not need to be confined to cities. In conclusion, COVID-19 has not impacted the area market negatively but has had a positive impact.

Approach to Value:

There are three major approaches that must be considered in arriving at an estimate of value of real estate. These are: (1) The Cost Approach, (2) The Sale Comparison Approach and (3) The Income Approach. All methods utilized in this report are based on comparable sales.

The cost approach includes estimating the reproduction or replacement cost of all improvements new, subtracting from these costs any accrued depreciation, and adding the various land class values.

The sale comparison approach is the comparison of the appraised property with recently sold, similar properties. This comparison includes a specific consideration of each sale as it relates to the market at the time of the sale and a specific comparison of each sale as it relates to the appraised property.

The income approach or earning power of the property is based on an accurate measurement of the property's productivity under typical management, a conversion of the yields into gross and net income, and capitalization of this net income through capitalization rates derived from the market. This method normally indicates the lower limits of value of property, particularly in an area where non-income factors affect value.

It should be emphasized these approaches are actually three different methods of market analysis. No one of these factors should be used alone in estimating the value of the property if possible. But it needs to be emphasized that when performing an appraisal all three approaches to value may not necessarily apply to all types of real property due to the market available. The appraisers must decide whether or not a particular approach is applicable to the assignment.

All three approaches to value will be **considered** but may not be used in this appraisal.

Comparable Sales:

Following is a summary of the comparable sales that have taken place in the area and will be used to value the State of Montana Sale #2040 real estate. There was a total of 9 sales considered with 8 being considered the most comparable to the subject. The majority of the sales in this report had land classes, like the subject or similar.

SALE #1

SALE DATE: 7/21 GRANTOR: Confidential GRANTEE: Confidential DEED: Warranty SALE PRICE: \$50,000 COUNTY: Valley ACREAGE: 2.50 LOCATION: This property is located south of Nashua, MT. LEGAL DESCRIPTION: See Office File COMMENTS: Open market sale of a vacant property located south of Nashua. Property consists of mostly level, open grassland. The property is one parcel that is regular in shape. The property has power and water. Property access is by a county gravel road.

Site

2.50 Ac @ \$20,000/Ac

SALE DATE: 7/22 GRANTOR: Confidential GRANTEE: Confidential DEED: Warranty SALE PRICE: \$75,000 COUNTY: Valley ACREAGE: 2.46 LOCATION: This property is located south of Nashua, MT. LEGAL DESCRIPTION: See Office File COMMENTS: Open market sale of a vacant property located south of Nashua. Property consists of mostly level, open grassland. The property is one parcel that is regular in shape. The property has power and water. Property access is by dirt road.

Site

2.46 Ac @ \$30,488/Ac

SALE #3

SALE DATE: 2/23 GRANTOR: Confidential GRANTEE: Confidential DEED: Warranty SALE PRICE: \$80,000 COUNTY: Valley ACREAGE: 2.58 LOCATION: This property is located south of Nashua, MT. LEGAL DESCRIPTION: See Office File COMMENTS: Open market sale of a vacant property located south of Nashua. Property consists of mostly level, open grassland. The property is one parcel that is somewhat regular in shape. The property has power and water. Property access is by a paved highway that makes

up the western property boundary.

Site

2.58 Ac @ \$31,008/Ac

SALE DATE: 4/23 GRANTOR: Confidential GRANTEE: Confidential DEED: Warranty SALE PRICE: \$200,000 COUNTY: Roosevelt ACREAGE: 5.80 LOCATION: This property is located northeast of Wolf Point, MT. LEGAL DESCRIPTION: See Office File COMMENTS: Open market sale of a property located northeast of Wolf Point. Property consists of mostly level, open grassland. The property is one parcel that is regular in shape. Property access is by a paved highway that makes up the northern property boundary.

Site Improvements 5.80 Ac @ \$24,784/Ac \$56,250

SALE #5

SALE DATE: 4/20 GRANTOR: Confidential GRANTEE: Confidential DEED: Warranty SALE PRICE: \$25,000 COUNTY: Phillips ACREAGE: 1.24 LOCATION: This property is located at Sleeping Buffalo, MT. LEGAL DESCRIPTION: See Office File COMMENTS: Open market sale of a property located at Sleeping Buffalo. Property consists of mostly level, open grassland. The property is one parcel that is regular in shape. Property access is by a paved highway that makes up the southern property boundary.

Site

1.24 Ac @ \$20,161/Ac

SALE DATE: 10/20 GRANTOR: Confidential GRANTEE: Confidential DEED: Warranty SALE PRICE: \$185,000 COUNTY: Valley ACREAGE: 0.77 LOCATION: This property is located directly in Nashua, MT. LEGAL DESCRIPTION: See Office File COMMENTS: Open market sale of a property located in Nashua. Property consists of mostly level, open land. There is a home and detached garage on the property with some trees and shrubs around the homesite and scattered throughout. The property is regularly shaped. Property access is by a county gravel road that makes up the northern property boundary.

Site	0.77 Ac @ \$24,883/Ac
Improvements	\$165,840

SALE #7

the eastern property boundary.

SALE DATE: 1/22 GRANTOR: Confidential GRANTEE: Confidential DEED: Warranty SALE PRICE: \$185,000 COUNTY: Valley ACREAGE: 0.18 LOCATION: This property is located directly in Nashua, MT. LEGAL DESCRIPTION: See Office File COMMENTS: Open market sale of a property located in Nashua. Property consists of mostly level, land. The home and detached garage take up almost the entirety of the property. The property is one, rectangularly shaped parcel. Property access is by two separate gravel roads that make up the northern and western property boundary, as well as an alley that makes up

Site	0.18 Ac @ \$26,111/Ac
Improvements	\$180,300

SALE DATE: 8/23 GRANTOR: Confidential GRANTEE: Confidential DEED: Warranty SALE PRICE: \$220,000 COUNTY: Valley ACREAGE: 6.13 LOCATION: This property is located north of Glasgow, MT. LEGAL DESCRIPTION: See Office File COMMENTS: Open market sale of a property located north of Glasgow. The property consists of rolling to sloping grassland, with Cherry Creek running through the southern half of the property. There are trees and shrubs around the creek. The property is one, rectangularly shaped parcel. Property access is by a gravel road that intersects the northern portion of the property.

Site Improvements 6.13 Ac @ \$18,012/Ac \$109,584

SALES CHART

SALE NUMBER	1		2		3		4	4		
GRANTOR	Confid	ential	Confidential		Confidential		Confidential		Confidential	
GRANTEE	Confid	ential	Confid	Confidential		Confidential		ential	Confidential	
DATE OF SALE	7/2	21	7/2	22	2/2	3	4/2	3	4/2	0
SALE PRICE	\$50,	000	\$75 <i>,</i>	000	\$80,0	00	\$200,0	000	\$25,0	000
ACRES	2.5	50	2.4	16	2.5	8	5.8	0	1.2	4
PRICE/AC	\$20,	000	\$30,4	488	\$31,0	08	\$34,4	83	\$20,1	.61
UNIMPROVED	\$20,	000	\$30,4	488	\$31,0	08	\$24,7	84	\$20,161	
IMPROVEMENTS	\$	0	\$(0	\$0)	\$56,2	250	\$0	
LAND USE	Acres	\$/Acre	Acres	\$/Acre	Acres	\$/Acre	Acres	\$/Acre	Acres	\$/Acre
RANGELAND	-	\$ -	-	\$ -	-	\$ -	-	\$ -	-	\$ -
DRY CROPLAND	-	\$-	-	\$-		ć		4		\$ -
		Ŷ	-	- ب	-	\$ -	-	\$ -	-	- ب
IRRIGATED CROP	-	\$ -	-	\$ - \$ -	-	\$ - \$ -	-	Ş - Ş -	-	\$ -
IRRIGATED CROP HAYLAND	-									
		\$-	-	\$-	-	\$ -	-	\$-	-	\$ -
HAYLAND	-	\$ - \$ -	-	\$ - \$ -	-	\$ - \$ -	-	\$ - \$ -	-	\$ - \$ -
HAYLAND TAME PASTURE	-	\$ - \$ - \$ -		\$ - \$ - \$ -	-	\$ - \$ - \$ -		\$ - \$ - \$ -	-	\$ - \$ - \$ -
HAYLAND TAME PASTURE RIVER BOTTOM	- - -	\$ - \$ - \$ - \$ -		\$ - \$ - \$ - \$ -	-	\$ - \$ - \$ - \$ -	-	\$ - \$ - \$ - \$ -	-	\$ - \$ - \$ - \$ -

SALE NUMBER	6		7		8			
GRANTOR	Confid	ential	Confid	ential	Confide	ential		
GRANTEE	Confid	ential	Confid	ential	Confide	ential		
DATE OF SALE	10/	20	1/2	22	8/2	3		
SALE PRICE	\$185	,000	\$185	,000	\$220,	000		
ACRES	0.7	77	0.1	8	6.1	3		
PRICE/AC	\$240,	260	\$1,027	7,778	\$35,889			
UNIMPROVED	\$24,8	383	\$26,2	111	\$18,012			
IMPROVEMENTS	\$165	,840	\$180	,300	\$109,584			
LAND USE	Acres	\$/Acre	Acres	\$/Acre	Acres	\$/Acre		
RANGELAND	-	\$-	-	\$-	-	\$ -		
DRY CROPLAND	-	\$-	-	\$-	-	\$-		
IRRIGATED CROP	-	\$ -	-	\$-	-	\$ -		
HAYLAND	-	\$ -	-	\$ -	-	\$-		
TAME PASTURE	-	\$ -	-	\$ -	-	\$ -		
RIVER BOTTOM	-	\$ -	-	\$ -	-	\$ -		
OTHER	-	\$ -	-	\$ -	-	\$-		
FARMSTEAD	0.77	\$ 24,883	0.18	\$ 26,111	6.13	\$18,012		
TOTAL ACREAGE	0.77		0.18		6.13			

Improvement Description and Valuation:

There are two generally accepted methods of establishing the contributory value of building improvements. The first uses a **reproduction** cost which is the dollar amount required to exactly duplicated an improvement at today's prices. Second, **replacement** cost is a dollar amount needed to replace the present structure with a building of <u>equal utility</u>. Since actual duplication is often prohibitory, if not impossible to estimate for agricultural buildings, the replacement cost new (RCN) is generally the preferred standard of measure for rural appraisals. To arrive at the improvement value on the subject we have reviewed the Marshall Valuation Service Guide as the basis for replacement costs.

Depreciation consists of physical, functional, and external components.

Depreciation is defined as "A loss in property value from any cause; the difference between the cost of an improvement on the effective date of the appraisal and the market value of the improvement on the same date." External obsolescence is "A type of depreciation; a diminution in value caused by negative external influences and generally incurable on the part of the owner, landlord, or tenant. The external influence may be either temporary or permanent." Function obsolescence is "The impairment of function capacity of improvements according to market tastes and standards." Finally, physical deterioration is "The wear and tear that begins when a building is completed and placed into service." (Appraisal Institute, The Dictionary of Real Estate Appraisal, Sixth Edition)

Following is a brief description, the RCN, depreciation (physical, functional, external), and **contributory value** of the improvements located on the property.

The physical deterioration (formerly called depreciation) will be based on effective age and remaining age. The Marshall Valuation Service Guide depreciation schedules were used as a guideline for physical depreciation as well the analysis of numerous sales as to contributory value of various types of buildings to the land.

Improvement Description:

Dwelling: Main floor 812 sq. ft., 2nd floor 180 square feet. Frame construction, concrete foundation, asphalt shingle covered roof. The home is in poor condition, it would need considerable work to be considered inhabitable. There are also noticeable shifts in the floor of the home bringing into question the stability/dependability of the foundation.

Misc. Outbuildings: There are some older outbuildings that are considered unusable. They are being given a negative value as this is considered the cost to tear down and remove those buildings.

Improvement Valuation

The following chart provides the contributory value of the improvements.

IMPROVEMENT VALUE												
	YEAR		SIZE	SIZE	SIZE	DEPREC	IATION		PERCENT	DOLLAR	CONTRI.	VALUE
BUILDING	BUILT	CONST.	MAIN SF	2ND SF	BASE SF	UTILITY	COND.	RCN	DEPREC.*	DEPREC.	VALUE	PER FT
DWELLING		FRAME	812	180	-	POOR	POOR	\$ 148,800	70%	\$ 104,160	\$ 44,640	45.00
REMOVAL OF OLD BUILDINGS		-	-	-	-	-	-	\$ -		<u>\$</u> -	\$ (15,000)	
TOTAL								\$ 148,800		\$ 104,160	\$ 29,640	
ROUNDED TO											\$ 30,000	

*Depreciation includes physical, functional & external depreciation

Cost Approach:

In our opinion the best measurement of market data value of the property, in comparison to the sales, is to value the various land classes of the subject based on the land class values as reflected by the comparable sales.

This relieves the appraiser from having to make a series of adjustments for comparability factors which the market is not specific enough to isolate in most instances. Many times, these adjustments must be made as a matter of judgement rather than being based on documented market evidence.

In order to value the subject property, we have investigated the area market to ascertain market activity and values. In consideration of the subject's location and features we have concluded that the value should be estimated by sales which are reflective of similar highest and best use.

Valuation under this premise is based on the principle of substitution in that the sales reflect the facts associated with alternative choices that existed in the market and which would hypothetically compete with the subject if exposed to the market, thus directing value. It is a valuation approach based on historical data of actual sales.

Our primary reasons for selecting the chosen comparable sales are:

- 1. All are considered comparable in location and market demands.
- 2. All are or could be reasonably expected to be utilized for purposes comparable to the subject.
- 3. All lie within the market area of the subject.
- 4. All have adequate access, marketable title and were not affected by any unusual sale conditions.

An adjustment for time of sale will be made for the comparable sales. The market has shown an increase since 2020 that can be documented. An 8% increase compounded annually will be applied to the sales starting from the effective date of this appraisal.

The following shows the adjusted range in value for each land class associated with the subject.

Land (Site)

Site

\$18,960/Ac to \$34,884/Ac

The subject property consists of 2.82 acres of land. The land is slightly sloping and open grassland with some trees throughout the eastern side of the property. If the lowest sale is taken out, which appears to be an outlier, the range in value is \$24,714 to \$34,884 per acre with an average of \$30,191 per acre and a median of \$31,048 per acre. The subject is very comparable to the sales and is well supported at \$30,000 per acre.

Based on these facts we have valued the State of Montana Sale #2040 Property land and improvements as follows by the Cost Approach:

State of Montana Sale #2040 Property Value

CLASS	ACRES	PER AC	VALUE
Site	2.82	\$30,000	\$ 84,600
Total Deeded Land	2.82	\$30,000	\$ 84,600
Buildings		\$10,638	\$ 30,000
Total Deeded Land and Buildings	2.82	\$40,638	\$ 114,600
Rounded To			\$ 115,000

Sales Comparison Approach:

The Sales Chart on page 26 shows the unadjusted value of each of the sales on an overall value per acre and by component land class. A direct comparison on an overall value per acre of the sales with the subject will be made.

The range in value per overall acre for the comparable sales used to value the State of Montana Sale #2040 property is \$20,000 to \$1,027,778. These sales represent a combination of land class percentages which are subject to many variables. Thus, applicable adjustments to the total sale are difficult to document by data. Adjustments will be based on qualitative analysis along with paired sales (quantitative) analysis.

The following shows the sales adjustment chart used to arrive at the Sales Comparison Approach value for the State of Montana Sale #2040 property.

Item	Subject	Sa	le 1	Sale	2	Sal	e 3	Sale	e 4	Sal	e 5
Date of Sale	Current	7/	/21	7/2	22	2/	23	4/2	23	4/:	20
Size	2.82		2.50		2.46		2.58		5.80		1.24
SALE PRICE/AC	n/a		\$ 20,000		\$ 30,488		\$ 31,008		\$ 34,483		\$ 20,161
Elements of	Description	Descript	Adjust	Descript	Adjust	Descript.	Adjust.	Descript	Adjuct	Descript	Adjust
Comparison	Description	Descript.	Adjust.	Descript.	Adjust.	Descript.	Aujust.	Descript.	Adjust.	Descript.	Adjust.
Rights Conveyed	Fee	Fee	\$-	Fee	\$-	Fee	\$-	Fee	\$ -	Fee	\$ -
Financing	Cash	Cash	\$-	Cash	\$-	Cash	\$-	Cash	\$-	Cash	\$-
Conditions of Sale	Normal	Normal	<u>\$</u> -	Normal	\$ -	Normal	\$ -	Normal	\$-	Normal	\$ -
Subtotal	-		\$ 20,000		\$ 30,488		\$31,008		\$ 34,483		\$ 20,161
Land Mix	Mixed	Mixed	\$-	Mixed	\$ -	Mixed	\$ -	Mixed	\$-	Mixed	\$-
Improvements	0	0	\$ 7,638	0	\$ 7,638	0	\$ 7,638	1	\$ (2,060)	0	\$ 7,638
Subtotal	-		\$ 27,638		\$ 38,126		\$ 38,646		\$ 32,423		\$ 27,800
Market Conditions	Current		\$ 6,515		\$ 5,497		\$ 3,630		\$ 2,594		\$ 10,021
Subtotal	-		\$ 34,153		\$ 43,623		\$42,277		\$ 35,017		\$ 37,821
Access	Paved	Gravel	\$-	Dirt	\$-	Paved	\$ -	Paved	\$-	Paved	\$-
Size	2.82	2.50	\$-	2.46	\$-	2.58	\$-	5.80	\$-	1.24	\$-
Quality	А	А	\$-	А	\$-	А	\$-	А	\$-	А	\$ -
Net Adjustments			<u>\$ -</u>		<u>\$</u> -		\$ -		<u>\$</u> -		<u>\$ -</u>
Indicated \$/Acre			\$ 34,153		\$ 43,623		\$42,277		\$ 35,017		\$ 37,821

SALES ADJUSTMENT CHART

Item	Subject	Sa	ale 6	Sa	le 7	Sale 8		
Date of Sale	Current	1(0/20	1,	/22	8/23		
Size	2.82		0.77		0.18	6.13		
SALE PRICE/AC	n/a	\$ 240,260			\$ 1,027,778	\$ 35,889		
Elements of	Description	Descript.	Adjust.	Descript.	Adjust.	Descript.	Adjust.	
Comparison	Description	Descript.	Aujust.	Descript.	Aujust.			
Rights Conveyed	Fee	Fee	\$-	Fee	\$-	Fee	\$-	
Financing	Cash	Cash	\$ -	Cash	\$-	Cash	\$ -	
Conditions of Sale	Normal	Normal	\$-	Normal	\$-	Normal	\$ -	
Subtotal	-		\$ 240,260		\$ 1,027,778		\$ 35,889	
Land Mix	Mixed	Mixed	\$-	Mixed	\$-	Mixed	\$ -	
Improvements	0	2	\$ (207,738)	2	\$ (994,028)	2	\$(10,238)	
Subtotal	-		\$ 32,521		\$ 33,749		\$ 25,651	
Market Conditions	Current		\$ 10,053		\$ 6,381		\$ 1,350	
Subtotal	-		\$ 42,575		\$ 40,130		\$ 27,001	
Access	Paved	Gravel	-	Gravel	-	Gravel	-	
Size	2.82	0.77	-	0.18	-	6.13	-	
Quality	А	А	-	А	-	F	12,000	
Net Adjustments			<u>\$</u> -		<u>\$</u> -		\$ 12,000	
Indicated \$/Acre			\$ 42,575		\$ 40,130		\$ 39,001	

Rights Conveyed: No adjustments were made.

Financing: No adjustments were made.

Conditions of Sale: No adjustments were made.

Land Mix Adjustment: Adjustments were made, and the adjustment spreadsheet can be found in the addenda.

Improvement Adjustment: The building and improvement adjustments are based on the value of the buildings per acre of the sales in comparison to the subject. These comparisons can be found in the Addenda under Land Mix Adjustment.

Market Adjustment: A time adjustment was made and explained previously in this report. Support for the time adjustment can be found in the addenda.

Access Adjustment: No adjustments were made.

Size Adjustment: No adjustments were made.

Quality Adjustment: Adjustments were made. The subject property is considered average for the area. Through paired sales analysis it was determined there is a \$12,000 per acre adjustment needed for fair quality land. This adjustment was made to sale 8.

Summary of Adjustments: The range in adjusted value of the comparable sales is \$34,153 to \$43,623 per acre. The average of the adjusted comparable sales is \$39,324 and the median is \$39,566 per acre. Given the location of the subject property, it will be valued towards the middle of the value range. Based on the adjusted comparable sales and comparing each adjusted sale

with the subject we have valued the State of Montana Sale #2040 property deeded land and improvements at \$111,390 (2.82 Ac x \$39,500/Ac). Rounded to \$112,000.00.

Income Approach:

The income approach is not suitable in determining the value of properties such as the State of Montana Sale #2040 property in its current use as it creates little income in relation to the property's value. The value in the property is in its location. A buyer of the property would most likely be purchasing the property to use for something other than its income earning potential. For this reason, the income approach will not be used in the determination of value.

Reconciliation:

The final step in the appraisal process is termed Reconciliation; it is defined in the "Dictionary of Real Estate Appraisal", P.91, The Appraisal Institute as:

"The last phase in the development of a value opinion in which two or more value indications derived from market data are resolved into a final value opinion, which may be either a range of value, in relation to a benchmark, or a single point estimate."

The objective of this appraisal was to estimate the fee simple market value of the subject properties assuming cash or equivalent financing terms. The Cost, Sales Comparison and the Income Approaches were considered.

Following are the rounded values arrived at by each approach:

Cost Approach	\$ 115,000.00
Sales Comparison Approach	\$ 112,000.00
Income Approach	N/A

The difference between the highest and lowest value is less than 2.61%. The cost approach will be given the greatest weight and is supported by the sales comparison approach. The varying percentages of comparable land classes often require adjustments that are difficult to substantiate with the limited data available using the sales comparison approach.

The appraisers have been asked to provide the value of the property as a whole, the value of the vacant land, and the value of the improvements. Based on the comparable sales data, we have arrived at an As Is Fee Simple Market Value, as of April 23, 2024 for the State of Montana Sale #2040 property real estate of:

Land & Improvements	\$ 115,000.00
Vacant Land	\$ 85,000.00
Improvements	\$ 30,000.00

The readers of this report need to be aware that the use of any Hypothetical Conditions might have affected the assignment results.

APPRAISAL CERTIFICATE

The undersigned hereby certify that to the best of their knowledge and belief the statements contained in this appraisal report are correct.

- : The statements of fact contained in this report are true and correct.
- : The reported analysis, opinions, and conclusions are limited only by the reported assumptions and limiting conditions, and are our personal, impartial, and unbiased professional analyses, opinions, and conclusions.
- : We have no present or prospective interest in the property that is the subject of this report, and no personal interest with respect to the parties involved.
- : We have no bias with respect to the property that is the subject of this report or to the parties involved with this assignment.
- : Our engagement in this assignment was not contingent upon developing or reporting predetermined results.
- : Our compensation for completing this assignment is not contingent upon the development or reporting of a predetermined value or direction in value that favors the cause of the client, the amount of the values opinion, the attainment of a stipulated result, or the occurrence of a subsequent event directly related to the intended use of this appraisal.
- : Our analyses, opinions, and conclusions were developed, and this report has been prepared, in conformity with the Uniform Standards of Professional Appraisal Practice.
- : J. Scott Crosby has made a personal inspection of the property that is the subject of this report.
- : No one provided significant real property appraisal assistance to the persons signing this certification.
- : Unless otherwise disclosed in this report, we have performed no services, as an appraiser or in any other capacity, regarding the property that is the subject of this report within the three-year (36-months) period immediately preceding the agreement to perform this assignment.
- : The readers of this report need to be aware that the use of any Hypothetical Conditions might have affected the assignment results.

This report is subject to confidential peer review for Standards and Ethics compliance. The appraisal is a complete appraisal communicated by an appraisal report. Scott Crosby, Certified General Appraiser, analyzed sales comparisons, wrote the appraisal, gathered information, and created maps. The final opinion of value was determined by Scott Crosby.

Valerie Crosby, Certified General Appraiser, assisted in analyzing sales comparisons, writing the appraisal, gathering information, and creating maps under the direction and/or guidance of Scott Crosby. The final opinion of value was determined by Scott Crosby and Valerie Crosby. Scott Crosby reviewed the appraisal and discussed the report with Valerie Crosby.

After weighing all of the factors herein reported to the best of our knowledge and belief, it is the Appraisers' opinion that the As Is Fee Simple Market Value, based on cash, of the State of Montana Sale #2040 real estate as of April 23, 2024 is as follows:

State of Montana Sale #2040 Property Real Estate State of Montana Property Real Estate Improvements \$ 115,000.00 \$ 85,000.00 \$ 30,000.00

Respectfully Submitted,

Scoto Crosly

J. Scott Crosby Certified General Real Estate Appraiser Montana Cert. #8183, Wyoming Cert. #1512, Idaho Cert. #4314, North Dakota Cert. #21769 South Dakota Cert. #1659CG-R

Valence Crosby

Valerie K. Crosby Certified General Real Estate Appraiser Wyoming Cert. #1995 Montana Cert. #13693

QUALIFICATIONS

J. SCOTT CROSBY

EDUCATION:

UNIVERSITY OF UTAH, Salt Lake City, UT. Graduated with an MBA Degree.

BRIGHAM YOUNG UNIVERSITY-IDAHO, Rexburg, Idaho. Graduated with a B.A. Degree in Agricultural Business, Minored in Economics.

DESIGNATIONS:

MONTANA CERTIFIED GENERAL REAL ESTATE APPRAISER, Certificate #8183.

WYOMING CERTIFIED GENERAL REAL ESTATE APPRAISER, Certificate #1512.

IDAHO CERTIFIED GENERAL REAL ESTATE APPRAISER, Certificate #4314.

NORTH DAKOTA CERTIFIED GENERAL REAL ESTATE APPRAISER, Certificate #21769.

SOUTH DAKOTA CERTIFIED GENERAL REAL ESTATE APPRAISER, Certificate #1659CG-R.

WYOMING LICENSED REAL ESTATE SALESPERSON, License #15001.

MONTANA LICENSED REAL ESTATE SALESPERSON, License #72020.

PROFESSIONAL SOCIETIES

American Society of Farm Managers and Rural Appraisers, Montana Chapter: Associate Member

American Society of Farm Managers and Rural Appraisers, Wyoming Chapter: Associate Member

EXPERIENCE:

1994 to Present: Crosby Farms, Cowley, Wyoming

2007 to 2015: Custom Ag Solutions, Cowley, Wyoming

2015 to 2016: Luther Appraisal Services, Miles City, Montana

2013 to 2023: Wicks & Associates, LLC, Billings, Montana

2013 to Present: Crosby Analytics, Cowley Wyoming

I am currently self-employed and doing work in the areas of real estate appraisals, farm and ranch management, agricultural economic and financial consulting. I am also a partner in Wicks & Associates doing real estate appraisals. My focus is real estate appraisals with an agricultural/recreational influence.

Appraisal assignments include appraising the value of partial interests in property, properties with conservation easements, estates, lender appraisals, valuation and partition analysis for agricultural properties and machinery and equipment. I do work ranging from litigation to estate planning and have been in the courtroom on numerous occasions. I also have experience as a Special Master for the Court.

Farm work has included managing the production of sugar beets, malt barley, corn and alfalfa while assisting in beef production. Consulting work includes work for the United States Department of Agriculture in the area of risk management in 40 states. This work focused primarily on managing risk through hedging with production practices, insurance programs, and lending opportunities available to producers. I also created a web platform for an online feeder cattle price forecasting tool that CAS created.

SUMMARY OF KINDS OF WORK COMPLETED

I have completed over 1,100 real estate appraisals as of 2024 with a total of over 1,000,000+/- acres. **These appraisals included Uniform Standards of Professional Appraisal Practice (USPAP) and Uniform Appraisal Standards for Federal Land Acquisitions (Yellow Book) appraisals.** These appraisals include agricultural, commercial and subdivision analysis and conservation easements. There are some personal property (machinery, equipment, vehicles, and livestock) valuations included in the total number of appraisals completed.

LIST OF REAL APPRAISAL COURSES COMPLETED

Basic Appraisal Principles	The Valuation of Intangible and Non-Financial Assets
Basic Appraisal Procedures	Valuation of Conservation Easements and Partial Interests
National Uniform Standards and Professional Appraisal Practices	Uniform Standards of Professional Appraisal Practice
Commercial Appraisal Review	ASFMRA Ethics
Expert Witness for Commercial Appraisers	DNRC Water Rights Education
General Appraiser Market Analysis Highest and Best Use	Eminent Domain
General Appraiser Sales Comparison Approach	Report Writing
General Appraiser Site Valuation and Cost Approach	ASFMRA Machinery and Equipment Valuation
General Appraiser Income Approach	ASFMRA Livestock Valuation
General Appraiser Report Writing & Case Studies	Conservation Easements
Statistics, Modeling and Finance	Integrated Approaches to Value
National Certified General Appraiser Examination	Advanced Rural Case Studies
Income Approach Applications	Back to Earth: Current State of Section 1031 Exchanges
Uniform Appraisal Standards for Federal Land Acquisitions	Legal Perspective of Heirs Property Partition Action
Valuing Rural America: The Complexities of Data Analysis in a	Mapping Software and Data for Rural Land Appraisal
Low Volume, Non-Uniform World	

TYPICAL CLIENT APPRAISAL WORK HAS BEEN COMPLETED FOR:

- 1. Various private farm, ranch and commercial property owners located in Montana, Wyoming, and North Dakota including sole proprietors, partnerships, and corporations. Properties ranged in size from a few acres to 150,000+ acres.
- 2. Government Agencies including the Montana Department of Natural Resources and Conservation, Montana Department of Fish, Wildlife, and Parks, Montana Department of Justice, U.S. Marshals, United States Forest Service, Bureau of Land Management, National Parks, Bureau of Indian Affairs, and the Farm Service Agency in Montana, Wyoming, and North Dakota.
- 3. Various private institutions such as banks located in Montana and Wyoming, Farm Credit Services, private trust organizations, Westmoreland Coal Company, Spring Creek Coal Company, Western Rivers Conservancy, Rocky Mountain Elk Foundation, Ducks Unlimited, Pheasants Forever, the Conservation Fund, John Deere, and Land Trust Organizations.

TYPICAL CLIENT CONSERVATION EASEMENT APPRAISAL WORK HAS BEEN COMPLETED FOR:

Montana Land Reliance, Rocky Mountain Elk Foundation, Pheasants Forever, State of Montana DNRC, State of Montana FWP, Wyoming Stock Growers Association, Department of the Interior U.S. Fish and Wildlife, USDA NRCS, Western Rivers Conservancy.

QUALIFICATIONS

VALERIE CROSBY

EDUCATION:

UTAH STATE UNIVERSITY, Logan, UT. Graduated with a Bachelor of Science in Statistics, Minor in Sociology.

DESIGNATIONS:

MONTANA CERTIFIED GENERAL REAL ESTATE APPRAISER, License Number: REA-RAG-LIC-13693

WYOMING CERTIFIED GENERAL REAL ESTATE APPRAISER, Certificate #1995.

EXPERIENCE:

2012-2014: Northwest College, Powell, Wyoming

2018 to 2023: Wicks & Associates, LLC, Billings, Montana

2012 to Present: Crosby Analytics, Cowley, Wyoming

Taught mathematics and statistics at Northwest College.

Co-founded Crosby Analytics in 2012. Handle all day-to-day operations of the company since its conception including (but not limited to) completing all registrations/certifications required to compete for federal contracts, grants, etc., all accounting/bookwork, creation of the business' website, marketing and advertising.

Currently self-employed and doing work in the areas of real estate appraisals and financial consulting. Focus on real estate appraisals with an agricultural/recreational influence.

Appraisal assignments include appraising the value of properties for estates, lenders, attorneys, accountants, Farm Credit Services, and machinery and equipment.

SUMARY OF KINDS OF WORK COMPLETED

I have completed over 350 real estate appraisals as of 2024 with a total of over 500,000+/- acres. These appraisals included Uniform Standards of Professional Appraisal Practice (USPAP). These appraisals include agricultural, commercial and subdivision analysis and conservation easements. There are some personal property (machinery, equipment, vehicles, livestock) valuations included in the total number of appraisals completed.

LIST OF REAL ESTATE APPRAISAL COURSES COMPLETED

Basic Appraisal Principles Basic Appraisal Procedures National Uniform Standards and Professional Appraisal Practice General Appraiser Market Analysis Highest and Best Use General Appraiser Sales Comparison Approach General Appraiser Site Valuation and Cost Approach General Appraiser Income Approach General Appraiser Report Writing & Case Studies Statistics, Modeling and Finance Conservation Easements Introduction to Expert Witness Testimony for Appraisers Divorce and Estate Appraisals: Elements of Non-Lender Work Commercial Appraisal Review Expert Witness for Commercial Appraisers Valuation of Conservation Easements and Partial Interests

TYPICAL CLIENTS APPRAISAL WORK HAS BEEN COMPLETED FOR:

- 1. Various private farms, ranch and commercial property owners located in Montana and Wyoming including sole proprietors, partnerships and corporations. Properties ranged in size from a few acres to 50,000+ acres.
- 2. Government Agencies including the Montana Department of Natural Resources and Conservation, Montana Department of Fish and Wildlife, the U.S. Department of Agriculture, and the Farm Service Agency in Montana and Wyoming.
- 3. Various private institutions such as banks located in Montana and Wyoming, Farm Credit Services, private trust organizations, Montana Land Reliance, and Land Trust Organizations.

ADDENDA

FOR D	NRC USE ONLY	Approved	
Amount under this agreement:	\$4,500.00	No. 245100	
		Division DK	
Source of Funds		Legal <u>MP</u>	
Fund Name	Fund Number	FSO <u>JK</u>	
Cabin Site Sale Private Closing	Costs 02031	SPB NH	
Trust Administration Account	02938		
Quidada a Quin Number	Demonst	DNRC	
<u>Subclass</u> <u>Org Number</u> 555HA 6048-01	<u>Percent</u> 50%		
6049-59	50%		

TRUST LAND MANAGEMENT DIVISION APPRAISAL OF POTENTIAL HOME SITE SALE PROPERTY IN VALLEY COUNTY

THIS CONTRACT is entered into by and between the State of Montana, Department of Natural Resources and Conservation, (hereinafter referred to as "the State"), whose address and phone number are P.O. Box 201601, 1539 11th Avenue, Helena, MT 59620-1601, 406-444-4289 and, Scott Crosby of Crosby Analytics (Contractor), whose address and phone number are P.O. Box 742 Cowley, WY 82420, (307) 272-7421.

1. EFFECTIVE DATE, DURATION, AND RENEWAL

<u>1.1 Contract Term.</u> The contract's initial term is upon contract execution, through July 31, 2024, unless terminated earlier as provided in this contract. In no event is this contract binding on the State unless the State's authorized representative has executed it in Section 34. The appraisal report is to be completed and forwarded to DNRC, Brent Neace, Real Estate Specialist at P.O. Box 201601, 1539 11th Avenue, Helena, MT 59620-1601 by June 7, 2024.

<u>1.2 Contract Renewal.</u> N/A

2. <u>COST ADJUSTMENTS</u> – N/A <u>2.1 Cost Increase by Mutual Agreement.</u> – N/A

3. SERVICES AND/OR SUPPLIES

Contractor shall provide the State the following: the contractor shall be responsible for providing a credible appraisal, for the parcel in Valley County, as described in Attachment B, Montana DNRC Trust Land Management Division Supplemental Appraisal Instructions. The appraisal will be an Appraisal Report, conducted and prepared in compliance with the Uniform Standards of Professional

Rev. 20231001

Appraisal Practice that will describe adequately, the information analyzed, appraisal methods and techniques employed, and reasoning that supports the analyses, opinions, and conclusions. Attachment A and B are attached hereto and incorporated herein by reference. The appraisal must comply with the instructions in Attachment A, Scope of Work for Appraisal of Potential Property Sales through the Land Banking Program, and all provisions in the body of this contract including the following:

- 1) The appraisal report will be one document containing the property data and analysis, opinions, and conclusions of value for the properties. If deemed necessary by the contractor rather than including the specific market data in the appraisal report, a separate addendum may be submitted containing the specific market data as a stand-alone document, which must be reviewed and accepted along with the appraisal and can be returned to the appraiser for retention in his/her files. The appraiser must submit an electronic copy as well as a printed copy of the appraisal report.
- 2) Each sale parcel listed in Attachment A, Montana DNRC Trust Land Management Division Supplemental Appraisal Instructions must be assigned separate values.
- 3) The definition of market value is that as defined in 12 C.F.R 34.42(h).

4. WARRANTIES

<u>4.1 Warranty of Services.</u> Contractor warrants that the services provided conform to the contract requirements, including all descriptions, specifications and attachments made a part of this contract. The State's acceptance of services provided by Contractor shall not relieve Contractor from its obligations under this warranty. In addition to its other remedies under this contract, at law, or in equity, the State may, at Contractor's expense, require prompt correction of any services failing to meet Contractor's warranty herein. Services corrected by Contractor shall be subject to all the provisions of this contract in the manner and to the same extent as services originally furnished.

5. CONSIDERATION/PAYMENT

<u>5.1 Payment Schedule.</u> In consideration of the successful submission of the appraisal report to be provided, the State shall pay Contractor: <u>\$4,500.00</u>

The contractor shall, at no additional expense to the State, correct unsatisfactory work before payment is made.

In No case shall the State's total cumulative payment under this contract exceed Four Thousand Five Hundred Dollars and No/100 (\$4,500.00).

5.2 Withholding of Payment - N/A

<u>5.3 Payment Terms.</u> Unless otherwise noted in the solicitation document, the State has thirty (30) days to pay invoices, as allowed by 17-8-242, MCA. Contractor shall provide banking information at the time of contract execution in order to facilitate the State's electronic funds transfer payments.

5.4 Reference to Contract. The contract number MUST appear on all invoices, packing lists, packages, and correspondence pertaining to the contract. If the number is not provided, the State is not obligated to pay the invoice.

Rev. 20231001

<u>5.5 Fuel Surcharge</u> – N/A <u>PREVAILING WAGES REQUIREMENTS</u> – N/A

7. ACCESS AND RETENTION OF RECORDS

<u>7.1 Access to Records.</u> Contractor shall provide the State, Legislative Auditor, or their authorized agents access to any records necessary to determine contract compliance. The State may terminate this contract under section 21, without incurring liability, for the Contractor's refusal to allow access as required by this section. (18-1-118, MCA.)

7.2 Retention Period. Contractor shall create and retain all records documenting the Appraisal Report for a period of eight years after either the completion date of this contract or termination of the contract.

8. ASSIGNMENT, TRANSFER, AND SUBCONTRACTING

Contractor may not assign, transfer, or subcontract any portion of this contract without the State's prior written consent. (18-4-141, MCA.) Contractor is responsible to the State for the acts and omissions of all subcontractors or agents and of persons directly or indirectly employed by such subcontractors, and for the acts and omissions of persons employed directly by Contractor. No contractual relationships exist between any subcontractor and the State under this contract. Contractor is responsible to ensure that any assignee, transferee or subcontractor is subject to all of the terms and conditions of this Contract does not relieve the Contractor in any manner of its responsibilities under this Contract.

9. HOLD HARMLESS/INDEMNIFICATION

9.1 Claims under this provision also include any claim arising out of or in any way connected with Contractor's breach of this contract, including any claims asserting that any of the Contractor's employees are actually employees of the state or common law employees of the state or any of its agencies or political subdivisions, including but not limited to excise taxes or penalties imposed on the State under Internal Revenue Code §§ 4980H, 6055 or 6056 and any subsequent amendments or additions to these Sections. Contractor shall be responsible for implementation of all aspects of the Affordable Care Act as this Act may apply to Contractor and shall be responsible for any violations including any sanction, penalty, fee or tax and shall indemnify the State and hold harmless and defend the State for any omission or failure of Contractor to meet its obligations under Sections 13 and 14.

9.2 Contractor agrees to protect, defend, and save State, its elected and appointed officials, agents, and employees, while acting within the scope of their duties as such, harmless from and against all claims, demands, causes of action of any kind or character, including the cost of defense thereof, arising in favor of Contractor's employees or third parties on account of bodily or personal injuries, death, or damage to property arising out of services performed or omissions of services or in any way resulting from the acts or omissions of Contractor and/or its agents, employees, representatives, assigns, subcontractors, except the sole negligence of State, under this Contract.

Rev. 20231001

10. CONTRACTOR REGISTRATION (for construction) - N/A

11. CONTRACTOR WITHHOLDING (for construction) – N/A

12. REQUIRED INSURANCE

<u>12.1 General Requirements.</u> Contractor shall maintain for the duration of this contract, at its cost and expense, insurance against claims for injuries to persons or damages to property, including contractual liability, which may arise from or in connection with the performance of the work by Contractor, agents, employees, representatives, assigns, or subcontractors. This insurance shall cover such claims as may be caused by any negligent act or omission.

12.2 Primary Insurance. Contractor's insurance coverage shall be primary insurance with respect to the State, its officers, officials, employees, and volunteers and shall apply separately to each project or location. Any insurance or self-insurance maintained by the State, its officers, officials, employees, or volunteers shall be in excess of Contractor's insurance and shall not contribute with it.

12.3 Specific Requirements for Commercial General Liability. - N/A

<u>12.4 Specific Requirements for Automobile Liability.</u> Contractor shall purchase and maintain coverage with split limits of \$500,000 per person (personal injury), \$1,000,000 per accident occurrence (personal injury), and \$100,000 per accident occurrence (property damage), OR combined single limits of \$1,000,000 per occurrence to cover such claims as may be caused by any act, omission, or negligence of Contractor or its officers, agents, representatives, assigns, or subcontractors.

The State, its officers, officials, employees, and volunteers are to be covered and listed as additional insureds for automobiles leased, hired, or borrowed by Contractor.

12.5 Specific Requirements for Professional Liability. Contractor shall purchase and maintain occurrence coverage with combined single limits for each wrongful act of **\$500,000** per occurrence and **\$500,000** aggregate per year to cover such claims as may be caused by any act, omission, negligence of Contractor or its officers, agents, representatives, assigns, or subcontractors. Note: If "occurrence" coverage is unavailable or cost prohibitive, Contractor may provide "claims made" coverage provided the following conditions are met: (1) the commencement date of this contract must not fall outside the effective date of insurance coverage and it will be the retroactive date for insurance coverage in future years; and (2) the claims made policy must have a three-year tail for claims that are made (filed) after the cancellation or expiration date of the policy.

<u>12.6 Deductibles and Self-Insured Retentions.</u> Any deductible or self-insured retention must be declared to and approved by the State. At the request of the State either: (1) the insurer shall reduce or eliminate such deductibles or self-insured retentions as pertain to the State, its officers, officials, employees, or volunteers; or (2) at the expense of Contractor, Contractor shall procure a bond guaranteeing payment of losses and related investigations, claims administration, and defense expenses.

Rev. 20231001

<u>12.7 Certificate of Insurance/Endorsements.</u> A certificate of insurance from an insurer with a Best's rating of no less than A- indicating compliance with the required coverage's, has been received by the State, PO Box 201601, Helena, MT 59620-1601.

Contractor must notify the State immediately of any material change in insurance coverage, including but not limited to changes in limits, coverage's, and status of policy. The Contractor must provide the State with copies of insurance policies upon request.

13. COMPLIANCE WITH WORKERS' COMPENSATION ACT

Contractor shall comply with the provisions of the Montana Workers' Compensation Act while performing work for the State of Montana in accordance with 39-71-401, 39-71-405, and 39-71-417, MCA. Proof of compliance must be in the form of workers' compensation insurance, an independent contractor's exemption, or documentation of corporate officer status. Neither Contractor nor its employees are State employees. This insurance/exemption must be valid for the entire contract term and any renewal. Upon expiration, a renewal document must be sent to the State, PO Box 201601, Helena, MT 59620-1601.

14. COMPLIANCE WITH LAWS

<u>14.1 Federal, State, or Local laws, Rules, and Regulations.</u> Contractor shall, in performance of work under this contract, fully comply with all applicable federal, state, or local laws, rules, and regulations, including but not limited to, the Montana Human Rights Act, the Civil Rights Act of 1964, the Age Discrimination Act of 1975, the Americans with Disabilities Act of 1990, and Section 504 of the Rehabilitation Act of 1973. The State may audit or request from Contractor at any time a statement that it is fully compliant with all requirements of this Section.

<u>14.2 Contractor as Employer under the Patient Protection and Affordable Care Act and</u> <u>this Contract</u>. The Contractor is the employer for the purpose of providing healthcare benefits and paying any applicable penalties, fees and taxes under the Patient Protection and Affordable Care Act [P.I. 111-148, 124 Stat. 119]. Contractor represents and warrants that all individuals who perform services for an agency of the State for Contractor under this Contract are without exception Contractor's common law employees at all times and that Contractor acknowledges that Contractor has the responsibility and retains the obligation to direct and control its employees providing services under this Contract for the term of this Contract. Contractor is responsible for providing healthcare benefits for its employees under the Patient Protection and Affordable Care Act.

<u>14.2.1 State Benefits Plans</u>. Contractor acknowledges and agrees that it, its agents or employees are not employees of the State and that its agents or employees have no nexus with the State to participate in any of the State's benefits plans or programs that the State offers its employees and maintains for its employees.

14.2.2 Contractor Provided Health Care Coverage. Contractor shall, if required by the Patient Protection and Affordable Care Act, offer to all its agents or employees who perform services for the State under this contract for 30 or more hours a week and for employee's or agent's dependents under age 26 health care coverage under its health care plans. Such coverage must provide minimum essential coverage and minimum value, and be affordable for purposes of the employer responsibility provisions under Section 4980H of the Code and otherwise satisfy the requirements of Code 4980H if provided by the State. It shall be contractor's sole responsibility to determine applicability and compliance requirements that may apply to Contractor under the Patient Protection and Affordable Care Act.

Rev. 20231001

<u>14.2.3 Contractor Reporting Requirements</u>. Contractor acknowledges that if it is subject to any reporting requirements under Code §§ 6055 and 6066 that Contractor will fully comply with any required reporting with respect to individuals who perform services for the State.

14.3 Any partial or whole assignment, transfer or subletting or subcontracting by Contractor subjects subcontractors to the same provisions of this Section and it is the responsibility of the Contractor to ensure any agreement to assign, transfer, sublet or subcontract binds any successor to this Contract in whole or in part or binds any subcontractor to all the terms and conditions of this Contract as if a party to the Contract from inception.

<u>14.4</u> In accordance with 49-3-207, MCA, Contractor agrees that the hiring of persons to perform this contract will be made on the basis of merit and qualifications and there will be no discrimination based upon race, color, religion, creed, political ideas, sex, age, marital status, physical or mental disability, or national origin of the persons performing this contract.

15. DISABILITY ACCOMMODATIONS

The State does not discriminate on the basis of disability in admission to, access to, or operations of its programs, services, or activities. Individuals who need aids, alternative document formats, or services for effective communications or other disability related accommodations in the programs and services offered are invited to make their needs and preferences known to this office. Interested parties should provide as much advance notice as possible.

16. REGISTRATION WITH THE SECRETARY OF STATE

Any business intending to transact business in Montana must register with the Secretary of State. Businesses that are incorporated in another state or country, but which are conducting activity in Montana, must determine whether they are transacting business in Montana in accordance with 35-1-1026 and 35-8-1001, MCA. Such businesses may want to obtain the guidance of their attorney or accountant to determine whether their activity is considered transacting business.

If businesses determine that they are transacting business in Montana, they must register with the Secretary of State and obtain a certificate of authority to demonstrate that they are in good standing in Montana. To obtain registration materials, call the Office of the Secretary of State at (406) 444-3665, or visit their website at http://sos.mt.gov.

17. INTELLECTUAL PROPERTY/OWNERSHIP

17.1 Mutual Use. Contractor shall make available to the State, on a royalty-free, nonexclusive basis, all patent and other legal rights in or to inventions first conceived and reduced to practice, or created in whole or in part under this contract, if such availability is necessary for the State to receive the benefits of this contract. Unless otherwise specified in a statement of work, both parties shall have a royalty-free, nonexclusive, and irrevocable right to reproduce, publish, or otherwise use copyrightable property created under this contract. This mutual right includes (i) all deliverables and other materials, products, modifications that Contractor has developed or prepared for the State under this contract; (ii) any program code, or site- related program code that Contractor has created, developed, or prepared under or primarily in support of the performance of its specific obligations under this contract; and (iii) manuals, training materials, and documentation. All information described in (i), (ii), and (iii) is collectively called the "Work Product".

<u>17.2 Title and Ownership Rights.</u> The State retains title to and all ownership rights in all data and content, including but not limited to multimedia or images (graphics, audio, and video), text, and the like provided by the State (the "Content"), but grants Contractor the right to access and use Content for the purpose of complying with its obligations under this contract and any applicable statement of work.

<u>17.3 Ownership of Work Product.</u> Contractor shall execute any documents or take any other actions as may reasonably be necessary, or as the State may reasonably request, to perfect the State's ownership of any Work Product.

<u>17.4 Copy of Work Product.</u> Contractor shall, at no cost to the State, deliver to the State, upon the State's request during the term of this contract or at its expiration or termination, a current copy of all Work Product in the form and on the media in use as of the date of the State's request, or such expiration or termination.

17.5 Ownership of Contractor Pre-Existing Materials. Contractor retains ownership of all literary or other works of authorship (such as software programs and code, documentation, reports, and similar works), information, data, intellectual property, techniques, subroutines, algorithms, methods or related rights and derivatives that Contractor owns at the time this contract is executed or otherwise developed or acquired independent of this contract and employed by Contractor in connection with the services provided to the State (the "Contractor Pre-existing Materials"). Contractor Pre-existing Materials are not Work Product. Contractor shall provide full disclosure of any Contractor Pre-Existing Materials to the State before its use and to prove its ownership. If, however, Contractor fails to disclose to the State such Contractor Pre-Existing Materials, Contractor shall grant the State a nonexclusive, worldwide, paid-up license to use any Contractor Pre-Existing Materials are necessary for the State to receive the intended benefit under this contract. Such license shall remain in effect for so long.

18. PATENT AND COPYRIGHT PROTECTION - N/A

19. CONTRACT PERFORMANCE ASSURANCE – N/A

20. CONTRACT TERMINATION

20.1 Termination for Cause with Notice to Cure Requirement. The State may terminate this contract in whole or in part for Contractor's failure to materially perform any of the services, duties, terms, or conditions contained in this contract after giving Contractor written notice of the stated failure. The written notice must demand performance of the stated failure within a specified period of time of not less than 14 days. If the demanded performance is not completed within the specified period, the termination is effective at the end of the specified period.

20.2 Termination for Cause with Notice to Cure Requirement. Contractor may terminate this contract for the State's failure to perform any of its duties under this contract after giving the State written notice of the failure. The written notice must demand performance of the stated failure within a specified period of time of not less than 14 days. If the demanded performance is not completed within the specified period, the termination is effective at the end of the specified period.

Rev. 20231001

20.3 Reduction of Funding. The State must by law terminate this contract if funds are not appropriated or otherwise made available to support the State's continuation of performance of this contract in a subsequent fiscal period. (18-4-313(4), MCA.) If state or federal government funds are not appropriated or otherwise made available through the state budgeting process to support continued performance of this contract (whether at an initial contract payment level or any contract increases to that initial level) in subsequent fiscal periods, the State shall terminate this contract as required by law. The State shall provide Contractor the date the State's termination shall take effect. The State shall not be liable to Contractor for any payment that would have been payable had the contract not been terminated under this provision. As stated above, the State shall be liable to Contractor up to the date the State's termination takes effect. This is Contractor's sole remedy. The State shall not be liable to general, special, or consequential damages such as lost profits or revenues.

21. EVENT OF BREACH – REMEDIES

<u>21.1 Event of Breach by Contractor.</u> Any one or more of the following Contractor acts or omissions constitute an event of material breach under this contract:

- · Products or services furnished fail to conform to any requirement;
- Failure to submit any report required by this Contract;
- Failure to perform any of the other terms and conditions of this Contract, including but not limited to beginning work under this Contract without prior State approval or breaching Section 26.1, obligations; or
- Voluntary or involuntary bankruptcy or receivership.

<u>21.2 Event of Breach by State.</u> The State's failure to perform any material terms or conditions of this contract constitutes an event of breach.

21.3 Actions in Event of Breach. Upon Contractor's material breach, the State may:

- Terminate this contract under section 20.1; or
- Treat this contract as materially breached and pursue any of its remedies under this contract, at law, or in equity.

Upon the State's material breach, the Contractor may:

- Terminate this Contract under Section 20.2 and pursue any of its remedies under this Contract, at law, or in equity; or
- Treat this Contract as materially breached and, except as the remedy is limited in this Contract, pursue any of its remedies under this Contract, at law, or in equity.

22. FORCE MAJEURE

Neither party is responsible for failure to fulfill its obligations due to causes beyond its reasonable control, including without limitation, acts or omissions of government or military authority, acts of God, materials shortages, transportation delays, fires, floods, labor disturbances, riots, wars, terrorist acts, or any other causes, directly or indirectly beyond the reasonable control of the nonperforming party, so long as such party uses its best efforts to remedy such failure or delays. A party affected by a

Rev. 20231001

force majeure condition shall provide written notice to the other party within a reasonable time of the onset of the condition. In no event, however, shall the notice be provided later than 5 working days after the onset. If the notice is not provided within the 5 day period, then a party may not claim a force majeure event. A force majeure condition suspends a party's obligations under this contract, unless the parties mutually agree that the obligation is excused because of the condition.

23. WAIVER OF BREACH

Either party's failure to enforce any contract provisions after any event of breach is not a waiver of its right to enforce the provisions and exercise appropriate remedies if the breach occurs again. Neither party may assert the defense of waiver in these situations.

24. CONFORMANCE WITH CONTRACT

No alteration of the terms, conditions, delivery, price, quality, quantities, or specifications of the contract shall be granted without the State prior written consent. Product or services provided that do not conform to the contract terms, conditions, and specifications may be rejected and returned at Contractor's expense.

25. LIAISONS AND SERVICE OF NOTICES

25.1 Contract Liaisons. All project management and coordination on the State's behalf must be through a single point of contact designated as the State's liaison. Contractor shall designate a liaison that will provide the single point of contact for management and coordination of Contractor's work. All work performed under this contract must be coordinated between the State's liaison and Contractor's liaison.

Brent Neace, Real Estate Specialist, is the State's liaison. Address: PO Box 201601 Helena, MT 59620-1601 Telephone: (406) 444-4289 Fax: (406) 444-2684 E-Mail: brent.neace@mt.gov

Scott Crosby of Crosby Analytics is Contractor's liaison. P.O. Box 742 Cowley, WY 82420 Telephone: (307)-272-7421 E-mail: <u>scottcrosby@crosbyanalytics.com</u>

25.2 Notifications. The State's liaison and Contractor's liaison may be changed by written notice to the other party. Written notices, requests, or complaints must first be directed to the liaison. Notice may be provided by personal service, mail, or facsimile. If notice is provided by personal service or facsimile, the notice is effective upon receipt; if notice is provided by mail, the notice is effective within three (3) business days of mailing. A signed and dated acknowledgement of the notice is required of both parties.

Rev. 20231001

25.3 Identification/Substitution of Personnel. – N/A

26. MEETINGS

<u>26.1 Technical or Contractual Problems.</u> Contractor shall meet with the State's personnel, or designated representatives, to resolve technical or contractual problems occurring during the contract term or to discuss the progress made by Contractor and the State in the performance of their respective obligations, at no additional cost to the State. The State may request the meetings as problems arise and will be coordinated by the State. The State shall provide Contractor a minimum of three full working day notice of meeting date, time, and location. Face-to-face meetings are desired; however, at Contractor's option and expense, a conference call meeting may be substituted. Consistent failure to participate in problem resolution meetings, two consecutive missed or rescheduled meetings, or failure to make a good faith effort to resolve problems, may result in termination of the contract.

<u>26.2 Progress Meetings.</u> – N/A <u>26.3 Failure to Notify.</u> – N/A <u>26.4 State's Failure or Delay.</u> – N/A

27. Transition Assistance

If this contract is not renewed at the end of this term, if the contract is otherwise terminated before project completion, or if particular work on a project is terminated for any reason, Contractor shall provide transition assistance for a reasonable, mutually agreed period of time after the expiration or termination of this contract or particular work under this contract. The purpose of this assistance is to allow for the expired or terminated portion of the services to continue without interruption or adverse effect, and to facilitate the orderly transfer of such services to the State or its designees. The parties agree that such transition assistance is governed by the terms and conditions of this contract, except for those terms or conditions that do not reasonably apply to such transition assistance at the most current contract rates. If the State terminates a project or this contract for cause, then the State may offset the cost of paying Contractor for the additional resources Contractor utilized in providing transition assistance with any damages the State may have sustained as a result of Contractor's breach.

28. CHOICE OF LAW AND VENUE

Montana law governs this contract. The parties agree that any litigation concerning this bid, proposal, or this contract must be brought in the First Judicial District in and for the County of Lewis and Clark, State of Montana, and each party shall pay its own costs and attorney fees. (18-1-401, MCA.)

29. TAX EXEMPTION

State of Montana is exempt from Federal Excise Taxes (#81-0302402) except as otherwise provided in the federal Patient Protection and Affordable Care Act [P.I. 111-148, 124 Stat. 119].

30. AUTHORITY

This contract is issued under authority of Title 18, Montana Code Annotated, and the Administrative Rules of Montana, Title 2, chapter 5.

Rev. 20231001

31. SEVERABILITY CLAUSE

A declaration by any court or any other binding legal source that any provision of the contract is illegal and void shall not affect the legality and enforceability of any other provision of the contract, unless the provisions are mutually and materially dependent.

32. SCOPE, ENTIRE AGREEMENT, AND AMENDMENT

<u>32.1 Contract.</u> This contract consists of **11** numbered pages, Attachment A – Scope of Work and Attachment B – Supplemental Appraisal Instructions, Pages **12-17**. In the case of a dispute or ambiguity arising between or among the documents, the order of precedence of document interpretation is the same.

<u>32.2 Entire Agreement.</u> These documents are the entire agreement of the parties. They supersede all prior agreements, representations, and understandings. Any amendment or modification must be in a written agreement signed by all the parties.

33. WAIVER

The State's waiver of any Contractor obligation or responsibility in a specific situation is not a waiver in a future similar situation or is not a waiver of any other Contractor obligation or responsibility.

34. EXECUTION

The parties through their authorized agents have executed this contract on the dates set out below.

A scanned copy or facsimile copy of the original has the same force and effect as the original document.

STATE OF MONTANA Dept. Natural Resources & Conservation Trust Land Management Division PO Box 201601 1539 11th Avenue Helena, MT 59620-1601 Scott Crosby of Crosby Analytics P.O. Box 742 Cowley, WY 82420 FEDERAL ID #:45-4815811

BY:	Diedra Kloberdanz	Scott Crosby BY:
	(Deidra Kloberdanz, Bureau Chief)	(Scott Crosby of Crosby Analytics)
	DocuSigned by:	(scottcrosby,@ക്കെട്ടിപ്പുകളalytics.com)
	Diedra Eloberdanz	Scott Crosby
	(Signature)	(Signature)
DATE:	3/25/2024	DATE:

Rev. 20231001

ATTACHMENT A

Scope of Work for Appraisal of Potential Property Sale through the Cabin/Home Site Sale Program

DNRC FTLD Real Estate Management Bureau Cabin/Home Site Sale Program

Scope of Work for the Appraisal of Potential Property Sale Through the Cabin/Home Site Sales Program: 2023 VALLEY COUNTY NASHUA Appraisal

CLIENT, INTENDED USERS, PURPOSE AND INTENDED USE:

The clients are the State of Montana, the Montana Board of Land Commissioners (Land Board) and the Department of Natural Resources and Conservation (DNRC). The intended users are the State of Montana, the Montana Board of Land Commissioners (Land Board), the Department of Natural Resources and Conservation (DNRC). The purpose of the appraisal is to provide the clients with a credible opinion of current fair market value of the appraised subject property and is intended for use in the decision making process concerning the potential sale of said subject property.

DEFINITIONS:

Current fair market value. (12 C.F.R. § 34.42 (h)) Market value means the most probable price which a property should bring in a competitive and open market under all conditions requisite to a fair sale, the buyer and seller each acting prudently and knowledgeably, and assuming the price is not affected by undue stimulus. Implicit in this definition is the consummation of a sale as of a specified date and the passing of title from seller to buyer under conditions whereby:

(1) Buyer and seller are typically motivated;

(2) Both parties are well informed or well advised, and acting in what they consider their own best interests;

(3) A reasonable time is allowed for exposure in the open market;

(4) Payment is made in terms of case in U.S. dollars or in terms of financial arrangements comparable thereto; and

(5) The price represents the normal consideration for the property sold unaffected by special or creative financing or sales concessions granted by anyone associated with the sale.

Highest and best use. The reasonably probable and legal use of vacant land or an improved property, which is physically possible, appropriately supported, financially feasible, and that results in the highest value. The four criteria the highest and best use must meet are: legal permissibility, physical possibility, financial feasibility, and maximum profitability.

PROPERTY RIGHTS APPRAISED:

State of Montana lands are always to be appraised as if they are in private ownership and could be sold on the open market and are to be appraised in Fee Simple Interest. For analysis purposes, properties that have leases or licenses on them are to be appraised with the Hypothetical Condition the leases/licenses do not exist.

Rev. 20231001

EFFECTIVE DATE OF VALUATION AND DATE OF INSPECTION:

The latest date of inspection by the appraiser will be the effective date of the valuation.

SUBJECT PROPERTY DESCRIPTION & CHARACTERISTICS:

The legal descriptions and other characteristics of the state's property that are known by the state will be provided to the appraiser. However, the appraiser should verify, as best as possible, any information provided. Further, should any adverse conditions be found by the appraiser in the course of inspecting the property and neighborhood, or through researching information about the property, neighborhood and market, those conditions shall be communicated to the clients and may change the scope of work required.

The legal descriptions and other characteristics of the lessee's property that are known by the lessee will be provided to the appraiser. However, the appraiser should verify, as best as possible, any information provided. Further, should any adverse conditions be found by the appraiser in the course of inspecting the property, or through researching information about the property, neighborhood and market, those conditions shall be communicated to the clients and may change the scope of work required.

ASSIGNMENT CONDITIONS:

The appraiser must be a Montana certified general appraiser and must be competent to appraise the subject property. The appraisal is to conform to the latest edition of USPAP, and the opinion of value must be credible. The appraiser is to physically inspect the subject property at a level that will allow the appraiser to render a credible opinion of value about the property. The appraiser must have knowledge of the comparables through either personal inspection or with use of sources the appraiser deems reliable and must have at least viewed the comparables.

The appraiser will consider the highest and best use of the subject property. (Note: it may be possible that because of the characteristics of a subject property, or market, there may be different highest and best uses for different components of the property. Again, that will depend on the individual characteristics of the subject property and correlating market. The appraiser must look at what a typical buyer for the property would consider.)

Along with using the sales comparison approach to value in this appraisal, (using comparable sales of like properties in the subject's market or similar markets), the appraiser will also consider the cost and income approaches to value. The appraiser will use those approaches, as applicable, in order to provide a credible opinion of value. Any approaches not used are to be noted, along with a reasonable explanation as to why the approach or approaches were not applicable.

The appraisal will be an Appraisal Report as per USPAP, that will describe adequately, the information analyzed, appraisal methods and techniques employed, and reasoning that support the analyses, opinions and conclusions. All hypothetical conditions and extraordinary assumptions must be noted. The appraiser will provide one appraisal report that includes analysis and appraised values of the 1 (one) cabin and or home site identified in the Supplemental Appraisal Instructions.

Rev. 20231001

The subject property must be valued with the actual or hypothetical condition that the site has legal access.

All appraisals are to describe the market value trends, and provide a rate of change, for the markets of the subject property. Comparable sales used should be most recent sales available or be adjusted for market trends if appropriate. The comparable sales must be in reasonable proximity to the subject, preferably within the same county or a neighboring county. Use comparable sales of like properties.

The cabin and or home site (land) should be valued under the hypothetical condition that it is vacant raw land, without any site improvements, utilities, or buildings.

The appraisal report must list all real property improvements that were considered when arriving at the appraised value for the improvements. Improvements means a home or residence, outbuildings and structures, sleeping cabins, utilities, water systems, septic systems, docks, landscaping or any other improvements to the raw land.

The appraised value of state-owned land added to the allocated market value of the non-state-owned improvements value will not be greater than total market value of the property, with the hypothetical condition that land and improvements are in fee simple ownership, with one owner.

APPRAISED VALUES REQUIRED:

The appraisal for each cabin and home site must:

- 1. Include a total market value of the property, with the hypothetical condition that land and improvements are in fee simple ownership, with one owner.
- 2. Include a separate market value for the state-owned cabin or home site (land), under the hypothetical condition of it being vacant raw land exclusive of real property improvements.
- 3. Allocate a separate market value for the non-state-owned improvements, from the total market value derived in 1 above.
- 4. Valuation of the improvements must account for all forms of obsolescence.

ATTACHMENT B

MONTANA DNRC TRUST LAND MANAGEMENT DIVISION Supplemental Appraisal Instructions

This Scope of Work and Supplemental Appraisal Instructions are to be included in the appraiser's addendum.

Subject Property (Located in Valley County):

Ī	Sale #	Acres ±	Legal Description
	2040	2.82	TRACT 1 OF VALLEY COUNTY COS 484 Section 36, T28N-R41E


DNRC Contact Information: Brent Neace, Real Estate Specialist PO Box 201601 Helena, MT 59620-1601 Phone: (406) 444-4289	Sale 2040 – DNRC Glasgow Unit Manager Don Pyrah 406-228-2430 <u>dpyrah@mt.gov</u>
Fax: (406) 444-2684	<u>apyran@mt.gov</u>
brent.neace@mt.gov	

The following will be located in the body of the contract:

The appraisal report will be one document containing the parcel data and the analysis, opinions, and conclusions of value(s) for the parcel(s). If deemed necessary by the contractor rather than including the specific market data in the appraisal report, a separate addendum may be submitted containing the specific market data as a stand-alone document, which must be reviewed and accepted along with the appraisal, and may be returned to the appraiser for retention in his/her files upon request. The appraiser must submit an electronic copy as well as a printed copy of the appraisal report.

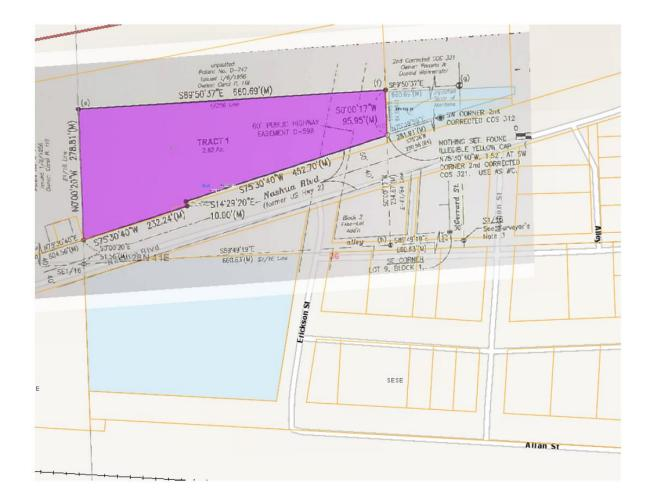
The definition of market value is that as defined in 12 C.F.R. § 34.42 (h).

The DNRC will provide access to each state parcel record, as maintained by the land office, including but not limited to aerial photos, land improvements, current lease data, any known property issues, surveys (if any). The local land office will provide the contact information to the appraiser, if necessary, in order for the appraiser to obtain access to the property.




Valley County Certificate of Survey 484

Rev. 20231001



Cabin Site Sale Parcel Map

Rev. 20231001




Renew online at <u>https://ebiz.mt.gov/pol</u> by signing in with your username and password.

The renewal cycle opens 60 days prior to the expiration date on your current license.

Renew your license prior to your expiration date to avoid being charged a late fee(s).

Remember to maintain your online account information with a password, security question and a valid email address. You can update your account information by accessing the 'Account Management' link when logged in.



Renew online at <u>https://ebiz.mt.gov/pol</u> by signing in with your username and password. The renewal cycle opens 60 days prior to the expiration date on your current license. Renew your license prior to your expiration date to avoid being charged a late fee(s).

Remember to maintain your online account information with a password, security question and a valid email address. You can update your account information by accessing the 'Account Management' link when logged in.

STATE OF MONTANA SALE #2040 PHOTOGRAPHS

All Pictures Taken On 4-23-24 By Scott Crosby PIC #1: DWELLING – PIC TAKEN LOOKING SOUTHEAST



PIC #2: DWELLING (INTERIOR) KITCHEN – PIC TAKEN LOOKING EAST





PIC #3: DWELLING (INTERIOR) KITCHEN – PIC TAKEN LOOKING NORTH

PIC #4: DWELLING (INTERIOR) BEDROOM - PIC TAKEN LOOKING EAST





PIC #5: DWELLING (INTERIOR) BATHROOM – PIC TAKEN LOOKING NORTH

PIC #6: DWELLING (INTERIOR) UPSTAIRS – PIC TAKEN LOOKING EAST





PIC #7: SHED – PIC TAKEN LOOKING NORTH TO NORTHWEST

PIC #8: SHED – PIC TAKEN LOOKING NORTHWEST



PIC #9: SHED – PIC TAKEN LOOKING SOUTHWEST



PIC #10: SITE – PIC TAKEN LOOKING WEST



PIC #11: SITE - PIC TAKEN LOOKING NORTH



PIC #12: SITE – PIC TAKEN LOOKING SOUTHEAST TOWARDS HOME & NASHUA





PIC #13: SITE – PIC TAKEN LOOKING EAST TOWARDS HOME & NASHUA

PIC #14: SITE – PIC TAKEN LOOKING NORTH



PIC #15: PROPERTY ACCESS ROAD – PIC TAKEN LOOKING EAST



PIC #16: CITY WATER – PIC TAKEN LOOKING WEST



PICTURE LOCATION MAP



LAND MIX ADJUSTMENT FOR SUBJECT PROPERTY

	Sa		Value			Subject	Suk		%	Value	
Category	Ac	res	Per Acre		Total	Category	Ac	cres	Total	Per Acre	Total
	_		4 0.00							A 0.00	4
RANGELAND		-	\$ 0.00		\$-	RANGELAND		-	0.00%		
DRY CROPLAND		-	\$ 0.00		\$-	DRY CROPLAND		-	0.00%	-	
IRRIGATED CROP		-	\$ 0.00		\$-	IRRIGATED CROP		-	0.00%	-	
HAYLAND		-	\$ 0.00		\$-	HAYLAND		-	0.00%		
TAME PASTURE		-	\$ 0.00		\$ -	TAME PASTURE		-	0.00%		
RIVER BOTTOM		-	\$ 0.00		\$-	RIVER BOTTOM		-	0.00%		\$ 0
OTHER		-	\$ 0.00		\$-	OTHER		-	0.00%	-	
STATE/FEDERAL LEASE		-	\$ 0.00		\$ -	STATE/FEDERAL LEASE		-	0.00%	•	
FARMSTEAD		2.5	\$ 20,000.00		\$ 50,000	FARMSTEAD		2.82		\$ 20,000.00	
TOTAL		2.50	\$ 20,000.00		\$ 50,000	TOTAL		2.82	100.00%	\$ 7,092.20	\$ 20,000
LAND MIX ADJUSTMENT	-		-	\$ 0							
Sale #1 Improvements	Utility	Cond.	Size	\$/Unit		Subject Improvements	Utility		Size	\$/Unit	Contrib. Value
				0.00	\$0	DWELLING	POOR	POOR	812	45.00	\$ 36,540
				0.00	\$0	REMOVAL OF OLD BUILDINGS	-	-	1	-15000.00	\$ (15,000)
				0.00	\$ 0						
				0.00	\$0						
				0.00	\$0						
				0.00	\$0						
				0.00	\$0						
				0.00	\$0						
				0.00	\$ 0						
				0.00	\$ O						
				0.00	\$ 0						
				0.00	\$ 0						
				0.00	\$ 0						\$ -
TOTAL			Per Acre	\$ -		TOTAL			Per Acre	\$ 7,638.30	\$ 21,540
IMPROVEMENT ADJUSTM	ENT		1	\$ 7,638							. ,
				1							
Sale #2	Sa	le	Value					-ie et	%	Malara	
Category						Subject	Sub	ijeci	70	Value	
	Ac	res	Per Acre		Total	Category		cres	Total	Per Acre	Total
	Ac	res	Per Acre			Category			Total	Per Acre	
RANGELAND	Ac	-	Per Acre \$ 0.00		\$-	Category RANGELAND			Total 0.00%	Per Acre \$ 0.00	\$ 0
RANGELAND DRY CROPLAND			Per Acre \$ 0.00 \$ 0.00		\$- \$-	Category RANGELAND DRY CROPLAND		cres	Total 0.00% 0.00%	Per Acre \$ 0.00 \$ 0.00	\$0 \$0
RANGELAND	Ac	-	Per Acre \$ 0.00 \$ 0.00 \$ 0.00		\$ - \$ - \$ -	Category RANGELAND		cres	Total 0.00%	Per Acre \$ 0.00 \$ 0.00	\$ 0 \$ 0 \$ 0
RANGELAND DRY CROPLAND IRRIGATED CROP HAYLAND		-	Per Acre \$ 0.00 \$ 0.00 \$ 0.00 \$ 0.00		\$ - \$ - \$ - \$ -	Category RANGELAND DRY CROPLAND IRRIGATED CROP HAYLAND		- -	Total 0.00% 0.00%	Per Acre \$ 0.00 \$ 0.00 \$ 0.00	\$ 0 \$ 0 \$ 0 \$ 0
RANGELAND DRY CROPLAND IRRIGATED CROP HAYLAND TAME PASTURE		-	Per Acre \$ 0.00 \$ 0.00 \$ 0.00 \$ 0.00 \$ 0.00 \$ 0.00 \$ 0.00		\$ - \$ - \$ - \$ - \$ -	Category RANGELAND DRY CROPLAND IRRIGATED CROP HAYLAND TAME PASTURE		- - -	Total 0.00% 0.00% 0.00% 0.00%	Per Acre \$ 0.00 \$ 0.00 \$ 0.00 \$ 0.00 \$ 0.00 \$ 0.00	\$ 0 \$ 0 \$ 0 \$ 0 \$ 0 \$ 0 \$ 0
RANGELAND DRY CROPLAND IRRIGATED CROP HAYLAND		-	Per Acre \$ 0.00 \$ 0.00 \$ 0.00 \$ 0.00 \$ 0.00 \$ 0.00 \$ 0.00 \$ 0.00 \$ 0.00		\$ - \$ - \$ - \$ - \$ - \$ - \$ - \$ -	Category RANGELAND DRY CROPLAND IRRIGATED CROP HAYLAND		- - - - -	Total 0.00% 0.00% 0.00% 0.00%	Per Acre \$ 0.00 \$ 0.00 \$ 0.00 \$ 0.00 \$ 0.00 \$ 0.00 \$ 0.00 \$ 0.00 \$ 0.00	\$ 0 \$ 0 \$ 0 \$ 0 \$ 0 \$ 0 \$ 0 \$ 0 \$ 0
RANGELAND DRY CROPLAND IRRIGATED CROP HAYLAND TAME PASTURE			Per Acre \$ 0.00 \$ 0.00 \$ 0.00 \$ 0.00 \$ 0.00 \$ 0.00 \$ 0.00 \$ 0.00 \$ 0.00 \$ 0.00 \$ 0.00 \$ 0.00		\$ - \$ - \$ - \$ - \$ - \$ - \$ - \$ - \$ - \$ -	Category RANGELAND DRY CROPLAND IRRIGATED CROP HAYLAND TAME PASTURE RIVER BOTTOM OTHER		- - - - - -	Total 0.00% 0.00% 0.00% 0.00%	Per Acre \$ 0.00 \$ 0.00 \$ 0.00 \$ 0.00 \$ 0.00 \$ 0.00 \$ 0.00 \$ 0.00 \$ 0.00	\$ 0 \$ 0 \$ 0 \$ 0 \$ 0 \$ 0 \$ 0 \$ 0 \$ 0
RANGELAND DRY CROPLAND IRRIGATED CROP HAYLAND TAME PASTURE RIVER BOTTOM			Per Acre \$ 0.00 \$ 0.00 \$ 0.00 \$ 0.00 \$ 0.00 \$ 0.00 \$ 0.00 \$ 0.00 \$ 0.00		\$ - \$ - \$ - \$ - \$ - \$ - \$ - \$ - \$ - \$ -	Category RANGELAND DRY CROPLAND IRRIGATED CROP HAYLAND TAME PASTURE RIVER BOTTOM		- - - - - - - - - - - -	Total 0.00% 0.00% 0.00% 0.00% 0.00%	Per Acre \$ 0.00 \$ 0.00 \$ 0.00 \$ 0.00 \$ 0.00 \$ 0.00 \$ 0.00 \$ 0.00 \$ 0.00 \$ 0.00 \$ 0.00	\$ 0 \$ 0 \$ 0 \$ 0 \$ 0 \$ 0 \$ 0 \$ 0
RANGELAND DRY CROPLAND IRRIGATED CROP HAYLAND TAME PASTURE RIVER BOTTOM OTHER		- - - - - - -	Per Acre \$ 0.00 \$ 0.00 \$ 0.00 \$ 0.00 \$ 0.00 \$ 0.00 \$ 0.00 \$ 0.00 \$ 0.00 \$ 0.00 \$ 0.00 \$ 0.00		\$ - \$ - \$ - \$ - \$ - \$ - \$ - \$ - \$ - \$ -	Category RANGELAND DRY CROPLAND IRRIGATED CROP HAYLAND TAME PASTURE RIVER BOTTOM OTHER		- - - - - - - - - -	Total 0.00% 0.00% 0.00% 0.00% 0.00% 0.00% 100.00%	Per Acre \$ 0.00 \$ 0.00 \$ 0.00 \$ 0.00 \$ 0.00 \$ 0.00 \$ 0.00 \$ 0.00 \$ 0.00 \$ 0.00 \$ 0.00 \$ 0.00 \$ 0.00 \$ 0.00	\$ 0 \$ 0 \$ 0 \$ 0 \$ 0 \$ 0 \$ 0 \$ 0
RANGELAND DRY CROPLAND IRRIGATED CROP HAYLAND TAME PASTURE RIVER BOTTOM OTHER STATE/FEDERAL LEASE			Per Acre \$ 0.00 \$ 0.00 \$ 0.00 \$ 0.00 \$ 0.00 \$ 0.00 \$ 0.00 \$ 0.00 \$ 0.00 \$ 0.00 \$ 0.00 \$ 0.00		\$ - \$ - \$ - \$ - \$ - \$ - \$ - \$ - \$ - \$ -	Category RANGELAND DRY CROPLAND IRRIGATED CROP HAYLAND TAME PASTURE RIVER BOTTOM OTHER STATE/FEDERAL LEASE		- - - - - - - - - - - -	Total 0.00% 0.00% 0.00% 0.00% 0.00% 0.00% 100.00%	Per Acre \$ 0.00 \$ 0.00 \$ 0.00 \$ 0.00 \$ 0.00 \$ 0.00 \$ 0.00 \$ 0.00 \$ 0.00 \$ 0.00 \$ 0.00 \$ 0.00	\$ 0 \$ 0 \$ 0 \$ 0 \$ 0 \$ 0 \$ 0 \$ 0
RANGELAND DRY CROPLAND IRRIGATED CROP HAYLAND TAME PASTURE RIVER BOTTOM OTHER STATE/FEDERAL LEASE FARMSTEAD	Ac	- - - - - - 2.5	Per Acre \$ 0.00 \$ 0.00 \$ 0.00 \$ 0.00 \$ 0.00 \$ 0.00 \$ 0.00 \$ 0.00 \$ 0.00 \$ 0.00 \$ 0.00 \$ 0.00 \$ 0.00 \$ 0.00 \$ 0.00	\$ 0	\$ - \$ - \$ - \$ - \$ - \$ - \$ - \$ - \$ - \$ -	Category RANGELAND DRY CROPLAND IRRIGATED CROP HAYLAND TAME PASTURE RIVER BOTTOM OTHER STATE/FEDERAL LEASE FARMSTEAD			Total 0.00% 0.00% 0.00% 0.00% 0.00% 0.00% 100.00%	Per Acre \$ 0.00 \$ 0.00 \$ 0.00 \$ 0.00 \$ 0.00 \$ 0.00 \$ 0.00 \$ 0.00 \$ 0.00 \$ 0.00 \$ 0.00 \$ 0.00 \$ 0.00 \$ 0.00	\$ 0 \$ 0 \$ 0 \$ 0 \$ 0 \$ 0 \$ 0 \$ 0
RANGELAND DRY CROPLAND IRRIGATED CROP HAYLAND TAME PASTURE RIVER BOTTOM OTHER STATE/FEDERAL LEASE FARMSTEAD TOTAL		- - - - - - 2.5	Per Acre \$ 0.00 \$ 0.00 \$ 0.00 \$ 0.00 \$ 0.00 \$ 0.00 \$ 0.00 \$ 0.00 \$ 0.00 \$ 0.00 \$ 0.00 \$ 0.00 \$ 0.00 \$ 0.00 \$ 0.00 \$ 0.00	\$ 0	\$ - \$ - \$ - \$ - \$ - \$ - \$ - \$ - \$ - \$ -	Category RANGELAND DRY CROPLAND IRRIGATED CROP HAYLAND TAME PASTURE RIVER BOTTOM OTHER STATE/FEDERAL LEASE FARMSTEAD TOTAL			Total 0.00% 0.00% 0.00% 0.00% 0.00% 0.00% 0.00% 0.00% 100.00% 100.00%	Per Acre \$ 0.00 \$ 0.00 \$ 0.00 \$ 0.00 \$ 0.00 \$ 0.00 \$ 0.00 \$ 0.00 \$ 0.00 \$ 0.00 \$ 0.00 \$ 0.00 \$ 0.00 \$ 0.00 \$ - \$ 30,488.00 \$ 10,811.35	\$ 0 \$ 0 \$ 0 \$ 0 \$ 0 \$ 0 \$ 0 \$ 0
RANGELAND DRY CROPLAND IRRIGATED CROP HAYLAND TAME PASTURE RIVER BOTTOM OTHER STATE/FEDERAL LEASE FARMSTEAD TOTAL	Ac	- - - - - - 2.5	Per Acre \$ 0.00 \$ 0.00 \$ 0.00 \$ 0.00 \$ 0.00 \$ 0.00 \$ 0.00 \$ 0.00 \$ 0.00 \$ 0.00 \$ 0.00 \$ 0.00 \$ 0.00 \$ 0.00 \$ 0.00	ļ	\$ - \$ - \$ - \$ - \$ - \$ - \$ - \$ - \$ - \$ -	Category RANGELAND DRY CROPLAND IRRIGATED CROP HAYLAND TAME PASTURE RIVER BOTTOM OTHER STATE/FEDERAL LEASE FARMSTEAD			Total 0.00% 0.00% 0.00% 0.00% 0.00% 0.00% 100.00%	Per Acre \$ 0.00 \$ 0.00 \$ 0.00 \$ 0.00 \$ 0.00 \$ 0.00 \$ 0.00 \$ 0.00 \$ 0.00 \$ 0.00 \$ 0.00 \$ 0.00 \$ 0.00 \$ 0.00	\$ 0 \$ 0 \$ 0 \$ 0 \$ 0 \$ 0 \$ 0 \$ 0
RANGELAND DRY CROPLAND IRRIGATED CROP HAYLAND TAME PASTURE RIVER BOTTOM OTHER STATE/FEDERAL LEASE FARMSTEAD TOTAL LAND MIX ADJUSTMENT		- - - - - - - - - - - - - - - 2.5 2.46	Per Acre \$ 0.00 \$ 0.00 \$ 0.00 \$ 0.00 \$ 0.00 \$ 0.00 \$ 0.00 \$ 0.00 \$ 0.00 \$ 0.00 \$ 0.00 \$ 0.00 \$ 0.00 \$ 0.00 \$ 0.00 \$ 0.00	\$0 \$/Unit 0.00	\$ - \$ - \$ - \$ - \$ - \$ - \$ - \$ -	Category RANGELAND DRY CROPLAND IRRIGATED CROP HAYLAND TAME PASTURE RIVER BOTTOM OTHER STATE/FEDERAL LEASE FARMSTEAD TOTAL Subject Improvements DWELLING	Ac		Total 0.00% 0.00% 0.00% 0.00% 0.00% 0.00% 0.00% 100.00% 100.00% Size 812	Per Acre \$ 0.00 \$ 0.00 \$ 0.00 \$ 0.00 \$ 0.00 \$ 0.00 \$ 0.00 \$ 0.00 \$ 0.00 \$ 0.00 \$ 0.00 \$ 0.00 \$ 0.00 \$ - \$ 30,488.00 \$ 10,811.35 \$ - \$ 45.00	\$ 0 0 0 0 0 0 0 0 0 0 0 0 0 0 0 0 0 0 0
RANGELAND DRY CROPLAND IRRIGATED CROP HAYLAND TAME PASTURE RIVER BOTTOM OTHER STATE/FEDERAL LEASE FARMSTEAD TOTAL LAND MIX ADJUSTMENT		- - - - - - - - - - - - - - - 2.5 2.46	Per Acre \$ 0.00 \$ 0.00 \$ 0.00 \$ 0.00 \$ 0.00 \$ 0.00 \$ 0.00 \$ 0.00 \$ 0.00 \$ 0.00 \$ 0.00 \$ 0.00 \$ 0.00 \$ 0.00 \$ 0.00 \$ 0.00	\$0 \$/Unit 0.00 0.00	\$ - \$ - \$ - \$ - \$ - \$ - \$ - \$ -	Category RANGELAND DRY CROPLAND IRRIGATED CROP HAYLAND TAME PASTURE RIVER BOTTOM OTHER STATE/FEDERAL LEASE FARMSTEAD TOTAL Subject Improvements DWELLING REMOVAL OF OLD BUILDINGS	Ac		Total 0.00% 0.00% 0.00% 0.00% 0.00% 0.00% 0.00% 0.00% 100.00% 100.00% Size	Per Acre \$ 0.00 \$ 0.00 \$ 0.00 \$ 0.00 \$ 0.00 \$ 0.00 \$ 0.00 \$ 0.00 \$ 0.00 \$ 0.00 \$ 0.00 \$ 0.00 \$ 0.00 \$ 0.00 \$ - \$ 30,488.00 \$ 10,811.35 \$ /Unit	\$ 0
RANGELAND DRY CROPLAND IRRIGATED CROP HAYLAND TAME PASTURE RIVER BOTTOM OTHER STATE/FEDERAL LEASE FARMSTEAD TOTAL LAND MIX ADJUSTMENT		- - - - - - - - - - - - - - - - - - -	Per Acre \$ 0.00 \$ 0.00 \$ 0.00 \$ 0.00 \$ 0.00 \$ 0.00 \$ 0.00 \$ 0.00 \$ 0.00 \$ 0.00 \$ 0.00 \$ 0.00 \$ 0.00 \$ 0.00 \$ 0.00 \$ 0.00	\$ 0 \$/Unit 0.00 0.00 0.00	\$ - \$ - \$ - \$ - \$ 5 - \$	Category RANGELAND DRY CROPLAND IRRIGATED CROP HAYLAND TAME PASTURE RIVER BOTTOM OTHER STATE/FEDERAL LEASE FARMSTEAD TOTAL Subject Improvements DWELLING REMOVAL OF OLD BUILDINGS 0	Ac		Total 0.00% 0.00% 0.00% 0.00% 0.00% 0.00% 0.00% 100.00% 100.00% Size 812	Per Acre \$ 0.00 \$ 0.00 \$ 0.00 \$ 0.00 \$ 0.00 \$ 0.00 \$ 0.00 \$ 0.00 \$ 0.00 \$ 0.00 \$ 0.00 \$ 0.00 \$ 0.00 \$ - \$ 30,488.00 \$ 10,811.35 \$ - \$ 45.00	\$ 0 0 0 0 0 0 0 0 0 0 0 0 0 0 0 0 0 0 0
RANGELAND DRY CROPLAND IRRIGATED CROP HAYLAND TAME PASTURE RIVER BOTTOM OTHER STATE/FEDERAL LEASE FARMSTEAD TOTAL LAND MIX ADJUSTMENT		- - - - - - - - - - - - - - - - - - -	Per Acre \$ 0.00 \$ 0.00 \$ 0.00 \$ 0.00 \$ 0.00 \$ 0.00 \$ 0.00 \$ 0.00 \$ 0.00 \$ 0.00 \$ 0.00 \$ 0.00 \$ 0.00 \$ 0.00 \$ 0.00 \$ 0.00	\$ 0 \$/Unit 0.00 0.00 0.00 0.00	\$ - \$ - \$ - \$ - \$ - \$ - \$ - \$ - \$ - \$ -	Category RANGELAND DRY CROPLAND IRRIGATED CROP HAYLAND TAME PASTURE RIVER BOTTOM OTHER STATE/FEDERAL LEASE FARMSTEAD TOTAL Subject Improvements DWELLING REMOVAL OF OLD BUILDINGS 0 0	Ac		Total 0.00% 0.00% 0.00% 0.00% 0.00% 0.00% 0.00% 100.00% 100.00% Size 812 1	Per Acre \$ 0.00	\$ 0 \$ 0 \$ 0 \$ 0 \$ 0 \$ 0 \$ 0 \$ 0
RANGELAND DRY CROPLAND IRRIGATED CROP HAYLAND TAME PASTURE RIVER BOTTOM OTHER STATE/FEDERAL LEASE FARMSTEAD TOTAL LAND MIX ADJUSTMENT		- - - - - - - - - - - - - - - - - - -	Per Acre \$ 0.00 \$ 0.00 \$ 0.00 \$ 0.00 \$ 0.00 \$ 0.00 \$ 0.00 \$ 0.00 \$ 0.00 \$ 0.00 \$ 0.00 \$ 0.00 \$ 0.00 \$ 0.00 \$ 0.00 \$ 0.00	\$ 0 \$/Unit 0.00 0.00 0.00 0.00 0.00	\$ - \$ - \$ - \$ - \$ - \$ - \$ - \$ - \$ - \$ -	Category RANGELAND DRY CROPLAND IRRIGATED CROP HAYLAND TAME PASTURE RIVER BOTTOM OTHER STATE/FEDERAL LEASE FARMSTEAD TOTAL Subject Improvements DWELLING REMOVAL OF OLD BUILDINGS 0 0 0 0 0 0 0 0 0 0 0 0 0 0 0 0 0 0 0	Ac		Total 0.00% 0.00% 0.00% 0.00% 0.00% 0.00% 0.00% 100.00% 100.00% Size 812 1 -	Per Acre \$ 0.00 \$ 0.00 \$ 0.00 \$ 0.00 \$ 0.00 \$ 0.00 \$ 0.00 \$ 0.00 \$ 0.00 \$ 0.00 \$ 0.00 \$ 0.00 \$ - \$ 30,488.00 \$ 10,811.35 \$ - \$ /Unit 45.00 (15,000.00)	\$ 0 \$ 0 \$ 0 \$ 0 \$ 0 \$ 0 \$ 0 \$ 0
RANGELAND DRY CROPLAND IRRIGATED CROP HAYLAND TAME PASTURE RIVER BOTTOM OTHER STATE/FEDERAL LEASE FARMSTEAD TOTAL LAND MIX ADJUSTMENT		- - - - - - - - - - - - - - - - - - -	Per Acre \$ 0.00 \$ 0.00 \$ 0.00 \$ 0.00 \$ 0.00 \$ 0.00 \$ 0.00 \$ 0.00 \$ 0.00 \$ 0.00 \$ 0.00 \$ 0.00 \$ 0.00 \$ 0.00 \$ 0.00 \$ 0.00	\$ 0 \$/Unit 0.00 0.00 0.00 0.00 0.00 0.00	\$	Category RANGELAND DRY CROPLAND IRRIGATED CROP HAYLAND TAME PASTURE RIVER BOTTOM OTHER STATE/FEDERAL LEASE FARMSTEAD TOTAL Subject Improvements DWELLING REMOVAL OF OLD BUILDINGS 0 0 0 0 0 0 0 0 0 0 0 0 0 0 0 0 0 0 0	Ac		Total 0.00% 0.00% 0.00% 0.00% 0.00% 0.00% 0.00% 100.00% 100.00% Size 812 1	Per Acre \$ 0.00 \$ 0.00 \$ 0.00 \$ 0.00 \$ 0.00 \$ 0.00 \$ 0.00 \$ 0.00 \$ 0.00 \$ 0.00 \$ 0.00 \$ 10,811.35 \$ 10,811.35 \$ 10,811.35 \$ 10,811.35	\$ 0 0 0 0 0 0 0 0 0 0 0 0 0 0 0 0 0 0 0
RANGELAND DRY CROPLAND IRRIGATED CROP HAYLAND TAME PASTURE RIVER BOTTOM OTHER STATE/FEDERAL LEASE FARMSTEAD TOTAL LAND MIX ADJUSTMENT		- - - - - - - - - - - - - - - - - - -	Per Acre \$ 0.00 \$ 0.00 \$ 0.00 \$ 0.00 \$ 0.00 \$ 0.00 \$ 0.00 \$ 0.00 \$ 0.00 \$ 0.00 \$ 0.00 \$ 0.00 \$ 0.00 \$ 0.00 \$ 0.00 \$ 0.00	\$ 0 \$/Unit 0.00 0.00 0.00 0.00 0.00 0.00 0.00	\$ - \$ - \$ - \$ - \$ - \$ - \$ - \$ - \$ - \$ -	Category RANGELAND RANGELAND DRY CROPLAND IRRIGATED CROP HAYLAND TAME PASTURE RIVER BOTTOM OTHER STATE/FEDERAL LEASE FARMSTEAD TOTAL Subject Improvements DWELLING REMOVAL OF OLD BUILDINGS 0 0 0 0 0 0 0 0 0 0 0 0 0 0 0 0 0 0 0	Ac		Total 0.00% 0.00% 0.00% 0.00% 0.00% 0.00% 0.00% 100.00% 100.00% Size 812 1	Per Acre \$ 0.00 \$ 0.00 \$ 0.00 \$ 0.00 \$ 0.00 \$ 0.00 \$ 0.00 \$ 0.00 \$ 0.00 \$ 0.00 \$ 0.00 \$ 0.00 \$ 10,811.35 \$ 10,811.35 \$ 10,811.35 \$ - - - - - - - - - - -	\$ 0 \$ 0 \$ 0 \$ 0 \$ 0 \$ 0 \$ 0 \$ 0
RANGELAND DRY CROPLAND IRRIGATED CROP HAYLAND TAME PASTURE RIVER BOTTOM OTHER STATE/FEDERAL LEASE FARMSTEAD TOTAL LAND MIX ADJUSTMENT		- - - - - - - - - - - - - - - - - - -	Per Acre \$ 0.00 \$ 0.00 \$ 0.00 \$ 0.00 \$ 0.00 \$ 0.00 \$ 0.00 \$ 0.00 \$ 0.00 \$ 0.00 \$ 0.00 \$ 0.00 \$ 0.00 \$ 0.00 \$ 0.00 \$ 0.00	\$ 0 \$/Unit 0.00 0.00 0.00 0.00 0.00 0.00 0.00 0.	\$ - \$ - \$ - \$ - \$ - \$ - \$ - \$ - \$ - \$ -	Category RANGELAND RANGELAND DRY CROPLAND IRRIGATED CROP HAYLAND TAME PASTURE RIVER BOTTOM OTHER STATE/FEDERAL LEASE FARMSTEAD TOTAL Subject Improvements DWELLING REMOVAL OF OLD BUILDINGS 0 0 0 0 0 0 0 0 0 0 0 0 0 0 0 0 0 0 0	Ac		Total 0.00% 0.00% 0.00% 0.00% 0.00% 0.00% 0.00% 100.00% 100.00% Size 812 1	Per Acre \$ 0.00 \$ 0.00 \$ 0.00 \$ 0.00 \$ 0.00 \$ 0.00 \$ 0.00 \$ 0.00 \$ 0.00 \$ 0.00 \$ 0.00 \$ 0.00 \$ 0.00 \$ 0.00 \$ 30,488.00 \$ 10,811.35 \$ /Unit 45.00 (15,000.00) - - - - - - - - - -	\$ 0 0 0 0 0 0 0 0 0 0 0 0 0 0 0 0 0 0 0
RANGELAND DRY CROPLAND IRRIGATED CROP HAYLAND TAME PASTURE RIVER BOTTOM OTHER STATE/FEDERAL LEASE FARMSTEAD TOTAL LAND MIX ADJUSTMENT		- - - - - - - - - - - - - - - - - - -	Per Acre \$ 0.00 \$ 0.00 \$ 0.00 \$ 0.00 \$ 0.00 \$ 0.00 \$ 0.00 \$ 0.00 \$ 0.00 \$ 0.00 \$ 0.00 \$ 0.00 \$ 0.00 \$ 0.00 \$ 0.00 \$ 0.00	\$ 0 \$/Unit 0.00 0.00 0.00 0.00 0.00 0.00 0.00 0.	\$ - \$ - \$ - \$ - \$ - \$ - \$ - \$ - \$ - \$ -	Category RANGELAND RANGELAND DRY CROPLAND IRRIGATED CROP HAYLAND TAME PASTURE RIVER BOTTOM OTHER STATE/FEDERAL LEASE FARMSTEAD TOTAL Subject Improvements DWELLING REMOVAL OF OLD BUILDINGS 0 0 0 0 0 0 0 0 0 0 0 0 0 0 0 0 0 0 0	Ac		Total 0.00% 0.00% 0.00% 0.00% 0.00% 0.00% 0.00% 100.00% 100.00% Size 812 1	Per Acre \$ 0.00 \$ 0.00 \$ 0.00 \$ 0.00 \$ 0.00 \$ 0.00 \$ 0.00 \$ 0.00 \$ 0.00 \$ 0.00 \$ 0.00 \$ 0.00 \$ 10,811.35 \$ 10,811.35 \$ 10,000.00 1 - - - - - - - - - - - - - - - - - - - - -	\$ 0
RANGELAND DRY CROPLAND IRRIGATED CROP HAYLAND TAME PASTURE RIVER BOTTOM OTHER STATE/FEDERAL LEASE FARMSTEAD TOTAL LAND MIX ADJUSTMENT		- - - - - - - - - - - - - - - - - - -	Per Acre \$ 0.00 \$ 0.00 \$ 0.00 \$ 0.00 \$ 0.00 \$ 0.00 \$ 0.00 \$ 0.00 \$ 0.00 \$ 0.00 \$ 0.00 \$ 0.00 \$ 0.00 \$ 0.00 \$ 0.00 \$ 0.00	\$ 0 \$/Unit 0.00 0.00 0.00 0.00 0.00 0.00 0.00 0.	\$ - \$ - \$ - \$ - \$ - \$ - \$ - \$ - \$ - \$ - \$ - \$ - \$ - \$ 75,000 \$ 75,000 \$ 00 \$ 00 \$ 00 \$ 00 \$ 00 \$ 00 \$ 00 \$ 00 \$ 00 \$ 00 \$ 00 \$ 00 \$ 00 \$ 00	Category RANGELAND DRY CROPLAND IRRIGATED CROP HAYLAND TAME PASTURE RIVER BOTTOM OTHER STATE/FEDERAL LEASE FARMSTEAD TOTAL Subject Improvements DWELLING REMOVAL OF OLD BUILDINGS 0 0 0 0 0 0 0 0 0 0 0 0 0 0 0 0 0 0 0	Ac		Total 0.00% 0.00% 0.00% 0.00% 0.00% 0.00% 0.00% 100.00% 100.00% Size 812 1	Per Acre \$ 0.00 \$ 0.00 \$ 0.00 \$ 0.00 \$ 0.00 \$ 0.00 \$ 0.00 \$ 0.00 \$ 0.00 \$ 0.00 \$ 0.00 \$ 0.00 \$ 0.00 \$ 10,811.35 \$ \$ \$ 10,811.35 \$ - \$ - \$ - \$ - \$ - \$ - \$ - \$ - \$ - \$ - \$ - \$ - \$ - \$ - \$ - \$ - \$ - \$ - \$	\$ 0 0 0 0 0 0 0 0 0 0 0 0 0 0 0 0 0 0 0
RANGELAND DRY CROPLAND IRRIGATED CROP HAYLAND TAME PASTURE RIVER BOTTOM OTHER STATE/FEDERAL LEASE FARMSTEAD TOTAL LAND MIX ADJUSTMENT		- - - - - - - - - - - - - - - - - - -	Per Acre \$ 0.00 \$ 0.00 \$ 0.00 \$ 0.00 \$ 0.00 \$ 0.00 \$ 0.00 \$ 0.00 \$ 0.00 \$ 0.00 \$ 0.00 \$ 0.00 \$ 0.00 \$ 0.00 \$ 0.00 \$ 0.00	\$ 0 \$/Unit 0.00 0.00 0.00 0.00 0.00 0.00 0.00 0.	\$ - \$ - \$ - \$ - \$ - \$ - \$ - \$ - \$ - \$ - \$ - \$ - \$ - \$ 75,000 \$ 75,000 \$ 00 \$ 00 \$ 00 \$ 00 \$ 00 \$ 00 \$ 00 \$ 00 \$ 00 \$ 00 \$ 00 \$ 00 \$ 00 \$ 00	Category RANGELAND DRY CROPLAND IRRIGATED CROP HAYLAND TAME PASTURE RIVER BOTTOM OTHER STATE/FEDERAL LEASE FARMSTEAD TOTAL Subject Improvements DWELLING REMOVAL OF OLD BUILDINGS 0 0 0 0 0 0 0 0 0 0 0 0 0 0 0 0 0 0 0	Ac		Total 0.00% 0.00% 0.00% 0.00% 0.00% 0.00% 0.00% 100.00% 100.00% 5ize 812 1	Per Acre \$ 0.00 \$ 0.00 \$ 0.00 \$ 0.00 \$ 0.00 \$ 0.00 \$ 0.00 \$ 0.00 \$ 0.00 \$ 0.00 \$ 0.00 \$ 0.00 \$ 0.00 \$ 0.00 \$ 10,811.35 \$ \$ \$ 10,811.35 \$ - - - - - - - - - - - - - - - - - - - - - - - - - - - - -	\$ 0 0 0 0 0 0 0 0 0 0 0 0 0 0 0 0 0 0 0
RANGELAND DRY CROPLAND IRRIGATED CROP HAYLAND TAME PASTURE RIVER BOTTOM OTHER STATE/FEDERAL LEASE FARMSTEAD TOTAL LAND MIX ADJUSTMENT		- - - - - - - - - - - - - - - - - - -	Per Acre \$ 0.00 \$ 0.00 \$ 0.00 \$ 0.00 \$ 0.00 \$ 0.00 \$ 0.00 \$ 0.00 \$ 0.00 \$ 0.00 \$ 0.00 \$ 0.00 \$ 0.00 \$ 0.00 \$ 0.00 \$ 0.00	\$ 0 \$/Unit 0.00 0.00 0.00 0.00 0.00 0.00 0.00 0.	\$ - \$ - \$ - \$ - \$ - \$ - \$ - \$ - \$ - \$ - \$ - \$ - \$ 75,000 \$ 75,000 \$ 75,000 \$ 00 \$ 00 \$ 00 \$ 00 \$ 00 \$ 00 \$ 00 \$ 00 \$ 00 \$ 00 \$ 00 \$ 00 \$ 00	Category RANGELAND DRY CROPLAND IRRIGATED CROP HAYLAND TAME PASTURE RIVER BOTTOM OTHER STATE/FEDERAL LEASE FARMSTEAD TOTAL Subject Improvements DWELLING REMOVAL OF OLD BUILDINGS 0 0 0 0 0 0 0 0 0 0 0 0 0 0 0 0 0 0 0	Ac		Total 0.00% 0.00% 0.00% 0.00% 0.00% 0.00% 0.00% 100.00% 100.00% Size 812 1	Per Acre \$ 0.00 \$ 0.00 \$ 0.00 \$ 0.00 \$ 0.00 \$ 0.00 \$ 0.00 \$ 0.00 \$ 0.00 \$ 0.00 \$ 0.00 \$ 0.00 \$ 0.00 \$ 10,811.35 \$ \$ \$ 10,811.35 \$ - \$ - \$ - \$ - \$ - \$ - \$ - \$ - \$ - \$ - \$ - \$ - \$ - \$ - \$ - \$ - \$ - \$ - \$	\$ 0 0 0 0 0 0 0 0 0 0 0 0 0 0 0 0 0 0 0
RANGELAND DRY CROPLAND IRRIGATED CROP HAYLAND TAME PASTURE RIVER BOTTOM OTHER STATE/FEDERAL LEASE FARMSTEAD TOTAL LAND MIX ADJUSTMENT		- - - - - - - - - - - - - - - - - - -	Per Acre \$ 0.00 \$ 0.00 \$ 0.00 \$ 0.00 \$ 0.00 \$ 0.00 \$ 0.00 \$ 0.00 \$ 0.00 \$ 0.00 \$ 0.00 \$ 0.00 \$ 0.00 \$ 0.00 \$ 0.00 \$ 0.00	\$ 0 \$/Unit 0.00 0.00 0.00 0.00 0.00 0.00 0.00 0.	\$	Category RANGELAND DRY CROPLAND IRRIGATED CROP HAYLAND TAME PASTURE RIVER BOTTOM OTHER STATE/FEDERAL LEASE FARMSTEAD TOTAL Subject Improvements DWELLING REMOVAL OF OLD BUILDINGS 0 0 0 0 0 0 0 0 0 0 0 0 0 0 0 0 0 0 0	Ac	rres - - - - - 2.82 2.82 2.82 POOR 0 0 0 0 0 0 0 0 0 0 0 0 0	Total 0.00% 0.00% 0.00% 0.00% 0.00% 0.00% 0.00% 100.00% 100.00% 100.00%	Per Acre \$ 0.00 \$ 0.00 \$ 0.00 \$ 0.00 \$ 0.00 \$ 0.00 \$ 0.00 \$ 0.00 \$ 0.00 \$ 0.00 \$ 0.00 \$ 0.00 \$ 0.00 \$ 10,811.35 \$ 45.00 (15,000.00) - - - - - - - - - - - - - - - - - - -	\$ 0 \$ 0 \$ 0 \$ 0 \$ 0 \$ 0 \$ 0 \$ 0
RANGELAND DRY CROPLAND IRRIGATED CROP HAYLAND TAME PASTURE RIVER BOTTOM OTHER STATE/FEDERAL LEASE FARMSTEAD TOTAL LAND MIX ADJUSTMENT		- - - - - - - - - - - - - - - - - - -	Per Acre \$ 0.00 \$ 0.00 \$ 0.00 \$ 0.00 \$ 0.00 \$ 0.00 \$ 0.00 \$ 0.00 \$ 0.00 \$ 0.00 \$ 0.00 \$ 0.00 \$ 0.00 \$ 0.00 \$ 0.00 \$ 0.00	\$ 0 \$/Unit 0.00 0.00 0.00 0.00 0.00 0.00 0.00 0.	\$ - \$ - \$ - \$ - \$ - \$ - \$ - \$ - \$ - \$ - \$ - \$ - \$ - \$ - \$ - \$ - \$ - \$ 0 \$ 0 \$ 0 \$ 0 \$ 0 \$ 0 \$ 0 \$ 0 \$ 0 \$ 0 \$ 0 \$ 0 \$ 0 \$ 0 \$ 0 \$ 0 \$ 0 \$ 0 \$ 0	Category RANGELAND DRY CROPLAND IRRIGATED CROP HAYLAND TAME PASTURE RIVER BOTTOM OTHER STATE/FEDERAL LEASE FARMSTEAD TOTAL Subject Improvements DWELLING REMOVAL OF OLD BUILDINGS 0 0 0 0 0 0 0 0 0 0 0 0 0 0 0 0 0 0 0	Ac	rres - - - - - 2.82 2.82 2.82 POOR 0 0 0 0 0 0 0 0 0 0 0 0 0	Total 0.00% 0.00% 0.00% 0.00% 0.00% 0.00% 0.00% 100.00% 100.00% 100.00%	Per Acre \$ 0.00 \$ 0.00 \$ 0.00 \$ 0.00 \$ 0.00 \$ 0.00 \$ 0.00 \$ 0.00 \$ 0.00 \$ 0.00 \$ 0.00 \$ 0.00 \$ 10,811.35 \$ 10,811.35 \$ 10,811.35 \$ - - - - - - - - - - - - - - - - - - - - - - - - - - - - - - - - - - - - - <	\$ 0 \$ 0 \$ 0 \$ 0 \$ 0 \$ 0 \$ 0 \$ 0

| Sale #3 | Sa | ie | Value | |

 | Subject | Sul | | % | Value | | | | | | |
 | | | | | |
 | | | | |
 |
 | | | | | | | | | |
 | | | | | | | | | | | | | | | | | | | |
 | | | | | | | | | | | | |
|---|-----------|--|---|---
--
--
--|---|-----------|---|---
---|---|--|-----------|---|---|---|---|--|-----------|---|---|---
--
--|---|-----------|---|---|---
--
--|---|-----------|---|---|---|---|---|-----------|---
--|---|---|---|-----------|---|--|---|---|---|-----------|---|--|---|---|---|-----------|---|--|---
---|---|-----------|---|--|---|---|---|----|--|--|---|---|
| Category | Ac | res | Per Acre | | Total

 | Category | A | cres | Total | Per Acre | Total | | | | | |
 | | | | | |
 | | | | |
 |
 | | | | | | | | | | | | | | | | | | | |
 | | | | | | | | | | | | | | | | | | | |
 | | | | | | | | | | | | |
| | | | | | 4

 | | | | | | | | | | | |
 | | | | | |
 | | | | |
 |
 | | | | | | | | | | | | | | | | | | | |
 | | | | | | | | | | | | | | | | | | | |
 | | | | | | | | | | | | |
| RANGELAND | | - | \$ 0.00 | | \$ -

 | RANGELAND | | - | 0.00% | | • | | | | | |
 | | | | | |
 | | | | |
 |
 | | | | | | | | | | | | | | | | | | | |
 | | | | | | | | | | | | | | | | | | | |
 | | | | | | | | | | | | |
| DRY CROPLAND | | - | \$ 0.00 | | \$ -

 | DRY CROPLAND | | - | 0.00% | | | | | | | |
 | | | | | |
 | | | | |
 |
 | | | | | | | | | | | | | | | | | | | |
 | | | | | | | | | | | | | | | | | | | |
 | | | | | | | | | | | | |
| IRRIGATED CROP | | - | \$ 0.00 | | \$ -

 | IRRIGATED CROP | | - | 0.00% | 1 | \$ 0 | | | | | |
 | | | | | |
 | | | | |
 |
 | | | | | | | | | | | | | | | | | | | |
 | | | | | | | | | | | | | | | | | | | |
 | | | | | | | | | | | | |
| HAYLAND | | - | \$ 0.00 | | \$ -

 | HAYLAND | | - | 0.00% | | \$ 0 | | | | | |
 | | | | | |
 | | | | |
 |
 | | | | | | | | | | | | | | | | | | | |
 | | | | | | | | | | | | | | | | | | | |
 | | | | | | | | | | | | |
| TAME PASTURE | | - | \$ 0.00 | | \$ -

 | TAME PASTURE | - | | 0.00% | | | | | | | |
 | | | | | |
 | | | | |
 |
 | | | | | | | | | | | | | | | | | | | |
 | | | | | | | | | | | | | | | | | | | |
 | | | | | | | | | | | | |
| RIVER BOTTOM | | - | \$ 0.00 | | \$ -

 | RIVER BOTTOM | | - | | 1 | \$ 0 | | | | | |
 | | | | | |
 | | | | |
 |
 | | | | | | | | | | | | | | | | | | | |
 | | | | | | | | | | | | | | | | | | | |
 | | | | | | | | | | | | |
| OTHER | | - | \$ 0.00 | | \$ -

 | OTHER | | - | 0.00% | | | | | | | |
 | | | | | |
 | | | | |
 |
 | | | | | | | | | | | | | | | | | | | |
 | | | | | | | | | | | | | | | | | | | |
 | | | | | | | | | | | | |
| STATE/FEDERAL LEASE | | - | \$ - | | \$ -

 | STATE/FEDERAL LEASE | | - | 0.00% | | \$ 0 | | | | | |
 | | | | | |
 | | | | |
 |
 | | | | | | | | | | | | | | | | | | | |
 | | | | | | | | | | | | | | | | | | | |
 | | | | | | | | | | | | |
| FARMSTEAD | | 2.58 | \$ 31,008.00 | | \$ 80,001

 | FARMSTEAD | | 2.82 | | , . , | | | | | | |
 | | | | | |
 | | | | |
 |
 | | | | | | | | | | | | | | | | | | | |
 | | | | | | | | | | | | | | | | | | | |
 | | | | | | | | | | | | |
| TOTAL | | 2.58 | \$ 31,008.00 | | \$ 80,001

 | TOTAL | | 2.82 | 100.00% | \$ 10,995.74 | \$ 31,008 | | | | | |
 | | | | | |
 | | | | |
 |
 | | | | | | | | | | | | | | | | | | | |
 | | | | | | | | | | | | | | | | | | | |
 | | | | | | | | | | | | |
| LAND MIX ADJUSTMENT | | - | | \$ 0 |

 | | | | | | | | | | | |
 | | | | | |
 | | | | |
 |
 | | | | | | | | | | | | | | | | | | | |
 | | | | | | | | | | | | | | | | | | | |
 | | | | | | | | | | | | |
| | | | | |

 | | | • | | | | | | | | |
 | | | | | |
 | | | | |
 |
 | | | | | | | | | | | | | | | | | | | |
 | | | | | | | | | | | | | | | | | | | |
 | | | | | | | | | | | | |
| Sale #3 Improvements | Utility | Cond. | Size | \$/Unit |

 | Subject Improvements | Utility | Cond. | Size | \$/Unit | Contrib. Value | | | | | |
 | | | | | |
 | | | | |
 |
 | | | | | | | | | | | | | | | | | | | |
 | | | | | | | | | | | | | | | | | | | |
 | | | | | | | | | | | | |
| | | | | 0.00 | \$ C

 | DWELLING | POOR | POOR | 812 | 45.00 | \$ 36,540 | | | | | |
 | | | | | |
 | | | | |
 |
 | | | | | | | | | | | | | | | | | | | |
 | | | | | | | | | | | | | | | | | | | |
 | | | | | | | | | | | | |
| | | | | 0.00 | \$ C

 | REMOVAL OF OLD BUILDINGS | 0 | 0 | 1 | (15,000.00) | \$ (15,000) | | | | | |
 | | | | | |
 | | | | |
 |
 | | | | | | | | | | | | | | | | | | | |
 | | | | | | | | | | | | | | | | | | | |
 | | | | | | | | | | | | |
| | | | | 0.00 |

 | | | 0 | - | - | \$- | | | | | |
 | | | | | |
 | | | | |
 |
 | | | | | | | | | | | | | | | | | | | |
 | | | | | | | | | | | | | | | | | | | |
 | | | | | | | | | | | | |
| | | | | 0.00 |

 | | | 0 | - | - | \$- | | | | | |
 | | | | | |
 | | | | |
 |
 | | | | | | | | | | | | | | | | | | | |
 | | | | | | | | | | | | | | | | | | | |
 | | | | | | | | | | | | |
| | | | | 0.00 | •

 | | | 0 | - | - | \$- | | | | | |
 | | | | | |
 | | | | |
 |
 | | | | | | | | | | | | | | | | | | | |
 | | | | | | | | | | | | | | | | | | | |
 | | | | | | | | | | | | |
| | | | | 0.00 |

 | | | 0 | - | - | \$- | | | | | |
 | | | | | |
 | | | | |
 |
 | | | | | | | | | | | | | | | | | | | |
 | | | | | | | | | | | | | | | | | | | |
 | | | | | | | | | | | | |
| | | | | 0.00 |

 | | | 0 | - | - | \$- | | | | | |
 | | | | | |
 | | | | |
 |
 | | | | | | | | | | | | | | | | | | | |
 | | | | | | | | | | | | | | | | | | | |
 | | | | | | | | | | | | |
| | | | | 0.00 | \$ C

 | - | | 0 | - | - | \$- | | | | | |
 | | | | | |
 | | | | |
 |
 | | | | | | | | | | | | | | | | | | | |
 | | | | | | | | | | | | | | | | | | | |
 | | | | | | | | | | | | |
| | | | | 0.00 | \$ C

 | 0 | 0 | 0 | - | - | \$- | | | | | |
 | | | | | |
 | | | | |
 |
 | | | | | | | | | | | | | | | | | | | |
 | | | | | | | | | | | | | | | | | | | |
 | | | | | | | | | | | | |
| | | | | 0.00 | \$ C

 | 0 | 0 | 0 | - | - | \$- | | | | | |
 | | | | | |
 | | | | |
 |
 | | | | | | | | | | | | | | | | | | | |
 | | | | | | | | | | | | | | | | | | | |
 | | | | | | | | | | | | |
| | | | | 0.00 | \$ C

 | 0 | 0 | 0 | - | - | \$- | | | | | |
 | | | | | |
 | | | | |
 |
 | | | | | | | | | | | | | | | | | | | |
 | | | | | | | | | | | | | | | | | | | |
 | | | | | | | | | | | | |
| | | | | 0.00 | \$ C

 | 0 | 0 | 0 | - | - | \$- | | | | | |
 | | | | | |
 | | | | |
 |
 | | | | | | | | | | | | | | | | | | | |
 | | | | | | | | | | | | | | | | | | | |
 | | | | | | | | | | | | |
| | | | | 0.00 | \$ C

 | 0 | 0 | 0 | - | - | \$- | | | | | |
 | | | | | |
 | | | | |
 |
 | | | | | | | | | | | | | | | | | | | |
 | | | | | | | | | | | | | | | | | | | |
 | | | | | | | | | | | | |
| TOTAL | | | Per Acre | \$- | ć r

 | TOTAL | | • | Per Acre | \$ 7,638.30 | \$ 21,540 | | | | | |
 | | | | | |
 | | | | |
 |
 | | | | | | | | | | | | | | | | | | | |
 | | | | | | | | | | | | | | | | | | | |
 | | | | | | | | | | | | |
| | | | i ci /ici c | Ŷ | γ U

 | IOTAL | | | I CI ACIC | ÷ 7,050.50 | φ)οιο | | | | | |
 | | | | | |
 | | | | |
 |
 | | | | | | | | | | | | | | | | | | | |
 | | | | | | | | | | | | | | | | | | | |
 | | | | | | | | | | | | |
| IMPROVEMENT ADJUSTME | NT | | rerviere | \$ 7,638 | γ U

 | | | | I CI ACIC | <i>Ş 1,030.30</i> | ¢ 22,510 | | | | | |
 | | | | | |
 | | | | |
 |
 | | | | | | | | | | | | | | | | | | | |
 | | | | | | | | | | | | | | | | | | | |
 | | | | | | | | | | | | |
| IMPROVEMENT ADJUSTME | ŇT | | | | φ

 | | | | | ÷ 7,030.50 | ¥ 10.0 | | | | | |
 | | | | | |
 | | | | |
 |
 | | | | | | | | | | | | | | | | | | | |
 | | | | | | | | | | | | | | | | | | | |
 | | | | | | | | | | | | |
| IMPROVEMENT ADJUSTME
Sale #4 | NT
Sa | le | Value | | φ (

 | Subject | Sul | oject | % | Value | Ŷ <u></u> | | | | | |
 | | | | | |
 | | | | |
 |
 | | | | | | | | | | | | | | | | | | | |
 | | | | | | | | | | | | | | | | | | | |
 | | | | | | | | | | | | |
| | | | | | Total

 | | | <mark>oject</mark>
cres | | | Total | | | | | |
 | | | | | |
 | | | | |
 |
 | | | | | | | | | | | | | | | | | | | |
 | | | | | | | | | | | | | | | | | | | |
 | | | | | | | | | | | | |
| Sale #4
Category | Sa | | Value
Per Acre | \$ 7,638 | Total

 | Subject
Category | | | %
Total | Value
Per Acre | Total | | | | | |
 | | | | | |
 | | | | |
 |
 | | | | | | | | | | | | | | | | | | | |
 | | | | | | | | | | | | | | | | | | | |
 | | | | | | | | | | | | |
| Sale #4
Category
RANGELAND | Sa | | Value
Per Acre
\$ 0.00 | \$ 7,638 | Total

 | Subject
Category
RANGELAND | | | <mark>%</mark>
Total
0.00% | Value
Per Acre
\$ 0.00 | Total
\$ 0 | | | | | |
 | | | | | |
 | | | | |
 |
 | | | | | | | | | | | | | | | | | | | |
 | | | | | | | | | | | | | | | | | | | |
 | | | | | | | | | | | | |
| Sale #4
Category
RANGELAND
DRY CROPLAND | Sa | res
-
- | Value Per Acre \$ 0.00 \$ 0.00 | \$ 7,638 | Total
\$ -
\$ -

 | Subject
Category
RANGELAND
DRY CROPLAND | | cres
-
- | %
Total
0.00%
0.00% | Value Per Acre \$ 0.00 \$ 0.00 | Total
\$ 0
\$ 0 | | | | | |
 | | | | | |
 | | | | |
 |
 | | | | | | | | | | | | | | | | | | | |
 | | | | | | | | | | | | | | | | | | | |
 | | | | | | | | | | | | |
| Sale #4
Category
RANGELAND
DRY CROPLAND
IRRIGATED CROP | Sa | res | Value Per Acre \$ 0.00 \$ 0.00 \$ 0.00 \$ 0.00 | \$ 7,638 | Total
\$ -
\$ -
\$ -

 | Subject
Category
RANGELAND
DRY CROPLAND
IRRIGATED CROP | | cres
- | %
Total
0.00%
0.00%
0.00% | Value Per Acre \$ 0.00 \$ 0.00 \$ 0.00 | Total
\$ 0
\$ 0
\$ 0 | | | | | |
 | | | | | |
 | | | | |
 |
 | | | | | | | | | | | | | | | | | | | |
 | | | | | | | | | | | | | | | | | | | |
 | | | | | | | | | | | | |
| Sale #4
Category
RANGELAND
DRY CROPLAND
IRRIGATED CROP
HAYLAND | Sa | res
-
-
-
- | Value Per Acre \$ 0.00 \$ 0.00 \$ 0.00 \$ 0.00 \$ 0.00 \$ 0.00 \$ 0.00 | \$ 7,638 | Total
\$ -
\$ -
\$ -
\$ -
\$ -

 | Subject
Category
RANGELAND
DRY CROPLAND
IRRIGATED CROP
HAYLAND | | cres
-
- | Total
0.00%
0.00%
0.00%
0.00% | Value Per Acre \$ 0.00 \$ 0.00 \$ 0.00 \$ 0.00 \$ 0.00 | Total \$ 0 \$ 0 \$ 0 \$ 0 | | | | | |
 | | | | | |
 | | | | |
 |
 | | | | | | | | | | | | | | | | | | | |
 | | | | | | | | | | | | | | | | | | | |
 | | | | | | | | | | | | |
| Sale #4
Category
RANGELAND
DRY CROPLAND
IRRIGATED CROP
HAYLAND
TAME PASTURE | Sa | -
-
- | Value Per Acre \$ 0.000 \$ 0.000 \$ 0.000 \$ 0.000 \$ 0.000 \$ 0.000 \$ 0.000 | \$ 7,638 | Total
\$ -
\$ -
\$ -
\$ -
\$ -
\$ -
\$ -
\$ -
\$ -

 | Subject
Category
RANGELAND
DRY CROPLAND
IRRIGATED CROP
HAYLAND
TAME PASTURE | | -
-
- | %
Total
0.00%
0.00%
0.00%
0.00% | Value Per Acre \$ 0.00 \$ 0.00 \$ 0.00 \$ 0.00 \$ 0.00 \$ 0.00 \$ 0.00 | Total
\$ 0
\$ 0
\$ 0
\$ 0
\$ 0
\$ 0
\$ 0
\$ 0 | | | | | |
 | | | | | |
 | | | | |
 |
 | | | | | | | | | | | | | | | | | | | |
 | | | | | | | | | | | | | | | | | | | |
 | | | | | | | | | | | | |
| Sale #4
Category
RANGELAND
DRY CROPLAND
IRRIGATED CROP
HAYLAND
TAME PASTURE
RIVER BOTTOM | Sa | res
-
-
-
-
-
-
- | Value Per Acre \$ | \$ 7,638 | Total
\$ -
\$ -

 | Subject
Category
RANGELAND
DRY CROPLAND
IRRIGATED CROP
HAYLAND
TAME PASTURE
RIVER BOTTOM | | -
-
-
-
-
-
-
- | %
Total
0.00%
0.00%
0.00%
0.00%
0.00% | Value Per Acre \$ 0.00 \$ 0.00 \$ 0.00 \$ 0.00 \$ 0.00 \$ 0.00 \$ 0.00 \$ 0.00 \$ 0.00 \$ 0.00
 | Total \$ 0 \$ 0 \$ 0 \$ 0 \$ 0 \$ 0 \$ 0 \$ 0 \$ 0 \$ 0 | | | | | | | | | | | |

 | | | | | |

 | | | | | | | | | | | | | | | | | | | |
 | | | | | | | | | | | | | | | | | | | |
 | | | | | | |
| Sale #4
Category
RANGELAND
DRY CROPLAND
IRRIGATED CROP
HAYLAND
TAME PASTURE
RIVER BOTTOM
OTHER | Sa | res
-
-
-
-
- | Value Per Acre \$ | \$ 7,638 | Total
\$ -
\$ -

 | Subject
Category
RANGELAND
DRY CROPLAND
IRRIGATED CROP
HAYLAND
TAME PASTURE
RIVER BOTTOM
OTHER | | -
-
-
-
-
- | % Total 0.00% 0.00% 0.00% 0.00% 0.00% 0.00% 0.00% 0.00% | Value Per Acre \$ 0.00 \$ 0.00 \$ 0.00 \$ 0.00 \$ 0.00 \$ 0.00 \$ 0.00 \$ 0.00 \$ 0.00 \$ 0.00 \$ 0.00
 | Total \$ 0 \$ 0 \$ 0 \$ 0 \$ 0 \$ 0 \$ 0 \$ 0 \$ 0 \$ 0 \$ 0 \$ 0 | | | | | | | | | | | |

 | | | | | |

 | | | | | | | | | | | | | | | | | | | |
 | | | | | | | | | | | | | | | | | | | |
 | | | | | | |
| Sale #4
Category
RANGELAND
DRY CROPLAND
IRRIGATED CROP
HAYLAND
TAME PASTURE
RIVER BOTTOM
OTHER
STATE/FEDERAL LEASE | Sa | res
-
-
-
-
-
-
-
-
-
-
-
-
- | Value Per Acre \$ | \$ 7,638 | Total
\$ -
\$ -
\$ -
\$ -
\$ -
\$ -
\$ -
\$ -
\$ -
\$ -

 | Subject
Category
RANGELAND
DRY CROPLAND
IRRIGATED CROP
HAYLAND
TAME PASTURE
RIVER BOTTOM
OTHER
STATE/FEDERAL LEASE | | -
-
-
-
-
-
-
-
-
-
-
- | % Total 0.00% 0.00% 0.00% 0.00% 0.00% 0.00% 0.00% | Value Per Acre \$ 0.00 \$ 0.00 \$ 0.00 \$ 0.00 \$ 0.00 \$ 0.00 \$ 0.00 \$ 0.00 \$ 0.00 \$ 0.00 \$ 0.00 | Total \$ 0 \$ 0 \$ 0 \$ 0 \$ 0 \$ 0 \$ 0 \$ 0 \$ 0 \$ 0 \$ 0 \$ 0 \$ 0 | | | | | |
 | | | | | |
 | | | | |
 |
 | | | | | | | | | | | | | | | | | | | |
 | | | | | | | | | | | | | | | | | | | |
 | | | | | | | | | | | | |
| Sale #4
Category
RANGELAND
DRY CROPLAND
IRRIGATED CROP
HAYLAND
TAME PASTURE
RIVER BOTTOM
OTHER | Sa | res
-
-
-
-
-
-
-
-
- | Value Per Acre \$ | \$ 7,638 | Total
\$ -
\$ -

 | Subject
Category
RANGELAND
DRY CROPLAND
IRRIGATED CROP
HAYLAND
TAME PASTURE
RIVER BOTTOM
OTHER | | -
-
-
-
-
-
-
-
-
-
-
- | % Total 0.00% 0.00% 0.00% 0.00% 0.00% 0.00% | Value Per Acre \$ 0.00 \$ 0.00 \$ 0.00 \$ 0.00 \$ 0.00 \$ 0.00 \$ 0.00 \$ 0.00 \$ 0.00 \$ 0.00 \$ 0.00
 | Total \$ 0 \$ 0 \$ 0 \$ 0 \$ 0 \$ 0 \$ 0 \$ 0 \$ 0 \$ 0 \$ 0 \$ 0 | | | | | | | | | | | |

 | | | | | |

 | | | | | | | | | | | | | | | | | | | |
 | | | | | | | | | | | | | | | | | | | |
 | | | | | | |
| Sale #4
Category
RANGELAND
DRY CROPLAND
IRRIGATED CROP
HAYLAND
TAME PASTURE
RIVER BOTTOM
OTHER
STATE/FEDERAL LEASE | Sa | res
-
-
-
-
-
-
-
-
-
-
-
-
- | Value Per Acre \$ | \$ 7,638 | Total
\$ -
\$ -
\$ -
\$ -
\$ -
\$ -
\$ -
\$ -
\$ -
\$ -

 | Subject
Category
RANGELAND
DRY CROPLAND
IRRIGATED CROP
HAYLAND
TAME PASTURE
RIVER BOTTOM
OTHER
STATE/FEDERAL LEASE | | -
-
-
-
-
-
-
-
-
-
-
- | % Total 0.00% 0.00% 0.00% 0.00% 0.00% 0.00% 0.00% | Value Per Acre \$ 0.00 \$ 0.00 \$ 0.00 \$ 0.00 \$ 0.00 \$ 0.00 \$ 0.00 \$ 0.00 \$ 0.00 \$ 0.00 \$ 0.00 \$ 0.00 \$ 0.00 \$ 0.00 | Total \$ 0 \$ 0 \$ 0 \$ 0 \$ 0 \$ 0 \$ 0 \$ 0 \$ 0 \$ 0 \$ 0 \$ 0 \$ 0 | | | | | |
 | | | | | |
 | | | | |
 |
 | | | | | | | | | | | | | | | | | | | |
 | | | | | | | | | | | | | | | | | | | |
 | | | | | | | | | | | | |
| Sale #4
Category
RANGELAND
DRY CROPLAND
IRRIGATED CROP
HAYLAND
TAME PASTURE
RIVER BOTTOM
OTHER
STATE/FEDERAL LEASE
FARMSTEAD | Sa | res
-
-
-
-
-
-
-
-
-
-
-
-
-
-
-
-
-
-
- | Value Per Acre \$ 0.00 \$ 0.00 \$ 0.00 \$ 0.00 \$ 0.00 \$ 0.00 \$ 0.00 \$ 0.00 \$ 0.00 \$ 0.00 \$ 0.00 \$ 0.00 \$ 0.00 \$ 0.00 \$ 24,784.00 | \$ 7,638 | Total \$ - <tr td=""> <tr td=""> \$ <tr td=""></tr></tr></tr>

 | Subject
Category
RANGELAND
DRY CROPLAND
IRRIGATED CROP
HAYLAND
TAME PASTURE
RIVER BOTTOM
OTHER
STATE/FEDERAL LEASE
FARMSTEAD | | -
-
-
-
-
-
-
-
-
-
-
-
-
-
-
-
-
-
- | % Total 0.00% 0.00% 0.00% 0.00% 0.00% 0.00% 100.00% | Value Per Acre \$ 0.00 \$ 0.00 \$ 0.00 \$ 0.00 \$ 0.00 \$ 0.00 \$ 0.00 \$ 0.00 \$ 0.00 \$ 0.00 \$ 0.00 \$ 0.00 \$ 0.00 \$ 0.00 | Total \$ 0 \$ 0 \$ 0 \$ 0 \$ 0 \$ 0 \$ 0 \$ 0 \$ 0 \$ 0 \$ 0 \$ 0 \$ 0 \$ 0 \$ 0 \$ 0 | | | | | |
 | | | | | |
 | | | | |
 |
 | | | | | | | | | | | | | | | | | | | |
 | | | | | | | | | | | | | | | | | | | |
 | | | | | | | | | | | | |
| | | | | |

 | | | | | | | | | | | |
 | | | | | |
 | | | | |
 |
 | | | | | | | | | | | | | | | | | | | |
 | | | | | | | | | | | | | | | | | | | |
 | | | | | | | | | | | | |
| | | | | |

 | | | | | | | | | | | |
 | | | | | |
 | | | | |
 |
 | | | | | | | | | | | | | | | | | | | |
 | | | | | | | | | | | | | | | | | | | |
 | | | | | | | | | | | | |
| | | | | |

 | | | | | | | | | | | |
 | | | | | |
 | | | | |
 |
 | | | | | | | | | | | | | | | | | | | |
 | | | | | | | | | | | | | | | | | | | |
 | | | | | | | | | | | | |
| Sale #4
Category
RANGELAND
DRY CROPLAND
IRRIGATED CROP
HAYLAND
TAME PASTURE
RIVER BOTTOM
OTHER
STATE/FEDERAL LEASE
FARMSTEAD
TOTAL
LAND MIX ADJUSTMENT | | res
-
-
-
-
-
-
-
-
-
-
-
-
-
-
-
-
-
-
- | Value Per Acre \$ 0.00 \$ 0.00 \$ 0.00 \$ 0.00 \$ 0.00 \$ 0.00 \$ 0.00 \$ 0.00 \$ 0.00 \$ 0.00 \$ 0.00 \$ 0.00 \$ 0.00 \$ 0.00 \$ 0.00 \$ 0.00 \$ 24,784.00 | \$ 7,638 | Total \$ - \$ - \$ - \$ - \$ - \$ - \$ - \$ - \$ - \$ - \$ - \$ - \$ - \$ - \$ - \$ - \$ - \$ 143,747

 | Subject
Category
RANGELAND
DRY CROPLAND
IRRIGATED CROP
HAYLAND
TAME PASTURE
RIVER BOTTOM
OTHER
STATE/FEDERAL LEASE
FARMSTEAD
TOTAL | | -
-
-
-
-
-
-
-
-
-
-
-
-
-
-
-
-
-
- | % Total 0.00% 0.00% 0.00% 0.00% 0.00% 0.00% 0.00% 0.00% 0.00% 0.00% 0.00% 0.00% 0.00% 0.00% 100.00% | Value Per Acre \$ 0.00 \$ 0.00 \$ 0.00 \$ 0.00 \$ 0.00 \$ 0.00 \$ 0.00 \$ 0.00 \$ 0.00 \$ 0.00 \$ 0.00 \$ 0.00 \$ 0.00 \$ 0.00 \$ 0.00 \$ - \$ 24,784.00 \$ 8,788.65 | Total \$ 0 \$ 0 \$ 0 \$ 0 \$ 0 \$ 0 \$ 0 \$ 0 \$ 0 \$ 0 \$ 0 \$ 0 \$ 24,784 | | | | | |
 | | | | | |
 | | | | |
 |
 | | | | | | | | | | | | | | | | | | | |
 | | | | | | | | | | | | | | | | | | | |
 | | | | | | | | | | | | |
| Sale #4
Category
RANGELAND
DRY CROPLAND
IRRIGATED CROP
HAYLAND
TAME PASTURE
RIVER BOTTOM
OTHER
STATE/FEDERAL LEASE
FARMSTEAD
TOTAL
LAND MIX ADJUSTMENT
Sale #4 Improvements | Sa
Aci | res
-
-
-
-
-
-
-
-
-
-
-
-
-
-
-
-
-
-
- | Value Per Acre \$ 0.00 \$ 0.00 \$ 0.00 \$ 0.00 \$ 0.00 \$ 0.00 \$ 0.00 \$ 0.00 \$ 0.00 \$ 0.00 \$ 0.00 \$ 0.00 \$ 0.00 \$ 24,784.00 Size | \$ 7,638 | Total
\$ -
\$ -
\$ -
\$ -
\$ -
\$ -
\$ -
\$ -

 | Subject
Category
RANGELAND
DRY CROPLAND
IRRIGATED CROP
HAYLAND
TAME PASTURE
RIVER BOTTOM
OTHER
STATE/FEDERAL LEASE
FARMSTEAD
TOTAL
Subject Improvements | | | % Total 0.00% 0.00% 0.00% 0.00% 0.00% 0.00% 0.00% 0.00% 0.00% 0.00% 0.00% 0.00% 0.00% 0.00% 0.00% 0.00% 100.00% Size | Value Per Acre \$ 0.00 \$ 0.00 \$ 0.00 \$ 0.00 \$ 0.00 \$ 0.00 \$ 0.00 \$ 0.00 \$ 0.00 \$ 0.00 \$ 0.00 \$ 0.00 \$ 0.00 \$ 0.00 \$ - \$ 24,784.00 \$ 8,788.65 #/Unit */Unit | Total \$ 0 \$ 0 \$ 0 \$ 0 \$ 0 \$ 0 \$ 0 \$ 0 \$ 0 \$ 0 \$ 0 \$ 0 \$ 24,784 \$ 24,784 Contrib. Value Contrib. Value | | | | | |
 | | | | | |
 | | | | |
 |
 | | | | | | | | | | | | | | | | | | | |
 | | | | | | | | | | | | | | | | | | | |
 | | | | | | | | | | | | |
| Sale #4
Category
RANGELAND
DRY CROPLAND
IRRIGATED CROP
HAYLAND
TAME PASTURE
RIVER BOTTOM
OTHER
STATE/FEDERAL LEASE
FARMSTEAD
TOTAL
LAND MIX ADJUSTMENT | | res
-
-
-
-
-
-
-
-
-
-
-
-
-
-
-
-
-
-
- | Value Per Acre \$ 0.00 \$ 0.00 \$ 0.00 \$ 0.00 \$ 0.00 \$ 0.00 \$ 0.00 \$ 0.00 \$ 0.00 \$ 0.00 \$ 0.00 \$ 0.00 \$ 0.00 \$ 0.00 \$ 0.00 \$ 0.00 \$ 24,784.00 | \$ 7,638 | Total \$ - \$ - \$ - \$ - \$ - \$ - \$ - \$ - \$ - \$ - \$ - \$ - \$ - \$ 143,747 Contrib. Value \$ \$ 56,250

 | Subject
Category
RANGELAND
DRY CROPLAND
IRRIGATED CROP
HAYLAND
TAME PASTURE
RIVER BOTTOM
OTHER
STATE/FEDERAL LEASE
FARMSTEAD
TOTAL
Subject Improvements
DWELLING | | | % Total 0.00% 0.00% 0.00% 0.00% 0.00% 0.00% 0.00% 0.00% 0.00% 0.00% 0.00% 0.00% 0.00% 0.00% 0.00% 100.00% Size 812 | Value Per Acre \$ 0.00 \$ 0.00 \$ 0.00 \$ 0.00 \$ 0.00 \$ 0.00 \$ 0.00 \$ 0.00 \$ 0.00 \$ 0.00 \$ 0.00 \$ 0.00 \$ 0.00 \$ 24,784.00 \$ 8,788.65 \$ 45.00 | Total \$ 0 \$ 0 \$ 0 \$ 0 \$ 0 \$ 0 \$ 0 \$ 0 \$ 0 \$ 0 \$ 0 \$ 0 \$ 0 \$ 24,784 \$ 24,784 Contrib. Value \$ \$ 36,540 | | | | | |
 | | | | | |
 | | | | |
 |
 | | | | | | | | | | | | | | | | | | | |
 | | | | | | | | | | | | | | | | | | | |
 | | | | | | | | | | | | |
| Sale #4
Category
RANGELAND
DRY CROPLAND
IRRIGATED CROP
HAYLAND
TAME PASTURE
RIVER BOTTOM
OTHER
STATE/FEDERAL LEASE
FARMSTEAD
TOTAL
LAND MIX ADJUSTMENT
Sale #4 Improvements | Sa
Aci | res
-
-
-
-
-
-
-
-
-
-
-
-
-
-
-
-
-
-
- | Value Per Acre \$ 0.00 \$ 0.00 \$ 0.00 \$ 0.00 \$ 0.00 \$ 0.00 \$ 0.00 \$ 0.00 \$ 0.00 \$ 0.00 \$ 0.00 \$ 0.00 \$ 0.00 \$ 24,784.00 Size | \$ 7,638 | Total \$ - \$ - \$ - \$ - \$ - \$ - \$ - \$ - \$ - \$ - \$ - \$ - \$ 143,747 Contrib. Value \$ \$ 56,250 \$ 0

 | Subject
Category
RANGELAND
DRY CROPLAND
IRRIGATED CROP
HAYLAND
TAME PASTURE
RIVER BOTTOM
OTHER
STATE/FEDERAL LEASE
FARMSTEAD
TOTAL
Subject Improvements
DWELLING
REMOVAL OF OLD BUILDINGS | Ad | | % Total 0.00% 0.00% 0.00% 0.00% 0.00% 0.00% 0.00% 0.00% 0.00% 0.00% 0.00% 0.00% 0.00% 0.00% 0.00% 0.00% 100.00% Size | Value Per Acre \$ 0.00 \$ 0.00 \$ 0.00 \$ 0.00 \$ 0.00 \$ 0.00 \$ 0.00 \$ 0.00 \$ 0.00 \$ 0.00 \$ 0.00 \$ 0.00 \$ 0.00 \$ 0.00 \$ - \$ 24,784.00 \$ 8,788.65 #/Unit */Unit | Total \$ 0 \$ 0 \$ 0 \$ 0 \$ 0 \$ 0 \$ 0 \$ 0 \$ 0 \$ 0 \$ 0 \$ 0 \$ 0 \$ 0 \$ 24,784 \$ 24,784 Contrib. Value \$ \$ 36,540 \$ (15,000) | | | | | |
 | | | | | |
 | | | | |
 |
 | | | | | | | | | | | | | | | | | | | |
 | | | | | | | | | | | | | | | | | | | |
 | | | | | | | | | | | | |
| Sale #4
Category
RANGELAND
DRY CROPLAND
IRRIGATED CROP
HAYLAND
TAME PASTURE
RIVER BOTTOM
OTHER
STATE/FEDERAL LEASE
FARMSTEAD
TOTAL
LAND MIX ADJUSTMENT
Sale #4 Improvements | Sa
Aci | res
-
-
-
-
-
-
-
-
-
-
-
-
-
-
-
-
-
-
- | Value Per Acre \$ 0.00 \$ 0.00 \$ 0.00 \$ 0.00 \$ 0.00 \$ 0.00 \$ 0.00 \$ 0.00 \$ 0.00 \$ 0.00 \$ 0.00 \$ 0.00 \$ 0.00 \$ 24,784.00 Size | \$ 7,638 | Total \$ - \$ - \$ - \$ - \$ - \$ - \$ - \$ - \$ - \$ - \$ 143,747 \$ 143,747 Contrib. Value \$ 56,250 \$ 0

 | Subject
Category
RANGELAND
DRY CROPLAND
IRRIGATED CROP
HAYLAND
TAME PASTURE
RIVER BOTTOM
OTHER
STATE/FEDERAL LEASE
FARMSTEAD
TOTAL
Subject Improvements
DWELLING
REMOVAL OF OLD BUILDINGS
0 | Ad | | % Total 0.00% 0.00% 0.00% 0.00% 0.00% 0.00% 0.00% 0.00% 0.00% 0.00% 0.00% 0.00% 0.00% 0.00% 0.00% 100.00% Size 812 1 | Value Per Acre \$ 0.00 \$ 0.00 \$ 0.00 \$ 0.00 \$ 0.00 \$ 0.00 \$ 0.00 \$ 0.00 \$ 0.00 \$ 0.00 \$ 0.00 \$ 0.00 \$ 24,784.00 \$ 8,788.65 \$ 45.00 (15,000.00) - | Total \$ 0 \$ 0 \$ 0 \$ 0 \$ 0 \$ 0 \$ 0 \$ 0 \$ 0 \$ 0 \$ 0 \$ 0 \$ 0 \$ 0 \$ 24,784 \$ 24,784 \$ 24,784 \$ 36,540 \$ 15,0000 \$ - | | | | | |
 | | | | | |
 | | | | |
 |
 | | | | | | | | | | | | | | | | | | | |
 | | | | | | | | | | | | | | | | | | | |
 | | | | | | | | | | | | |
| Sale #4
Category
RANGELAND
DRY CROPLAND
IRRIGATED CROP
HAYLAND
TAME PASTURE
RIVER BOTTOM
OTHER
STATE/FEDERAL LEASE
FARMSTEAD
TOTAL
LAND MIX ADJUSTMENT
Sale #4 Improvements | Sa
Aci | res
-
-
-
-
-
-
-
-
-
-
-
-
-
-
-
-
-
-
- | Value Per Acre \$ 0.00 \$ 0.00 \$ 0.00 \$ 0.00 \$ 0.00 \$ 0.00 \$ 0.00 \$ 0.00 \$ 0.00 \$ 0.00 \$ 0.00 \$ 0.00 \$ 0.00 \$ 24,784.00 Size | \$ 7,638 | Total \$ - \$ - \$ - \$ - \$ - \$ - \$ - \$ - \$ - \$ - \$ 143,747 \$ 143,747 Contrib. Value \$ 56,250 \$ 0 \$ 0

 | Subject
Category
RANGELAND
DRY CROPLAND
IRRIGATED CROP
HAYLAND
TAME PASTURE
RIVER BOTTOM
OTHER
STATE/FEDERAL LEASE
FARMSTEAD
TOTAL
Subject Improvements
DWELLING
REMOVAL OF OLD BUILDINGS
00 | Ad | | % Total 0.00% 0.00% 0.00% 0.00% 0.00% 0.00% 0.00% 100.00% 100.00% Size 812 1 - | Value Per Acre \$ 0.00 \$ 0.00 \$ 0.00 \$ 0.00 \$ 0.00 \$ 0.00 \$ 0.00 \$ 0.00 \$ 0.00 \$ 0.00 \$ 0.00 \$ 0.00 \$ 0.00 \$ 24,784.00 \$ 8,788.65 \$ 45.00 (15,000.00) - - - | Total \$ 0 \$ 0 \$ 0 \$ 0 \$ 0 \$ 0 \$ 0 \$ 0 \$ 0 \$ 0 \$ 0 \$ 0 \$ 0 \$ 0 \$ 24,784 \$ 24,784 \$ 24,784 \$ 36,540 \$ (15,000) \$ - \$ - | | | | | |
 | | | | | |
 | | | | |
 |
 | | | | | | | | | | | | | | | | | | | |
 | | | | | | | | | | | | | | | | | | | |
 | | | | | | | | | | | | |
| Sale #4
Category
RANGELAND
DRY CROPLAND
IRRIGATED CROP
HAYLAND
TAME PASTURE
RIVER BOTTOM
OTHER
STATE/FEDERAL LEASE
FARMSTEAD
TOTAL
LAND MIX ADJUSTMENT
Sale #4 Improvements | Sa
Aci | res
-
-
-
-
-
-
-
-
-
-
-
-
-
-
-
-
-
-
- | Value Per Acre \$ 0.00 \$ 0.00 \$ 0.00 \$ 0.00 \$ 0.00 \$ 0.00 \$ 0.00 \$ 0.00 \$ 0.00 \$ 0.00 \$ 0.00 \$ 0.00 \$ 0.00 \$ 24,784.00 Size | \$ 7,638
7,638
5
0
5
0
5
0
0.00
0.00
0.00
0.00
0.00
0.00 | Total \$ - \$ - \$ - \$ - \$ - \$ - \$ - \$ - \$ - \$ - \$ 143,747 \$ 143,747 \$ 56,250 \$ 0 \$ 56,250 \$ 0 \$ 56,250 \$ 0

 | Subject
Category
RANGELAND
DRY CROPLAND
IRRIGATED CROP
HAYLAND
TAME PASTURE
RIVER BOTTOM
OTHER
STATE/FEDERAL LEASE
FARMSTEAD
TOTAL
Subject Improvements
DWELLING
REMOVAL OF OLD BUILDINGS
00
00 | Ad | | % Total 0.00% 0.00% 0.00% 0.00% 0.00% 0.00% 0.00% 0.00% 0.00% 0.00% 0.00% 0.00% 0.00% 0.00% 100.00% Size 812 1 - - - | Value Per Acre \$ 0.00 \$ 0.00 \$ 0.00 \$ 0.00 \$ 0.00 \$ 0.00 \$ 0.00 \$ 0.00 \$ 0.00 \$ 0.00 \$ 0.00 \$ 0.00 \$ - \$ 24,784.00 \$ 8,788.65 \$ 45.00 (15,000.00) - - - - - - - | Total \$ 0 \$ 0 \$ 0 \$ 0 \$ 0 \$ 0 \$ 0 \$ 0 \$ 0 \$ 0 \$ 0 \$ 0 \$ 0 \$ 0 \$ 24,784 \$ 24,784 \$ 24,784 \$ 36,540 \$ - \$ - \$ - | | | | | |
 | | | | | |
 | | | | |
 |
 | | | | | | | | | | | | | | | | | | | |
 | | | | | | | | | | | | | | | | | | | |
 | | | | | | | | | | | | |
| Sale #4
Category
RANGELAND
DRY CROPLAND
IRRIGATED CROP
HAYLAND
TAME PASTURE
RIVER BOTTOM
OTHER
STATE/FEDERAL LEASE
FARMSTEAD
TOTAL
LAND MIX ADJUSTMENT
Sale #4 Improvements | Sa
Aci | res
-
-
-
-
-
-
-
-
-
-
-
-
-
-
-
-
-
-
- | Value Per Acre \$ 0.00 \$ 0.00 \$ 0.00 \$ 0.00 \$ 0.00 \$ 0.00 \$ 0.00 \$ 0.00 \$ 0.00 \$ 0.00 \$ 0.00 \$ 0.00 \$ 0.00 \$ 24,784.00 Size | \$ 7,638
7,638
5
5
5
0
0.00
0.00
0.00
0.00
0.00
0.00
0.00
0.00
0.00 | Total \$ - <tr td=""> <tr td=""> <tr td=""> </tr></tr></tr>

 | Subject Category RANGELAND DRY CROPLAND IRRIGATED CROP HAYLAND TAME PASTURE RIVER BOTTOM OTHER STATE/FEDERAL LEASE FARMSTEAD TOTAL Subject Improvements DWELLING REMOVAL OF OLD BUILDINGS 0 0 0 0 0 0 0 0 0 0 0 0 0 0 0 0 0 0 0 | Ad | | % Total 0.00% 0.00% 0.00% 0.00% 0.00% 0.00% 100.00% Size 812 1 - - - - - - - - - - - - - | Value Per Acre \$ 0.00 \$ 0.00 \$ 0.00 \$ 0.00 \$ 0.00 \$ 0.00 \$ 0.00 \$ 0.00 \$ 0.00 \$ 0.00 \$ 0.00 \$ 0.00 \$ 0.00 \$ 0.00 \$ 0.00 \$ 8,788.65 \$ \$ \$ 8,788.65 \$ \$ \$ \$ \$ \$ \$ \$ \$ \$ \$ \$ \$ \$ \$ \$ \$ \$ \$ \$ \$ \$ \$ \$ \$ \$ \$ \$ \$ \$ \$ | Total \$ 0 \$ 0 \$ 0 \$ 0 \$ 0 \$ 0 \$ 0 \$ 0 \$ 0 \$ 0 \$ 0 \$ 0 \$ 0 \$ 0 \$ 24,784 Contrib. Value \$ \$ 36,540 \$ - \$ - \$ - \$ - \$ - | | | | | |
 | | | | | |
 | | | | |
 |
 | | | | | | | | | | | | | | | | | | | |
 | | | | | | | | | | | | | | | | | | | |
 | | | | | | | | | | | | |
| | | | | |

 | | | | | | | | | | | |
 | | | | | |
 | | | | |
 |
 | | | | | | | | | | | | | | | | | | | |
 | | | | | | | | | | | | | | | | | | | |
 | | | | | | | | | | | | |
| | | | | |

 | | | | | | | | | | | |
 | | | | | |
 | | | | |
 |
 | | | | | | | | | | | | | | | | | | | |
 | | | | | | | | | | | | | | | | | | | |
 | | | | | | | | | | | | |
| | | | | |

 | | | | | | | | | | | |
 | | | | | |
 | | | | |
 |
 | | | | | | | | | | | | | | | | | | | |
 | | | | | | | | | | | | | | | | | | | |
 | | | | | | | | | | | | |
| Sale #4
Category
RANGELAND
DRY CROPLAND
IRRIGATED CROP
HAYLAND
TAME PASTURE
RIVER BOTTOM
OTHER
STATE/FEDERAL LEASE
FARMSTEAD
TOTAL
LAND MIX ADJUSTMENT
Sale #4 Improvements | Sa
Aci | res
-
-
-
-
-
-
-
5.8
5.80 | Value Per Acre \$ 0.00 \$ 0.00 \$ 0.00 \$ 0.00 \$ 0.00 \$ 0.00 \$ 0.00 \$ 0.00 \$ 0.00 \$ 0.00 \$ 0.00 \$ 0.00 \$ 0.00 \$ 24,784.00 Size | \$ 7,638
7,638
5
5
0
5
0
0.00
0.00
0.00
0.00
0.00
0.00
0.00
0.00
0.00
0.00
0.00
0.00
0.00
0.00
0.00
0.00
0.00
0.00
0.00
0.00
0.00
0.00
0.00
0.00
0.00
0.00
0.00
0.00
0.00
0.00
0.00
0.00
0.00
0.00
0.00
0.00
0.00
0.00
0.00
0.00
0.00
0.00
0.00
0.00
0.00
0.00
0.00
0.00
0.00
0.00
0.00
0.00
0.00
0.00
0.00
0.00
0.00
0.00
0.00
0.00
0.00
0.00
0.00
0.00
0.00
0.00
0.00
0.00
0.00
0.00
0.00
0.00
0.00
0.00
0.00
0.00
0.00
0.00
0.00
0.00
0.00
0.00
0.00
0.00
0.00
0.00
0.00
0.00
0.00
0.00
0.00
0.00
0.00
0.00
0.00
0.00
0.00
0.00
0.00
0.00
0.00
0.00
0.00
0.00
0.00
0.00
0.00
0.00
0.00
0.00
0.00
0.00
0.00
0.00
0.00
0.00
0.00
0.00
0.00
0.00
0.00
0.00
0.00
0.00
0.00
0.00
0.00
0.00
0.00
0.00
0.00
0.00
0.00
0.00
0.00
0.00
0.00
0.00
0.00
0.00
0.00
0.00
0.00
0.00
0.00
0.00
0.00
0.00
0.00
0.00
0.00
0.00
0.00
0.00
0.00
0.00
0.00
0.00
0.00
0.00
0.00
0.00
0.00
0.00
0.00
0.00
0.00
0.00
0.00
0.00
0.00
0.00
0.00
0.00
0.00
0.00
0.00
0.00
0.00
0.00
0.00
0.00
0.00
0.00
0.00
0.00
0.00
0.00
0.00
0.00
0.00
0.00
0.00
0.00
0.00
0.00
0.00
0.00
0.00
0.00
0.00
0.00
0.00
0.00
0.00
0.00
0.00
0.00
0.00
0.00
0.00
0.00
0.00
0.00
0.00
0.00
0.00
0.00
0.00
0.00
0.00
0.00
0.00
0.00
0.00
0.00
0.00
0.00
0.00
0.00
0.00
0.00
0.00
0.00
0.00
0.00
0.00
0.00
0.00
0.00
0.00
0.00
0.00
0.00
0.00
0.00
0.00
0.00
0.00
0.00
0.00
0.00
0.00
0.00
0.00
0.00
0.00
0.00
0.00
0.00
0.00
0.00
0.00
0.00
0.00
0.00
0.00
0.00
0.00
0.00
0.00
0.00
0.00
0.00
0.00
0.00
0.00
0.00
0.00
0.00
0.00
0.00
0.00
0.00
0.00
0.00
0.00
0.00
0.00
0.00
0.00
0.00
0.00
0.00
0.00
0.00
0.00
0.00
0.00
0.00
0.00
0.00
0.00
0.00
0.00
0.00
0.00
0.00
0.00
0.00
0.00
0.00
0.00
0.00
0.00
0.00
0.00
0.00
0.00
0.00
0.00
0.00
0.00
0.00
0.00
0.00
0.00
0.00
0.00
0.00
0.00
0.00
0.00
0.00
0.00
0.00 | Total \$ - \$ - \$ - \$ - \$ - \$ - \$ - \$ - \$ - \$ - \$ - \$ - \$ - \$ - \$ - \$ - \$ - \$ - \$ 143,747 Contrib. Value \$ \$ 56,250 \$ 0 \$ 0 \$ 0 \$ 0 \$ 0

 | Subject Category RANGELAND DRY CROPLAND IRRIGATED CROP HAYLAND TAME PASTURE RIVER BOTTOM OTHER STATE/FEDERAL LEASE FARMSTEAD TOTAL Subject Improvements DWELLING REMOVAL OF OLD BUILDINGS 0 0 0 0 0 0 0 0 0 0 0 0 0 0 0 0 0 0 0 | Ad | | % Total 0.00% 0.00% 0.00% 0.00% 0.00% 0.00% 100.00% 100.00% Size 812 1 - | Value Per Acre \$ 0.00 \$ 0.00 \$ 0.00 \$ 0.00 \$ 0.00 \$ 0.00 \$ 0.00 \$ 0.00 \$ 0.00 \$ 0.00 \$ 0.00 \$ 0.00 \$ 0.00 \$ 0.00 \$ 24,784.00 \$ 8,788.65 \$ 45.00 (15,000.00) - - - - - - - - - - - - - - - | Total \$ 0 \$ 0 \$ 0 \$ 0 \$ 0 \$ 0 \$ 0 \$ 0 \$ 0 \$ 0 \$ 0 \$ 0 \$ 0 \$ 0 \$ 0 \$ 24,784 Contrib. Value \$ \$ 36,540 \$ (15,000) \$ - \$ - \$ - \$ - \$ - \$ - \$ - | | | | | |
 | | | | | |
 | | | | |
 |
 | | | | | | | | | | | | | | | | | | | |
 | | | | | | | | | | | | | | | | | | | |
 | | | | | | | | | | | | |
| Sale #4
Category
RANGELAND
DRY CROPLAND
IRRIGATED CROP
HAYLAND
TAME PASTURE
RIVER BOTTOM
OTHER
STATE/FEDERAL LEASE
FARMSTEAD
TOTAL
LAND MIX ADJUSTMENT
Sale #4 Improvements | Sa
Aci | res
-
-
-
-
-
-
-
5.8
5.80 | Value Per Acre \$ 0.00 \$ 0.00 \$ 0.00 \$ 0.00 \$ 0.00 \$ 0.00 \$ 0.00 \$ 0.00 \$ 0.00 \$ 0.00 \$ 0.00 \$ 0.00 \$ 0.00 \$ 24,784.00 Size | \$ 7,638
7,638
5
5
0
5
0
0.00
0.00
0.00
0.00
0.00
0.00
0.00
0.00
0.00
0.00
0.00
0.00
0.00
0.00
0.00
0.00
0.00
0.00
0.00
0.00
0.00
0.00
0.00
0.00
0.00
0.00
0.00
0.00
0.00
0.00
0.00
0.00
0.00
0.00
0.00
0.00
0.00
0.00
0.00
0.00
0.00
0.00
0.00
0.00
0.00
0.00
0.00
0.00
0.00
0.00
0.00
0.00
0.00
0.00
0.00
0.00
0.00
0.00
0.00
0.00
0.00
0.00
0.00
0.00
0.00
0.00
0.00
0.00
0.00
0.00
0.00
0.00
0.00
0.00
0.00
0.00
0.00
0.00
0.00
0.00
0.00
0.00
0.00
0.00
0.00
0.00
0.00
0.00
0.00
0.00
0.00
0.00
0.00
0.00
0.00
0.00
0.00
0.00
0.00
0.00
0.00
0.00
0.00
0.00
0.00
0.00
0.00
0.00
0.00
0.00
0.00
0.00
0.00
0.00
0.00
0.00
0.00
0.00
0.00
0.00
0.00
0.00
0.00
0.00
0.00
0.00
0.00
0.00
0.00
0.00
0.00
0.00
0.00
0.00
0.00
0.00
0.00
0.00
0.00
0.00
0.00
0.00
0.00
0.00
0.00
0.00
0.00
0.00
0.00
0.00
0.00
0.00
0.00
0.00
0.00
0.00
0.00
0.00
0.00
0.00
0.00
0.00
0.00
0.00
0.00
0.00
0.00
0.00
0.00
0.00
0.00
0.00
0.00
0.00
0.00
0.00
0.00
0.00
0.00
0.00
0.00
0.00
0.00
0.00
0.00
0.00
0.00
0.00
0.00
0.00
0.00
0.00
0.00
0.00
0.00
0.00
0.00
0.00
0.00
0.00
0.00
0.00
0.00
0.00
0.00
0.00
0.00
0.00
0.00
0.00
0.00
0.00
0.00
0.00
0.00
0.00
0.00
0.00
0.00
0.00
0.00
0.00
0.00
0.00
0.00
0.00
0.00
0.00
0.00
0.00
0.00
0.00
0.00
0.00
0.00
0.00
0.00
0.00
0.00
0.00
0.00
0.00
0.00
0.00
0.00
0.00
0.00
0.00
0.00
0.00
0.00
0.00
0.00
0.00
0.00
0.00
0.00
0.00
0.00
0.00
0.00
0.00
0.00
0.00
0.00
0.00
0.00
0.00
0.00
0.00
0.00
0.00
0.00
0.00
0.00
0.00
0.00
0.00
0.00
0.00
0.00
0.00
0.00
0.00
0.00
0.00
0.00
0.00
0.00
0.00
0.00
0.00
0.00
0.00
0.00
0.00
0.00
0.00
0.00
0.00
0.00
0.00
0.00
0.00
0.00
0.00
0.00
0.00
0.00
0.00
0.00
0.00
0.00
0.00
0.00
0.00
0.00
0.00
0.00
0.00
0.00
0.00
0.00
0.00
0.00
0.00
0.00
0.00
0.00
0.00
0.00
0.00
0.00
0.00
0.00
0.00 | Total \$ - \$ - \$ - \$ - \$ - \$ - \$ - \$ - \$ - \$ - \$ - \$ - \$ - \$ - \$ - \$ - \$ - \$ - \$ 143,747 Contrib. Value \$ \$ 56,250 \$ 0 \$ 0 \$ 0 \$ 0 \$ 0

 | Subject Category RANGELAND DRY CROPLAND IRRIGATED CROP HAYLAND TAME PASTURE RIVER BOTTOM OTHER STATE/FEDERAL LEASE FARMSTEAD TOTAL Subject Improvements DWELLING REMOVAL OF OLD BUILDINGS 0 0 0 0 0 0 0 0 0 0 0 0 0 0 0 0 0 0 0 | Ad | | % Total 0.00% 0.00% 0.00% 0.00% 0.00% 0.00% 100.00% Size 812 1 - - - - - - - - - - - - - | Value Per Acre \$ 0.00 \$ 0.00 \$ 0.00 \$ 0.00 \$ 0.00 \$ 0.00 \$ 0.00 \$ 0.00 \$ 0.00 \$ 0.00 \$ 0.00 \$ 0.00 \$ 0.00 \$ 0.00 \$ 0.00 \$ 8,788.65 \$ \$ \$ 8,788.65 \$ \$ \$ \$ \$ \$ \$ \$ \$ \$ \$ \$ \$ \$ \$ \$ \$ \$ \$ \$ \$ \$ \$ \$ \$ \$ \$ \$ \$ \$ \$ | Total \$ 0 \$ 0 \$ 0 \$ 0 \$ 0 \$ 0 \$ 0 \$ 0 \$ 0 \$ 0 \$ 0 \$ 0 \$ 0 \$ 0 \$ 0 \$ 24,784 Contrib. Value \$ \$ 36,540 \$ - \$ - \$ - \$ - \$ - \$ - \$ - \$ - \$ - \$ - \$ - \$ - \$ - \$ - \$ - \$ - \$ - | | | | | |
 | | | | | |
 | | | | |
 |
 | | | | | | | | | | | | | | | | | | | |
 | | | | | | | | | | | | | | | | | | | |
 | | | | | | | | | | | | |
| Sale #4
Category
RANGELAND
DRY CROPLAND
IRRIGATED CROP
HAYLAND
TAME PASTURE
RIVER BOTTOM
OTHER
STATE/FEDERAL LEASE
FARMSTEAD
TOTAL
LAND MIX ADJUSTMENT
Sale #4 Improvements | Sa
Aci | res
-
-
-
-
-
-
-
5.8
5.80 | Value Per Acre \$ 0.00 \$ 0.00 \$ 0.00 \$ 0.00 \$ 0.00 \$ 0.00 \$ 0.00 \$ 0.00 \$ 0.00 \$ 0.00 \$ 0.00 \$ 0.00 \$ 0.00 \$ 24,784.00 Size | \$ 7,638
7,638
5
5
5
0
5
0
0.00
0.00
0.00
0.00
0.00
0.00
0.00
0.00
0.00
0.00
0.00
0.00
0.00
0.00
0.00
0.00
0.00
0.00
0.00
0.00
0.00
0.00
0.00
0.00
0.00
0.00
0.00
0.00
0.00
0.00
0.00
0.00
0.00
0.00
0.00
0.00
0.00
0.00
0.00
0.00
0.00
0.00
0.00
0.00
0.00
0.00
0.00
0.00
0.00
0.00
0.00
0.00
0.00
0.00
0.00
0.00
0.00
0.00
0.00
0.00
0.00
0.00
0.00
0.00
0.00
0.00
0.00
0.00
0.00
0.00
0.00
0.00
0.00
0.00
0.00
0.00
0.00
0.00
0.00
0.00
0.00
0.00
0.00
0.00
0.00
0.00
0.00
0.00
0.00
0.00
0.00
0.00
0.00
0.00
0.00
0.00
0.00
0.00
0.00
0.00
0.00
0.00
0.00
0.00
0.00
0.00
0.00
0.00
0.00
0.00
0.00
0.00
0.00
0.00
0.00
0.00
0.00
0.00
0.00
0.00
0.00
0.00
0.00
0.00
0.00
0.00
0.00
0.00
0.00
0.00
0.00
0.00
0.00
0.00
0.00
0.00
0.00
0.00
0.00
0.00
0.00
0.00
0.00
0.00
0.00
0.00
0.00
0.00
0.00
0.00
0.00
0.00
0.00
0.00
0.00
0.00
0.00
0.00
0.00
0.00
0.00
0.00
0.00
0.00
0.00
0.00
0.00
0.00
0.00
0.00
0.00
0.00
0.00
0.00
0.00
0.00
0.00
0.00
0.00
0.00
0.00
0.00
0.00
0.00
0.00
0.00
0.00
0.00
0.00
0.00
0.00
0.00
0.00
0.00
0.00
0.00
0.00
0.00
0.00
0.00
0.00
0.00
0.00
0.00
0.00
0.00
0.00
0.00
0.00
0.00
0.00
0.00
0.00
0.00
0.00
0.00
0.00
0.00
0.00
0.00
0.00
0.00
0.00
0.00
0.00
0.00
0.00
0.00
0.00
0.00
0.00
0.00
0.00
0.00
0.00
0.00
0.00
0.00
0.00
0.00
0.00
0.00
0.00
0.00
0.00
0.00
0.00
0.00
0.00
0.00
0.00
0.00
0.00
0.00
0.00
0.00
0.00
0.00
0.00
0.00
0.00
0.00
0.00
0.00
0.00
0.00
0.00
0.00
0.00
0.00
0.00
0.00
0.00
0.00
0.00
0.00
0.00
0.00
0.00
0.00
0.00
0.00
0.00
0.00
0.00
0.00
0.00
0.00
0.00
0.00
0.00
0.00
0.00
0.00
0.00
0.00
0.00
0.00
0.00
0.00
0.00
0.00
0.00
0.00
0.00
0.00
0.00
0.00
0.00
0.00
0.00
0.00
0.00
0.00
0.00
0.00
0.00
0.00
0.00
0.00
0.00
0.00
0.00
0.00
0.00
0.00
0.00
0.00
0.00
0.00
0.00
0.00
0.00
0.00
0.00
0. | Total \$ - <tr td=""> <tr td=""> <tr td=""> <tr <="" td=""><td>Subject Category RANGELAND DRY CROPLAND IRRIGATED CROP HAYLAND TAME PASTURE RIVER BOTTOM OTHER STATE/FEDERAL LEASE FARMSTEAD TOTAL Subject Improvements DWELLING REMOVAL OF OLD BUILDINGS 0 0 0 0 0 0 0 0 0 0 0 0 0 0 0 0 0 0 0</td><td>Ad</td><td></td><td>% Total 0.00% 0.00% 0.00% 0.00% 0.00% 0.00% 100.00% 100.00% Size 812 1 -</td><td>Value Per Acre \$ 0.00 \$ 0.00 \$ 0.00 \$ 0.00 \$ 0.00 \$ 0.00 \$ 0.00 \$ 0.00 \$ 0.00 \$ 0.00 \$ 0.00 \$ 0.00 \$ 0.00 \$ 0.00 \$ 24,784.00 \$ 8,788.65 \$ 45.00 (15,000.00) - - - - - - - - - - - - - - -</td><td>Total \$ 0 \$ 0 \$ 0 \$ 0 \$ 0 \$ 0 \$ 0 \$ 0 \$ 0 \$ 0 \$ 0 \$ 0 \$ 0 \$ 0 \$ 24,784 Contrib. Value \$ \$ 24,784 Contrib. Value \$ \$ - \$ - \$ - \$ - \$ - \$ - \$ - \$ - \$ - \$ - \$ - \$ - \$ - \$ - \$ - \$ - \$ -</td></tr><tr><td>Sale #4
Category
RANGELAND
DRY CROPLAND
IRRIGATED CROP
HAYLAND
TAME PASTURE
RIVER BOTTOM
OTHER
STATE/FEDERAL LEASE
FARMSTEAD
TOTAL
LAND MIX ADJUSTMENT
Sale #4 Improvements</td><td>Sa
Aci</td><td>res
-
-
-
-
-
-
-
5.8
5.80</td><td>Value Per Acre \$ 0.00 \$ 0.00 \$ 0.00 \$ 0.00 \$ 0.00 \$ 0.00 \$ 0.00 \$ 0.00 \$ 0.00 \$ 0.00 \$ 0.00 \$ 0.00 \$ 0.00 \$ 24,784.00 Size</td><td>\$
7,638
7,638
5
5
5
0
5
0
0.00
0.00
0.00
0.00
0.00
0.00
0.00
0.00
0.00
0.00
0.00
0.00
0.00
0.00
0.00
0.00
0.00
0.00
0.00
0.00
0.00
0.00
0.00
0.00
0.00
0.00
0.00
0.00
0.00
0.00
0.00
0.00
0.00
0.00
0.00
0.00
0.00
0.00
0.00
0.00
0.00
0.00
0.00
0.00
0.00
0.00
0.00
0.00
0.00
0.00
0.00
0.00
0.00
0.00
0.00
0.00
0.00
0.00
0.00
0.00
0.00
0.00
0.00
0.00
0.00
0.00
0.00
0.00
0.00
0.00
0.00
0.00
0.00
0.00
0.00
0.00
0.00
0.00
0.00
0.00
0.00
0.00
0.00
0.00
0.00
0.00
0.00
0.00
0.00
0.00
0.00
0.00
0.00
0.00
0.00
0.00
0.00
0.00
0.00
0.00
0.00
0.00
0.00
0.00
0.00
0.00
0.00
0.00
0.00
0.00
0.00
0.00
0.00
0.00
0.00
0.00
0.00
0.00
0.00
0.00
0.00
0.00
0.00
0.00
0.00
0.00
0.00
0.00
0.00
0.00
0.00
0.00
0.00
0.00
0.00
0.00
0.00
0.00
0.00
0.00
0.00
0.00
0.00
0.00
0.00
0.00
0.00
0.00
0.00
0.00
0.00
0.00
0.00
0.00
0.00
0.00
0.00
0.00
0.00
0.00
0.00
0.00
0.00
0.00
0.00
0.00
0.00
0.00
0.00
0.00
0.00
0.00
0.00
0.00
0.00
0.00
0.00
0.00
0.00
0.00
0.00
0.00
0.00
0.00
0.00
0.00
0.00
0.00
0.00
0.00
0.00
0.00
0.00
0.00
0.00
0.00
0.00
0.00
0.00
0.00
0.00
0.00
0.00
0.00
0.00
0.00
0.00
0.00
0.00
0.00
0.00
0.00
0.00
0.00
0.00
0.00
0.00
0.00
0.00
0.00
0.00
0.00
0.00
0.00
0.00
0.00
0.00
0.00
0.00
0.00
0.00
0.00
0.00
0.00
0.00
0.00
0.00
0.00
0.00
0.00
0.00
0.00
0.00
0.00
0.00
0.00
0.00
0.00
0.00
0.00
0.00
0.00
0.00
0.00
0.00
0.00
0.00
0.00
0.00
0.00
0.00
0.00
0.00
0.00
0.00
0.00
0.00
0.00
0.00
0.00
0.00
0.00
0.00
0.00
0.00
0.00
0.00
0.00
0.00
0.00
0.00
0.00
0.00
0.00
0.00
0.00
0.00
0.00
0.00
0.00
0.00
0.00
0.00
0.00
0.00
0.00
0.00
0.00
0.00
0.00
0.00
0.00
0.00
0.00
0.00
0.00
0.00
0.00
0.00
0.00
0.00
0.00
0.00
0.00
0.00
0.00
0.00
0.00
0.00
0.00
0.00
0.00
0.00
0.00
0.00
0.00
0.00
0.00
0.00
0.00
0.00
0.00
0.00
0.00
0.00
0.</td><td>Total \$ - <tr td=""> <tr td=""> \$</tr></tr></td><td>Subject Category RANGELAND DRY CROPLAND IRRIGATED CROP HAYLAND TAME PASTURE RIVER BOTTOM OTHER STATE/FEDERAL LEASE FARMSTEAD TOTAL Subject Improvements DWELLING REMOVAL OF OLD BUILDINGS 00 00 00 00 00 00 00 00 00 00 00 00 00</td><td>Ad</td><td></td><td>% Total 0.00% 0.00% 0.00% 0.00% 0.00% 0.00% 0.00% 0.00% 0.00% 0.00% 0.00% 0.00% 0.00% 100.00% 100.00% -</td><td>Value Per Acre \$ 0.00 \$ 0.00 \$ 0.00 \$ 0.00 \$ 0.00 \$ 0.00 \$ 0.00 \$ 0.00 \$ 0.00 \$ 0.00 \$ 0.00 \$ 0.00 \$ 24,784.00 \$ 8,788.65 \$ 45.00 (15,000.00) - - - - - - - - - - - - - - - - - - - - - - - - - - - - -</td><td>Total \$ 0 \$ 0 \$ 0 \$ 0 \$ 0 \$ 0 \$ 0 \$ 0 \$ 0 \$ 0 \$ 0 \$ 0 \$ 0 \$ 0 \$ 0 \$ 0 \$ 24,784 Contrib. Value \$ \$ 36,540 \$ - \$ - \$ - \$ - \$ - \$ - \$ - \$ - \$ - \$ - \$ - \$ - \$ - \$ - \$ - \$ - \$ - \$ - <tr table=""></tr></td></tr><tr><td>Sale #4
Category
RANGELAND
DRY CROPLAND
IRRIGATED CROP
HAYLAND
TAME PASTURE
RIVER BOTTOM
OTHER
STATE/FEDERAL LEASE
FARMSTEAD
TOTAL
LAND MIX ADJUSTMENT
Sale #4 Improvements</td><td>Sa
Aci</td><td>res
-
-
-
-
-
-
-
5.8
5.80</td><td>Value Per Acre \$ 0.00 \$ 0.00 \$ 0.00 \$ 0.00 \$ 0.00 \$ 0.00 \$ 0.00 \$ 0.00 \$ 0.00 \$ 0.00 \$ 0.00 \$ 0.00 \$ 0.00 \$ 24,784.00 Size</td><td>\$ 7,638
7,638
5
5
5
0
5
0
0
0
0
0
0
0
0
0
0
0
0
0</td><td>Total \$ - <tr td=""> <tr td=""> <tr td=""> <tr <="" td=""><td>Subject Category RANGELAND DRY CROPLAND IRRIGATED CROP HAYLAND TAME PASTURE RIVER BOTTOM OTHER STATE/FEDERAL LEASE FARMSTEAD TOTAL Subject Improvements DWELLING REMOVAL OF OLD BUILDINGS O O O O O O O O O O O O O O O O O O O</td><td>Ad</td><td></td><td>% Total 0.00% 0.00% 0.00% 0.00% 0.00% 0.00% 0.00% 0.00% 0.00% 0.00% 0.00% 0.00% 0.00% 0.00% 0.00% 100.00% 100.00% 0.00% 0.00% 100.00% 0.00%</td><td>Value Per Acre \$ 0.00 \$ 0.00 \$ 0.00 \$ 0.00 \$ 0.00 \$ 0.00 \$ 0.00 \$ 0.00 \$ 0.00 \$ 0.00 \$ 0.00 \$ 0.00 \$ 24,784.00 \$ 8,788.65 \$ 45.00 (15,000.00) - - - - - - - - - - - - - - - - - - - - - - - - - - - - - - - - - </td><td>Total \$ 0 \$ 0 \$ 0 \$ 0 \$ 0 \$ 0 \$ 0
\$ 0 \$ 0 \$ 0 \$ 0 \$ 0 \$ 0 \$ 0 \$ 0 \$ 0 \$ 0 \$ 0 \$ 24,784 Contrib. Value \$ \$ 36,540 \$ 15,000) \$ - \$ - \$ - \$ - \$ - \$ - \$ - \$ - \$ - \$ - \$ - \$ - \$</td></tr><tr><td>Sale #4
Category
RANGELAND
DRY CROPLAND
IRRIGATED CROP
HAYLAND
TAME PASTURE
RIVER BOTTOM
OTHER
STATE/FEDERAL LEASE
FARMSTEAD
TOTAL
LAND MIX ADJUSTMENT
Sale #4 Improvements</td><td>Sa
Aci</td><td>res
-
-
-
-
-
-
-
5.8
5.80</td><td>Value Per Acre \$ 0.00 \$ 0.00 \$ 0.00 \$ 0.00 \$ 0.00 \$ 0.00 \$ 0.00 \$ 0.00 \$ 0.00 \$ 0.00 \$ 0.00 \$ 0.00 \$ 0.00 \$ 24,784.00 Size</td><td>\$ 7,638
7,638
5
5
5
0
5
0
0
0
0
0
0
0
0
0
0
0
0
0</td><td>Total \$ - <tr td=""> <tr td=""> \$</tr></tr></td><td>Subject Category RANGELAND DRY CROPLAND IRRIGATED CROP HAYLAND TAME PASTURE RIVER BOTTOM OTHER STATE/FEDERAL LEASE FARMSTEAD TOTAL Subject Improvements DWELLING REMOVAL OF OLD BUILDINGS O O O O O O O O O O O O O O O O O O O</td><td>Ad</td><td></td><td>% Total 0.00% 0.00% 0.00% 0.00% 0.00% 0.00% 0.00% 0.00% 0.00% 0.00% 0.00% 0.00% 0.00% 0.00% 0.00% 100.00% 100.00% 100.00% - <tr tr=""></tr></td><td>Value Per Acre \$ 0.00 \$ 0.00 \$ 0.00 \$ 0.00 \$ 0.00 \$ 0.00 \$ 0.00 \$ 0.00 \$ 0.00 \$ 0.00 \$ 0.00 \$ 0.00 \$ 24,784.00 \$ 8,788.65 \$ 8,788.65 \$ - - - - - - - - - - - - - - - - - - - - - - - - - - - - - - - - - - - -</td><td>Total \$ 0 \$ 0 \$ 0 \$ 0 \$ 0 \$ 0 \$ 0 \$ 0 \$ 0 \$ 0 \$ 0 \$ 0 \$ 0 \$ 0 \$ 0 \$ 0 \$ 0 \$ 0 \$ 24,784 Contrib. Value \$ \$ 36,540 \$ 15,000) \$ - \$ - \$ - \$ - \$ - \$ - \$ - \$ - \$ - \$ - \$ - \$ - \$</td></tr><tr><td>Sale #4
Category
RANGELAND
DRY CROPLAND
IRRIGATED CROP
HAYLAND
TAME PASTURE
RIVER BOTTOM
OTHER
STATE/FEDERAL LEASE
FARMSTEAD
TOTAL
LAND MIX ADJUSTMENT
Sale #4 Improvements</td><td>Sa
Aci</td><td>res
-
-
-
-
-
-
-
5.8
5.80</td><td>Value Per Acre \$ 0.00 \$ 0.00 \$ 0.00 \$ 0.00 \$ 0.00 \$ 0.00 \$ 0.00 \$ 0.00 \$ 0.00 \$ 0.00 \$ 0.00 \$ 0.00 \$ 0.00 \$ 24,784.00 Size</td><td>\$ 7,638
7,638
5
5
5
0
5
0
0
0
0
0
0
0
0
0
0
0
0
0</td><td>Total \$ - <tr td=""> <tr td=""> \$</tr></tr></td><td>Subject Category RANGELAND DRY CROPLAND IRRIGATED CROP HAYLAND TAME PASTURE RIVER BOTTOM OTHER STATE/FEDERAL LEASE FARMSTEAD TOTAL Subject Improvements DWELLING REMOVAL OF OLD BUILDINGS O O O O O O O O O O O O O O O O O O O</td><td>Ad</td><td></td><td>% Total 0.00% 0.00% 0.00% 0.00% 0.00% 0.00% 0.00% 0.00% 0.00% 0.00% 0.00% 0.00% 0.00% 0.00% 0.00% 100.00% 100.00% 100.00% - <tr td="" ttable<=""></tr></td><td>Value Per Acre \$ 0.00 \$ 0.00 \$ 0.00 \$ 0.00 \$ 0.00 \$ 0.00 \$ 0.00 \$ 0.00 \$ 0.00 \$ 0.00 \$ 0.00 \$ 0.00 \$ 24,784.00 \$ 8,788.65 \$ 8,788.65 \$ - - - - - - - - - - - - - - - - - - - - - - - - - - - - - - - - - - - -</td><td>Total \$ 0 \$ 0 \$ 0 \$ 0 \$ 0 \$ 0 \$ 0 \$ 0 \$ 0 \$ 0 \$ 0 \$ 0 \$ 0 \$ 0 \$ 0 \$ 0 \$ 0 \$ 0 \$ 24,784 Contrib. Value \$ \$ 36,540 \$ 15,000) \$ - \$ - \$ - \$ - \$ - \$ - \$ - \$ - \$ - \$ - \$ - \$ - \$</td></tr><tr><td>Sale #4
Category
RANGELAND
DRY CROPLAND
IRRIGATED CROP
HAYLAND
TAME PASTURE
RIVER BOTTOM
OTHER
STATE/FEDERAL LEASE
FARMSTEAD
TOTAL
LAND MIX ADJUSTMENT
Sale #4 Improvements</td><td>Sa
Aci</td><td>res
-
-
-
-
-
-
-
5.8
5.80</td><td>Value Per Acre \$ 0.00 \$ 0.00 \$ 0.00 \$ 0.00 \$ 0.00 \$ 0.00 \$ 0.00 \$ 0.00 \$ 0.00 \$ 0.00 \$ 0.00 \$ 0.00 \$ 0.00 \$ 24,784.00 Size</td><td>\$ 7,638
7,638
5
5
5
0
5
0
0
0
0
0
0
0
0
0
0
0
0
0</td><td>Total \$ - \$
 - \$ - <tr td=""> <tr td=""> \$</tr></tr></td><td>Subject Category RANGELAND DRY CROPLAND IRRIGATED CROP HAYLAND TAME PASTURE RIVER BOTTOM OTHER STATE/FEDERAL LEASE FARMSTEAD TOTAL Subject Improvements DWELLING REMOVAL OF OLD BUILDINGS O O O O O O O O O O O O O O O O O O O</td><td>Ad</td><td></td><td>% Total 0.00% 0.00% 0.00% 0.00% 0.00% 0.00% 0.00% 0.00% 0.00% 0.00% 0.00% 0.00% 0.00% 0.00% 0.00% 100.00% 100.00% 100.00% - <tr td="" ttable<=""></tr></td><td>Value Per Acre \$ 0.00 \$ 0.00 \$ 0.00 \$ 0.00 \$ 0.00 \$ 0.00 \$ 0.00 \$ 0.00 \$ 0.00 \$ 0.00 \$ 0.00 \$ 0.00 \$ 24,784.00 \$ 8,788.65 \$ 8,788.65 \$ - - - - - - - - - - - - - - - - - - - - - - - - - - - - - - - - - - - -</td><td>Total \$ 0 \$ 0 \$ 0 \$ 0 \$ 0 \$ 0 \$ 0 \$ 0 \$ 0 \$ 0 \$ 0 \$ 0 \$ 0 \$ 0 \$ 0 \$ 0 \$ 0 \$ 0 \$ 24,784 Contrib. Value \$ \$ 36,540 \$ 15,000) \$ - \$ - \$ - \$ - \$ - \$ - \$ - \$ - \$ - \$ - \$ - \$ - \$</td></tr></tr></tr></tr></td></tr></tr></tr></tr> | Subject Category RANGELAND DRY CROPLAND IRRIGATED CROP HAYLAND TAME PASTURE RIVER BOTTOM OTHER STATE/FEDERAL LEASE FARMSTEAD TOTAL Subject Improvements DWELLING REMOVAL OF OLD BUILDINGS 0 0 0 0 0 0 0 0 0 0 0 0 0 0 0 0 0 0 0 | Ad | | % Total 0.00% 0.00% 0.00% 0.00% 0.00% 0.00% 100.00% 100.00% Size 812 1 - | Value Per Acre \$ 0.00 \$ 0.00 \$ 0.00 \$ 0.00 \$ 0.00 \$ 0.00 \$ 0.00 \$ 0.00 \$ 0.00 \$ 0.00 \$ 0.00 \$ 0.00 \$ 0.00 \$ 0.00 \$ 24,784.00 \$ 8,788.65 \$ 45.00 (15,000.00) - - - - - - - - - - - - - - - | Total \$ 0 \$ 0 \$ 0 \$ 0 \$ 0 \$ 0 \$ 0 \$ 0 \$ 0 \$ 0 \$ 0 \$ 0 \$ 0 \$ 0 \$ 24,784 Contrib. Value \$ \$ 24,784 Contrib. Value \$ \$ - \$ - \$ - \$ - \$ - \$ - \$ - \$ - \$ - \$ - \$ - \$ - \$ - \$ - \$ - \$ - \$ - | Sale #4
Category
RANGELAND
DRY CROPLAND
IRRIGATED CROP
HAYLAND
TAME PASTURE
RIVER BOTTOM
OTHER
STATE/FEDERAL LEASE
FARMSTEAD
TOTAL
LAND MIX ADJUSTMENT
Sale #4 Improvements | Sa
Aci | res
-
-
-
-
-
-
-
5.8
5.80 | Value Per Acre \$ 0.00 \$ 0.00 \$ 0.00 \$ 0.00 \$ 0.00 \$ 0.00 \$ 0.00 \$ 0.00 \$ 0.00 \$ 0.00 \$ 0.00 \$ 0.00 \$ 0.00 \$ 24,784.00 Size | \$
7,638
7,638
5
5
5
0
5
0
0.00
0.00
0.00
0.00
0.00
0.00
0.00
0.00
0.00
0.00
0.00
0.00
0.00
0.00
0.00
0.00
0.00
0.00
0.00
0.00
0.00
0.00
0.00
0.00
0.00
0.00
0.00
0.00
0.00
0.00
0.00
0.00
0.00
0.00
0.00
0.00
0.00
0.00
0.00
0.00
0.00
0.00
0.00
0.00
0.00
0.00
0.00
0.00
0.00
0.00
0.00
0.00
0.00
0.00
0.00
0.00
0.00
0.00
0.00
0.00
0.00
0.00
0.00
0.00
0.00
0.00
0.00
0.00
0.00
0.00
0.00
0.00
0.00
0.00
0.00
0.00
0.00
0.00
0.00
0.00
0.00
0.00
0.00
0.00
0.00
0.00
0.00
0.00
0.00
0.00
0.00
0.00
0.00
0.00
0.00
0.00
0.00
0.00
0.00
0.00
0.00
0.00
0.00
0.00
0.00
0.00
0.00
0.00
0.00
0.00
0.00
0.00
0.00
0.00
0.00
0.00
0.00
0.00
0.00
0.00
0.00
0.00
0.00
0.00
0.00
0.00
0.00
0.00
0.00
0.00
0.00
0.00
0.00
0.00
0.00
0.00
0.00
0.00
0.00
0.00
0.00
0.00
0.00
0.00
0.00
0.00
0.00
0.00
0.00
0.00
0.00
0.00
0.00
0.00
0.00
0.00
0.00
0.00
0.00
0.00
0.00
0.00
0.00
0.00
0.00
0.00
0.00
0.00
0.00
0.00
0.00
0.00
0.00
0.00
0.00
0.00
0.00
0.00
0.00
0.00
0.00
0.00
0.00
0.00
0.00
0.00
0.00
0.00
0.00
0.00
0.00
0.00
0.00
0.00
0.00
0.00
0.00
0.00
0.00
0.00
0.00
0.00
0.00
0.00
0.00
0.00
0.00
0.00
0.00
0.00
0.00
0.00
0.00
0.00
0.00
0.00
0.00
0.00
0.00
0.00
0.00
0.00
0.00
0.00
0.00
0.00
0.00
0.00
0.00
0.00
0.00
0.00
0.00
0.00
0.00
0.00
0.00
0.00
0.00
0.00
0.00
0.00
0.00
0.00
0.00
0.00
0.00
0.00
0.00
0.00
0.00
0.00
0.00
0.00
0.00
0.00
0.00
0.00
0.00
0.00
0.00
0.00
0.00
0.00
0.00
0.00
0.00
0.00
0.00
0.00
0.00
0.00
0.00
0.00
0.00
0.00
0.00
0.00
0.00
0.00
0.00
0.00
0.00
0.00
0.00
0.00
0.00
0.00
0.00
0.00
0.00
0.00
0.00
0.00
0.00
0.00
0.00
0.00
0.00
0.00
0.00
0.00
0.00
0.00
0.00
0.00
0.00
0.00
0.00
0.00
0.00
0.00
0.00
0.00
0.00
0.00
0.00
0.00
0.00
0.00
0.00
0.00
0.00
0.00
0.00
0.00
0.00
0.00
0.00
0.00
0.00
0.00
0.00
0.00
0.00
0. | Total \$ - <tr td=""> <tr td=""> \$</tr></tr> | Subject Category RANGELAND DRY CROPLAND IRRIGATED CROP HAYLAND TAME PASTURE RIVER BOTTOM OTHER STATE/FEDERAL LEASE FARMSTEAD TOTAL Subject Improvements DWELLING REMOVAL OF OLD BUILDINGS 00 00 00 00 00 00 00 00 00 00 00 00 00 | Ad | | % Total 0.00% 0.00% 0.00% 0.00% 0.00% 0.00% 0.00% 0.00% 0.00% 0.00% 0.00% 0.00% 0.00% 100.00% 100.00% - | Value Per Acre \$ 0.00 \$ 0.00 \$ 0.00 \$ 0.00 \$ 0.00 \$ 0.00 \$ 0.00 \$ 0.00 \$ 0.00 \$ 0.00 \$ 0.00 \$ 0.00 \$ 24,784.00 \$ 8,788.65 \$ 45.00 (15,000.00) - - - - - - - - - - - - - - - - - - - - - - - - - - - - - | Total \$ 0 \$ 0 \$ 0 \$ 0 \$ 0 \$ 0 \$ 0 \$ 0 \$ 0 \$ 0 \$ 0 \$ 0 \$ 0 \$ 0 \$ 0 \$ 0 \$ 24,784 Contrib. Value \$ \$ 36,540 \$ - \$ - \$ - \$ - \$ - \$ - \$ - \$ - \$ - \$ - \$ - \$ - \$ - \$ - \$ - \$ - \$ - \$ - <tr table=""></tr>

 | Sale #4
Category
RANGELAND
DRY CROPLAND
IRRIGATED CROP
HAYLAND
TAME PASTURE
RIVER BOTTOM
OTHER
STATE/FEDERAL LEASE
FARMSTEAD
TOTAL
LAND MIX ADJUSTMENT
Sale #4 Improvements | Sa
Aci | res
-
-
-
-
-
-
-
5.8
5.80 | Value Per Acre \$ 0.00 \$ 0.00 \$ 0.00 \$ 0.00 \$ 0.00 \$ 0.00 \$ 0.00 \$ 0.00 \$ 0.00 \$ 0.00 \$ 0.00 \$ 0.00 \$ 0.00 \$ 24,784.00 Size | \$ 7,638
7,638
5
5
5
0
5
0
0
0
0
0
0
0
0
0
0
0
0
0 | Total \$ - <tr td=""> <tr td=""> <tr td=""> <tr <="" td=""><td>Subject Category RANGELAND DRY CROPLAND IRRIGATED CROP HAYLAND TAME PASTURE RIVER BOTTOM OTHER STATE/FEDERAL LEASE FARMSTEAD TOTAL Subject Improvements DWELLING REMOVAL OF OLD BUILDINGS O O O O O O O O O O O O O O O O O O O</td><td>Ad</td><td></td><td>% Total 0.00% 0.00% 0.00% 0.00% 0.00% 0.00% 0.00% 0.00% 0.00% 0.00% 0.00% 0.00% 0.00% 0.00% 0.00% 100.00% 100.00% 0.00% 0.00% 100.00% 0.00%</td><td>Value Per Acre \$ 0.00 \$ 0.00 \$ 0.00 \$ 0.00 \$ 0.00 \$ 0.00 \$ 0.00 \$ 0.00 \$ 0.00 \$ 0.00 \$ 0.00 \$ 0.00 \$ 24,784.00 \$ 8,788.65 \$ 45.00 (15,000.00) - - - - - - - - - - - - - - - - - - - - - - - - - - - - - - - - - </td><td>Total \$ 0 \$ 0 \$ 0 \$ 0 \$ 0 \$ 0 \$ 0 \$ 0 \$ 0 \$ 0 \$ 0 \$ 0 \$ 0 \$ 0 \$ 0 \$ 0 \$ 0 \$ 0 \$ 24,784 Contrib. Value \$ \$ 36,540 \$ 15,000) \$ - \$ - \$ - \$ - \$ - \$ - \$ - \$ - \$ - \$ - \$ - \$ - \$</td></tr><tr><td>Sale #4
Category
RANGELAND
DRY CROPLAND
IRRIGATED CROP
HAYLAND
TAME PASTURE
RIVER BOTTOM
OTHER
STATE/FEDERAL LEASE
FARMSTEAD
TOTAL
LAND MIX ADJUSTMENT
Sale #4 Improvements</td><td>Sa
Aci</td><td>res
-
-
-
-
-
-
-
5.8
5.80</td><td>Value Per Acre \$ 0.00 \$ 0.00 \$ 0.00 \$ 0.00 \$ 0.00 \$ 0.00 \$ 0.00 \$ 0.00 \$ 0.00 \$ 0.00 \$ 0.00 \$ 0.00 \$ 0.00 \$ 24,784.00 Size</td><td>\$ 7,638
7,638
5
5
5
0
5
0
0
0
0
0
0
0
0
0
0
0
0
0</td><td>Total \$ - <tr td=""> <tr td=""> \$</tr></tr></td><td>Subject Category RANGELAND DRY CROPLAND IRRIGATED CROP HAYLAND TAME PASTURE RIVER BOTTOM OTHER STATE/FEDERAL LEASE FARMSTEAD TOTAL Subject Improvements DWELLING REMOVAL OF OLD BUILDINGS O O O O O O O O O O O O O O O O O O O</td><td>Ad</td><td></td><td>% Total 0.00% 0.00% 0.00% 0.00% 0.00% 0.00% 0.00% 0.00% 0.00% 0.00% 0.00% 0.00% 0.00% 0.00% 0.00% 100.00% 100.00% 100.00% - <tr tr=""></tr></td><td>Value Per Acre \$ 0.00 \$ 0.00 \$ 0.00 \$ 0.00 \$ 0.00 \$ 0.00 \$ 0.00 \$ 0.00 \$
 0.00 \$ 0.00 \$ 0.00 \$ 0.00 \$ 24,784.00 \$ 8,788.65 \$ 8,788.65 \$ - - - - - - - - - - - - - - - - - - - - - - - - - - - - - - - - - - - -</td><td>Total \$ 0 \$ 0 \$ 0 \$ 0 \$ 0 \$ 0 \$ 0 \$ 0 \$ 0 \$ 0 \$ 0 \$ 0 \$ 0 \$ 0 \$ 0 \$ 0 \$ 0 \$ 0 \$ 24,784 Contrib. Value \$ \$ 36,540 \$ 15,000) \$ - \$ - \$ - \$ - \$ - \$ - \$ - \$ - \$ - \$ - \$ - \$ - \$</td></tr><tr><td>Sale #4
Category
RANGELAND
DRY CROPLAND
IRRIGATED CROP
HAYLAND
TAME PASTURE
RIVER BOTTOM
OTHER
STATE/FEDERAL LEASE
FARMSTEAD
TOTAL
LAND MIX ADJUSTMENT
Sale #4 Improvements</td><td>Sa
Aci</td><td>res
-
-
-
-
-
-
-
5.8
5.80</td><td>Value Per Acre \$ 0.00 \$ 0.00 \$ 0.00 \$ 0.00 \$ 0.00 \$ 0.00 \$ 0.00 \$ 0.00 \$ 0.00 \$ 0.00 \$ 0.00 \$ 0.00 \$ 0.00 \$ 24,784.00 Size</td><td>\$ 7,638
7,638
5
5
5
0
5
0
0
0
0
0
0
0
0
0
0
0
0
0</td><td>Total \$ - <tr td=""> <tr td=""> \$</tr></tr></td><td>Subject Category RANGELAND DRY CROPLAND IRRIGATED CROP HAYLAND TAME PASTURE RIVER BOTTOM OTHER STATE/FEDERAL LEASE FARMSTEAD TOTAL Subject Improvements DWELLING REMOVAL OF OLD BUILDINGS O O O O O O O O O O O O O O O O O O O</td><td>Ad</td><td></td><td>% Total 0.00% 0.00% 0.00% 0.00% 0.00% 0.00% 0.00% 0.00% 0.00% 0.00% 0.00% 0.00% 0.00% 0.00% 0.00% 100.00% 100.00% 100.00% - <tr td="" ttable<=""></tr></td><td>Value Per Acre \$ 0.00 \$ 0.00 \$ 0.00 \$ 0.00 \$ 0.00 \$ 0.00 \$ 0.00 \$ 0.00 \$ 0.00 \$ 0.00 \$ 0.00 \$ 0.00 \$ 24,784.00 \$ 8,788.65 \$ 8,788.65 \$ - - - - - - - - - - - - - - - - - - - - - - - - - - - - - - - - - - - -</td><td>Total \$ 0 \$ 0 \$ 0 \$ 0 \$ 0 \$ 0 \$ 0 \$ 0 \$ 0 \$ 0 \$ 0 \$ 0 \$ 0 \$ 0 \$ 0 \$ 0 \$ 0 \$ 0 \$ 24,784 Contrib. Value \$ \$ 36,540 \$ 15,000) \$ - \$ - \$ - \$ - \$ - \$ - \$ - \$ - \$ - \$ - \$ - \$ - \$</td></tr><tr><td>Sale #4
Category
RANGELAND
DRY CROPLAND
IRRIGATED CROP
HAYLAND
TAME PASTURE
RIVER BOTTOM
OTHER
STATE/FEDERAL LEASE
FARMSTEAD
TOTAL
LAND MIX ADJUSTMENT
Sale #4 Improvements</td><td>Sa
Aci</td><td>res
-
-
-
-
-
-
-
5.8
5.80</td><td>Value Per Acre \$ 0.00 \$ 0.00 \$ 0.00 \$ 0.00 \$ 0.00 \$ 0.00 \$ 0.00 \$ 0.00 \$ 0.00 \$ 0.00 \$ 0.00 \$ 0.00 \$ 0.00 \$ 24,784.00 Size</td><td>\$ 7,638
7,638
5
5
5
0
5
0
0
0
0
0
0
0
0
0
0
0
0
0</td><td>Total \$ - <tr td=""> <tr td=""> \$</tr></tr></td><td>Subject Category RANGELAND DRY CROPLAND IRRIGATED CROP HAYLAND TAME PASTURE RIVER BOTTOM OTHER STATE/FEDERAL LEASE FARMSTEAD TOTAL Subject Improvements DWELLING REMOVAL OF OLD BUILDINGS O O O O O O O O O O O O O O O O O O O</td><td>Ad</td><td></td><td>% Total 0.00% 0.00% 0.00% 0.00% 0.00% 0.00% 0.00% 0.00% 0.00% 0.00% 0.00% 0.00% 0.00% 0.00% 0.00% 100.00% 100.00% 100.00% - <tr td="" ttable<=""></tr></td><td>Value Per Acre \$ 0.00 \$ 0.00 \$ 0.00 \$ 0.00 \$ 0.00 \$ 0.00 \$ 0.00 \$ 0.00 \$ 0.00 \$ 0.00 \$ 0.00 \$ 0.00 \$ 24,784.00 \$ 8,788.65 \$ 8,788.65 \$ - - - - - - - - - - - - - - - - - - - - - - - - - - - - - - - - - - - -</td><td>Total \$ 0 \$ 0 \$ 0 \$ 0 \$ 0 \$ 0 \$ 0 \$ 0 \$ 0 \$ 0 \$ 0 \$ 0 \$ 0 \$ 0 \$ 0 \$ 0 \$ 0 \$ 0 \$ 24,784 Contrib. Value \$ \$ 36,540 \$ 15,000) \$ - \$ - \$ - \$ - \$ - \$ - \$ - \$ - \$ - \$ - \$ - \$ - \$</td></tr></tr></tr></tr> | Subject Category
RANGELAND DRY CROPLAND IRRIGATED CROP HAYLAND TAME PASTURE RIVER BOTTOM OTHER STATE/FEDERAL LEASE FARMSTEAD TOTAL Subject Improvements DWELLING REMOVAL OF OLD BUILDINGS O O O O O O O O O O O O O O O O O O O | Ad | | % Total 0.00% 0.00% 0.00% 0.00% 0.00% 0.00% 0.00% 0.00% 0.00% 0.00% 0.00% 0.00% 0.00% 0.00% 0.00% 100.00% 100.00% 0.00% 0.00% 100.00% 0.00% | Value Per Acre \$ 0.00 \$ 0.00 \$ 0.00 \$ 0.00 \$ 0.00 \$ 0.00 \$ 0.00 \$ 0.00 \$ 0.00 \$ 0.00 \$ 0.00 \$ 0.00 \$ 24,784.00 \$ 8,788.65 \$ 45.00 (15,000.00) - - - - - - - - - - - - - - - - - - - - - - - - - - - - - - - - - | Total \$ 0 \$ 0 \$ 0 \$ 0 \$ 0 \$ 0 \$ 0 \$ 0 \$ 0 \$ 0 \$ 0 \$ 0 \$ 0 \$ 0 \$ 0 \$ 0 \$ 0 \$ 0 \$ 24,784 Contrib. Value \$ \$ 36,540 \$ 15,000) \$ - \$ - \$ - \$ - \$ - \$ - \$ - \$ - \$ - \$ - \$ - \$ - \$ | Sale #4
Category
RANGELAND
DRY CROPLAND
IRRIGATED CROP
HAYLAND
TAME PASTURE
RIVER BOTTOM
OTHER
STATE/FEDERAL LEASE
FARMSTEAD
TOTAL
LAND MIX ADJUSTMENT
Sale #4 Improvements | Sa
Aci | res
-
-
-
-
-
-
-
5.8
5.80 | Value Per Acre \$ 0.00 \$ 0.00 \$ 0.00 \$ 0.00 \$ 0.00 \$ 0.00 \$ 0.00 \$ 0.00 \$ 0.00 \$ 0.00 \$ 0.00 \$ 0.00 \$ 0.00 \$ 24,784.00 Size | \$ 7,638
7,638
5
5
5
0
5
0
0
0
0
0
0
0
0
0
0
0
0
0 | Total \$ - <tr td=""> <tr td=""> \$</tr></tr> | Subject Category RANGELAND DRY CROPLAND IRRIGATED CROP HAYLAND TAME PASTURE RIVER BOTTOM OTHER STATE/FEDERAL LEASE FARMSTEAD TOTAL Subject Improvements DWELLING REMOVAL OF OLD BUILDINGS O O O O O O O O O O O O O O O O O O O | Ad | | % Total 0.00% 0.00% 0.00% 0.00% 0.00% 0.00% 0.00% 0.00% 0.00% 0.00% 0.00% 0.00% 0.00% 0.00% 0.00% 100.00% 100.00% 100.00% - <tr tr=""></tr> | Value Per Acre \$ 0.00 \$ 0.00 \$ 0.00 \$ 0.00 \$ 0.00 \$ 0.00 \$ 0.00 \$ 0.00 \$ 0.00 \$ 0.00 \$ 0.00 \$ 0.00 \$ 24,784.00 \$ 8,788.65 \$ 8,788.65 \$ - - - - - - - - - - - - - - - - - - - - - - - - - - - - - - - - - - - - | Total \$ 0 \$ 0 \$ 0 \$ 0 \$ 0 \$ 0 \$ 0 \$ 0 \$ 0 \$ 0 \$ 0 \$ 0 \$ 0 \$ 0 \$ 0 \$ 0 \$ 0 \$ 0 \$ 24,784 Contrib. Value \$ \$ 36,540 \$ 15,000) \$ - \$ - \$ - \$ - \$ - \$ - \$ - \$ - \$ - \$ - \$ - \$ - \$ | Sale #4
Category
RANGELAND
DRY CROPLAND
IRRIGATED CROP
HAYLAND
TAME PASTURE
RIVER BOTTOM
OTHER
STATE/FEDERAL LEASE
FARMSTEAD
TOTAL
LAND MIX ADJUSTMENT
Sale #4 Improvements | Sa
Aci | res
-
-
-
-
-
-
-
5.8
5.80 | Value Per Acre \$ 0.00 \$ 0.00 \$ 0.00 \$ 0.00 \$ 0.00 \$ 0.00 \$ 0.00 \$ 0.00 \$ 0.00 \$ 0.00 \$ 0.00 \$ 0.00 \$ 0.00 \$ 24,784.00 Size | \$ 7,638
7,638
5
5
5
0
5
0
0
0
0
0
0
0
0
0
0
0
0
0 | Total \$ - \$ - \$ - \$
 - \$ - <tr td=""> <tr td=""> \$</tr></tr> | Subject Category RANGELAND DRY CROPLAND IRRIGATED CROP HAYLAND TAME PASTURE RIVER BOTTOM OTHER STATE/FEDERAL LEASE FARMSTEAD TOTAL Subject Improvements DWELLING REMOVAL OF OLD BUILDINGS O O O O O O O O O O O O O O O O O O O | Ad | | % Total 0.00% 0.00% 0.00% 0.00% 0.00% 0.00% 0.00% 0.00% 0.00% 0.00% 0.00% 0.00% 0.00% 0.00% 0.00% 100.00% 100.00% 100.00% - <tr td="" ttable<=""></tr> | Value Per Acre \$ 0.00 \$ 0.00 \$ 0.00 \$ 0.00 \$ 0.00 \$ 0.00 \$ 0.00 \$ 0.00 \$ 0.00 \$ 0.00 \$ 0.00 \$ 0.00 \$ 24,784.00 \$ 8,788.65 \$ 8,788.65 \$ - - - - - - - - - - - - - - - - - - - - - - - - - - - - - - - - - - - - | Total \$ 0 \$ 0 \$ 0 \$ 0 \$ 0 \$ 0 \$ 0 \$ 0 \$ 0 \$ 0 \$ 0 \$ 0 \$ 0 \$ 0 \$ 0 \$ 0 \$ 0 \$ 0 \$ 24,784 Contrib. Value \$ \$ 36,540 \$ 15,000) \$ - \$ - \$ - \$ - \$ - \$ - \$ - \$ - \$ - \$ - \$ - \$ - \$ | Sale #4
Category
RANGELAND
DRY CROPLAND
IRRIGATED CROP
HAYLAND
TAME PASTURE
RIVER BOTTOM
OTHER
STATE/FEDERAL LEASE
FARMSTEAD
TOTAL
LAND MIX ADJUSTMENT
Sale #4 Improvements | Sa
Aci | res
-
-
-
-
-
-
-
5.8
5.80 | Value Per Acre \$ 0.00 \$ 0.00 \$ 0.00 \$ 0.00 \$ 0.00 \$ 0.00 \$ 0.00 \$ 0.00 \$ 0.00 \$ 0.00 \$ 0.00 \$ 0.00 \$ 0.00 \$ 24,784.00 Size | \$ 7,638
7,638
5
5
5
0
5
0
0
0
0
0
0
0
0
0
0
0
0
0 | Total \$ - <tr td=""> <tr td=""> \$</tr></tr> | Subject Category RANGELAND DRY CROPLAND IRRIGATED CROP HAYLAND TAME PASTURE RIVER BOTTOM OTHER STATE/FEDERAL LEASE FARMSTEAD TOTAL Subject Improvements DWELLING REMOVAL OF OLD BUILDINGS O O O O O O O O O O O O O O O O O O O | Ad | | % Total 0.00% 0.00% 0.00% 0.00% 0.00% 0.00% 0.00% 0.00% 0.00% 0.00% 0.00% 0.00% 0.00% 0.00% 0.00% 100.00% 100.00% 100.00% - <tr td="" ttable<=""></tr> | Value Per Acre \$ 0.00 \$ 0.00 \$ 0.00 \$ 0.00 \$ 0.00 \$ 0.00 \$ 0.00 \$ 0.00 \$ 0.00 \$ 0.00 \$ 0.00 \$ 0.00 \$ 24,784.00 \$ 8,788.65 \$ 8,788.65 \$ - - - - - - - - - - - - - - - - - - - - - - - - - - - - - - - - - - - - | Total \$ 0 \$ 0 \$ 0 \$ 0 \$ 0 \$ 0 \$ 0 \$ 0 \$ 0 \$ 0 \$ 0 \$ 0 \$ 0 \$ 0 \$ 0 \$ 0 \$ 0 \$ 0 \$ 24,784 Contrib. Value \$ \$ 36,540 \$ 15,000) \$ - \$ - \$ - \$ - \$ - \$ - \$ - \$ - \$ - \$ - \$ - \$ - \$ |
| Subject Category RANGELAND DRY CROPLAND IRRIGATED CROP HAYLAND TAME PASTURE RIVER BOTTOM OTHER STATE/FEDERAL LEASE FARMSTEAD TOTAL Subject Improvements DWELLING REMOVAL OF OLD BUILDINGS 0 0 0 0 0 0 0 0 0 0 0 0 0 0 0 0 0 0 0 | Ad | | % Total 0.00% 0.00% 0.00% 0.00% 0.00% 0.00% 100.00% 100.00% Size 812 1 - | Value Per Acre \$ 0.00 \$ 0.00 \$ 0.00 \$ 0.00 \$ 0.00 \$ 0.00 \$ 0.00 \$ 0.00 \$ 0.00 \$ 0.00 \$ 0.00 \$ 0.00 \$ 0.00 \$ 0.00 \$ 24,784.00 \$ 8,788.65 \$ 45.00 (15,000.00) - - - - - - - - - - - - - - - | Total \$ 0 \$ 0 \$ 0 \$ 0 \$ 0 \$ 0 \$ 0 \$ 0 \$ 0 \$ 0 \$ 0 \$ 0 \$ 0 \$ 0 \$ 24,784 Contrib. Value \$ \$ 24,784 Contrib. Value \$ \$ - \$ - \$ - \$ - \$ - \$ - \$ - \$ - \$ - \$ - \$ - \$ - \$ - \$ - \$ - \$ - \$ -

 | Sale #4
Category
RANGELAND
DRY CROPLAND
IRRIGATED CROP
HAYLAND
TAME PASTURE
RIVER BOTTOM
OTHER
STATE/FEDERAL LEASE
FARMSTEAD
TOTAL
LAND MIX ADJUSTMENT
Sale #4 Improvements | Sa
Aci | res
-
-
-
-
-
-
-
5.8
5.80 | Value Per Acre \$ 0.00 \$ 0.00 \$ 0.00 \$ 0.00 \$ 0.00 \$ 0.00 \$ 0.00 \$ 0.00 \$ 0.00 \$ 0.00 \$ 0.00 \$ 0.00 \$ 0.00 \$ 24,784.00 Size | \$ 7,638
7,638
5
5
5
0
5
0
0.00
0.00
0.00
0.00
0.00
0.00
0.00
0.00
0.00
0.00
0.00
0.00
0.00
0.00
0.00
0.00
0.00
0.00
0.00
0.00
0.00
0.00
0.00
0.00
0.00
0.00
0.00
0.00
0.00
0.00
0.00
0.00
0.00
0.00
0.00
0.00
0.00
0.00
0.00
0.00
0.00
0.00
0.00
0.00
0.00
0.00
0.00
0.00
0.00
0.00
0.00
0.00
0.00
0.00
0.00
0.00
0.00
0.00
0.00
0.00
0.00
0.00
0.00
0.00
0.00
0.00
0.00
0.00
0.00
0.00
0.00
0.00
0.00
0.00
0.00
0.00
0.00
0.00
0.00
0.00
0.00
0.00
0.00
0.00
0.00
0.00
0.00
0.00
0.00
0.00
0.00
0.00
0.00
0.00
0.00
0.00
0.00
0.00
0.00
0.00
0.00
0.00
0.00
0.00
0.00
0.00
0.00
0.00
0.00
0.00
0.00
0.00
0.00
0.00
0.00
0.00
0.00
0.00
0.00
0.00
0.00
0.00
0.00
0.00
0.00
0.00
0.00
0.00
0.00
0.00
0.00
0.00
0.00
0.00
0.00
0.00
0.00
0.00
0.00
0.00
0.00
0.00
0.00
0.00
0.00
0.00
0.00
0.00
0.00
0.00
0.00
0.00
0.00
0.00
0.00
0.00
0.00
0.00
0.00
0.00
0.00
0.00
0.00
0.00
0.00
0.00
0.00
0.00
0.00
0.00
0.00
0.00
0.00
0.00
0.00
0.00
0.00
0.00
0.00
0.00
0.00
0.00
0.00
0.00
0.00
0.00
0.00
0.00
0.00
0.00
0.00
0.00
0.00
0.00
0.00
0.00
0.00
0.00
0.00
0.00
0.00
0.00
0.00
0.00
0.00
0.00
0.00
0.00
0.00
0.00
0.00
0.00
0.00
0.00
0.00
0.00
0.00
0.00
0.00
0.00
0.00
0.00
0.00
0.00
0.00
0.00
0.00
0.00
0.00
0.00
0.00
0.00
0.00
0.00
0.00
0.00
0.00
0.00
0.00
0.00
0.00
0.00
0.00
0.00
0.00
0.00
0.00
0.00
0.00
0.00
0.00
0.00
0.00
0.00
0.00
0.00
0.00
0.00
0.00
0.00
0.00
0.00
0.00
0.00
0.00
0.00
0.00
0.00
0.00
0.00
0.00
0.00
0.00
0.00
0.00
0.00
0.00
0.00
0.00
0.00
0.00
0.00
0.00
0.00
0.00
0.00
0.00
0.00
0.00
0.00
0.00
0.00
0.00
0.00
0.00
0.00
0.00
0.00
0.00
0.00
0.00
0.00
0.00
0.00
0.00
0.00
0.00
0.00
0.00
0.00
0.00
0.00
0.00
0.00
0.00
0.00
0.00
0.00
0.00
0.00
0.00
0.00
0.00
0.00
0.00
0.00
0.00
0.00
0.00
0.00
0.00
0.00
0.00
0.00
0.00
0. | Total \$ - <tr td=""> <tr td=""> \$</tr></tr> | Subject Category RANGELAND DRY CROPLAND IRRIGATED CROP HAYLAND TAME PASTURE RIVER BOTTOM OTHER STATE/FEDERAL LEASE FARMSTEAD TOTAL Subject Improvements DWELLING REMOVAL OF OLD BUILDINGS 00 00 00 00 00 00 00 00 00 00 00 00 00 | Ad | | % Total 0.00% 0.00% 0.00% 0.00% 0.00% 0.00% 0.00% 0.00% 0.00% 0.00% 0.00% 0.00% 0.00% 100.00% 100.00% - | Value Per Acre \$ 0.00 \$ 0.00 \$ 0.00 \$ 0.00 \$ 0.00 \$ 0.00 \$ 0.00 \$ 0.00 \$ 0.00 \$ 0.00 \$ 0.00 \$ 0.00 \$ 24,784.00 \$ 8,788.65 \$ 45.00 (15,000.00) - - - - - - - - - - - - - - - - - - - - - - - - - - - - - | Total \$ 0 \$ 0 \$ 0 \$ 0 \$ 0 \$ 0 \$ 0 \$ 0 \$ 0 \$ 0 \$ 0 \$ 0 \$ 0 \$ 0 \$ 0 \$ 0 \$ 24,784 Contrib. Value \$ \$ 36,540 \$ - \$ - \$ - \$ -
 \$ - \$ - \$ - \$ - \$ - \$ - \$ - \$ - \$ - \$ - \$ - \$ - \$ - \$ - <tr table=""></tr> | Sale #4
Category
RANGELAND
DRY CROPLAND
IRRIGATED CROP
HAYLAND
TAME PASTURE
RIVER BOTTOM
OTHER
STATE/FEDERAL LEASE
FARMSTEAD
TOTAL
LAND MIX ADJUSTMENT
Sale #4 Improvements | Sa
Aci | res
-
-
-
-
-
-
-
5.8
5.80 | Value Per Acre \$ 0.00 \$ 0.00 \$ 0.00 \$ 0.00 \$ 0.00 \$ 0.00 \$ 0.00 \$ 0.00 \$ 0.00 \$ 0.00 \$ 0.00 \$ 0.00 \$ 0.00 \$ 24,784.00 Size | \$ 7,638
7,638
5
5
5
0
5
0
0
0
0
0
0
0
0
0
0
0
0
0 | Total \$ - <tr td=""> <tr td=""> <tr td=""> <tr <="" td=""><td>Subject Category RANGELAND DRY CROPLAND IRRIGATED CROP HAYLAND TAME PASTURE RIVER BOTTOM OTHER STATE/FEDERAL LEASE FARMSTEAD TOTAL Subject Improvements DWELLING REMOVAL OF OLD BUILDINGS O O O O O O O O O O O O O O O O O O O</td><td>Ad</td><td></td><td>% Total 0.00% 0.00% 0.00% 0.00% 0.00% 0.00% 0.00% 0.00% 0.00% 0.00% 0.00% 0.00% 0.00% 0.00% 0.00% 100.00% 100.00% 0.00% 0.00% 100.00% 0.00%</td><td>Value Per Acre \$ 0.00 \$ 0.00 \$ 0.00 \$ 0.00 \$ 0.00 \$ 0.00 \$ 0.00 \$ 0.00 \$ 0.00 \$ 0.00 \$ 0.00 \$ 0.00 \$ 24,784.00 \$ 8,788.65 \$ 45.00 (15,000.00) - - - - - - - - - - - - - - - - - - - - - - - - - - - - - - - - - </td><td>Total \$ 0 \$ 0 \$ 0 \$ 0 \$ 0 \$ 0 \$ 0 \$ 0 \$ 0 \$ 0 \$ 0 \$ 0 \$ 0 \$ 0 \$ 0 \$ 0 \$ 0 \$ 0 \$ 24,784 Contrib. Value \$ \$ 36,540 \$ 15,000) \$ - \$ - \$ - \$ - \$ - \$ - \$ - \$ - \$ - \$ - \$ - \$ - \$</td></tr><tr><td>Sale #4
Category
RANGELAND
DRY CROPLAND
IRRIGATED CROP
HAYLAND
TAME PASTURE
RIVER BOTTOM
OTHER
STATE/FEDERAL LEASE
FARMSTEAD
TOTAL
LAND MIX ADJUSTMENT
Sale #4 Improvements</td><td>Sa
Aci</td><td>res
-
-
-
-
-
-
-
5.8
5.80</td><td>Value Per Acre \$ 0.00 \$ 0.00 \$ 0.00 \$ 0.00 \$ 0.00 \$ 0.00 \$ 0.00 \$ 0.00 \$ 0.00 \$ 0.00 \$ 0.00 \$ 0.00 \$ 0.00 \$ 24,784.00 Size</td><td>\$ 7,638
7,638
5
5
5
0
5
0
0
0
0
0
0
0
0
0
0
0
0
0</td><td>Total \$ - <tr td=""> <tr td=""> \$</tr></tr></td><td>Subject Category RANGELAND DRY CROPLAND IRRIGATED CROP HAYLAND TAME PASTURE RIVER BOTTOM OTHER STATE/FEDERAL LEASE FARMSTEAD TOTAL Subject Improvements DWELLING REMOVAL OF OLD BUILDINGS O O O O O O O O O O O O O O O O O O O</td><td>Ad</td><td></td><td>% Total 0.00% 0.00% 0.00% 0.00% 0.00% 0.00% 0.00% 0.00% 0.00% 0.00% 0.00% 0.00% 0.00% 0.00% 0.00% 100.00% 100.00% 100.00% - <tr tr=""></tr></td><td>Value Per Acre \$ 0.00 \$ 0.00 \$ 0.00 \$ 0.00 \$ 0.00 \$ 0.00 \$ 0.00 \$ 0.00 \$ 0.00 \$ 0.00 \$ 0.00 \$ 0.00 \$ 24,784.00 \$ 8,788.65 \$ 8,788.65 \$ - - - - - - - - - - - - - - - - - - - - - - - - - - - - - - - - - - - -</td><td>Total \$ 0 \$ 0 \$ 0 \$ 0 \$ 0 \$ 0 \$ 0 \$ 0 \$ 0 \$ 0 \$ 0 \$ 0 \$ 0 \$ 0 \$ 0 \$ 0 \$ 0 \$ 0 \$ 24,784 Contrib. Value \$ \$ 36,540 \$ 15,000) \$ - \$ - \$ - \$ - \$ - \$ - \$ - \$ - \$ - \$ - \$ - \$ - \$</td></tr><tr><td>Sale
#4
Category
RANGELAND
DRY CROPLAND
IRRIGATED CROP
HAYLAND
TAME PASTURE
RIVER BOTTOM
OTHER
STATE/FEDERAL LEASE
FARMSTEAD
TOTAL
LAND MIX ADJUSTMENT
Sale #4 Improvements</td><td>Sa
Aci</td><td>res
-
-
-
-
-
-
-
5.8
5.80</td><td>Value Per Acre \$ 0.00 \$ 0.00 \$ 0.00 \$ 0.00 \$ 0.00 \$ 0.00 \$ 0.00 \$ 0.00 \$ 0.00 \$ 0.00 \$ 0.00 \$ 0.00 \$ 0.00 \$ 24,784.00 Size</td><td>\$ 7,638
7,638
5
5
5
0
5
0
0
0
0
0
0
0
0
0
0
0
0
0</td><td>Total \$ - <tr td=""> <tr td=""> \$</tr></tr></td><td>Subject Category RANGELAND DRY CROPLAND IRRIGATED CROP HAYLAND TAME PASTURE RIVER BOTTOM OTHER STATE/FEDERAL LEASE FARMSTEAD TOTAL Subject Improvements DWELLING REMOVAL OF OLD BUILDINGS O O O O O O O O O O O O O O O O O O O</td><td>Ad</td><td></td><td>% Total 0.00% 0.00% 0.00% 0.00% 0.00% 0.00% 0.00% 0.00% 0.00% 0.00% 0.00% 0.00% 0.00% 0.00% 0.00% 100.00% 100.00% 100.00% - <tr td="" ttable<=""></tr></td><td>Value Per Acre \$ 0.00 \$ 0.00 \$ 0.00 \$ 0.00 \$ 0.00 \$ 0.00 \$ 0.00 \$ 0.00 \$ 0.00 \$ 0.00 \$ 0.00 \$ 0.00 \$ 24,784.00 \$ 8,788.65 \$ 8,788.65 \$ - - - - - - - - - - - - - - - - - - - - - - - - - - - - - - - - - - - -</td><td>Total \$ 0 \$ 0 \$ 0 \$ 0 \$ 0 \$ 0 \$ 0 \$ 0 \$ 0 \$ 0 \$ 0 \$ 0 \$ 0 \$ 0 \$ 0 \$ 0 \$ 0 \$ 0 \$ 24,784 Contrib. Value \$ \$ 36,540 \$ 15,000) \$ - \$ - \$ - \$ - \$ - \$ - \$ - \$ - \$ - \$ - \$ - \$ - \$</td></tr><tr><td>Sale #4
Category
RANGELAND
DRY CROPLAND
IRRIGATED CROP
HAYLAND
TAME PASTURE
RIVER BOTTOM
OTHER
STATE/FEDERAL LEASE
FARMSTEAD
TOTAL
LAND MIX ADJUSTMENT
Sale #4 Improvements</td><td>Sa
Aci</td><td>res
-
-
-
-
-
-
-
5.8
5.80</td><td>Value Per Acre \$ 0.00 \$ 0.00 \$ 0.00 \$ 0.00 \$ 0.00 \$ 0.00 \$ 0.00 \$ 0.00 \$ 0.00 \$ 0.00 \$ 0.00 \$ 0.00 \$ 0.00 \$ 24,784.00 Size</td><td>\$ 7,638
7,638
5
5
5
0
5
0
0
0
0
0
0
0
0
0
0
0
0
0</td><td>Total \$ - <tr td=""> <tr td=""> \$</tr></tr></td><td>Subject Category RANGELAND DRY CROPLAND IRRIGATED CROP HAYLAND TAME PASTURE RIVER BOTTOM OTHER STATE/FEDERAL LEASE FARMSTEAD TOTAL Subject Improvements DWELLING REMOVAL OF OLD BUILDINGS O O O O O O O O O O O O O O O O O O O</td><td>Ad</td><td></td><td>% Total 0.00% 0.00% 0.00% 0.00% 0.00% 0.00% 0.00% 0.00% 0.00% 0.00% 0.00% 0.00% 0.00% 0.00% 0.00% 100.00% 100.00% 100.00% - <tr td="" ttable<=""></tr></td><td>Value Per Acre \$ 0.00 \$ 0.00 \$ 0.00 \$ 0.00 \$ 0.00 \$ 0.00 \$ 0.00 \$ 0.00 \$ 0.00 \$ 0.00 \$ 0.00 \$ 0.00 \$ 24,784.00 \$ 8,788.65 \$ 8,788.65 \$ - - - - - - - - - - - - - - - - - - - - - - - - - - - - - - - - - - - -</td><td>Total \$ 0 \$ 0 \$ 0 \$ 0 \$ 0 \$ 0 \$ 0 \$ 0 \$ 0 \$ 0 \$ 0 \$ 0 \$ 0 \$ 0 \$ 0 \$ 0 \$ 0 \$ 0 \$ 24,784 Contrib. Value \$ \$ 36,540 \$ 15,000) \$ - \$ - \$ - \$ - \$ - \$ - \$ - \$ - \$ - \$ - \$ - \$ - \$</td></tr></tr></tr></tr> | Subject Category RANGELAND DRY CROPLAND IRRIGATED CROP HAYLAND TAME PASTURE RIVER BOTTOM OTHER STATE/FEDERAL LEASE FARMSTEAD TOTAL Subject Improvements DWELLING REMOVAL OF OLD BUILDINGS O O O O O O O O O O O O O O O O O O O | Ad | | % Total 0.00% 0.00% 0.00% 0.00% 0.00% 0.00% 0.00% 0.00% 0.00% 0.00% 0.00% 0.00% 0.00% 0.00% 0.00% 100.00% 100.00% 0.00% 0.00% 100.00% 0.00% | Value Per Acre \$ 0.00 \$ 0.00 \$ 0.00 \$ 0.00 \$ 0.00 \$ 0.00 \$ 0.00 \$ 0.00 \$ 0.00 \$ 0.00 \$ 0.00 \$ 0.00 \$ 24,784.00 \$
8,788.65 \$ 45.00 (15,000.00) - - - - - - - - - - - - - - - - - - - - - - - - - - - - - - - - - | Total \$ 0 \$ 0 \$ 0 \$ 0 \$ 0 \$ 0 \$ 0 \$ 0 \$ 0 \$ 0 \$ 0 \$ 0 \$ 0 \$ 0 \$ 0 \$ 0 \$ 0 \$ 0 \$ 24,784 Contrib. Value \$ \$ 36,540 \$ 15,000) \$ - \$ - \$ - \$ - \$ - \$ - \$ - \$ - \$ - \$ - \$ - \$ - \$
 | Sale #4
Category
RANGELAND
DRY CROPLAND
IRRIGATED CROP
HAYLAND
TAME PASTURE
RIVER BOTTOM
OTHER
STATE/FEDERAL LEASE
FARMSTEAD
TOTAL
LAND MIX ADJUSTMENT
Sale #4 Improvements | Sa
Aci | res
-
-
-
-
-
-
-
5.8
5.80 | Value Per Acre \$ 0.00 \$ 0.00 \$ 0.00 \$ 0.00 \$ 0.00 \$ 0.00 \$ 0.00 \$ 0.00 \$ 0.00 \$ 0.00 \$ 0.00 \$ 0.00 \$ 0.00 \$ 24,784.00 Size | \$ 7,638
7,638
5
5
5
0
5
0
0
0
0
0
0
0
0
0
0
0
0
0 | Total \$ - <tr td=""> <tr td=""> \$</tr></tr> | Subject Category RANGELAND DRY CROPLAND IRRIGATED CROP HAYLAND TAME PASTURE RIVER BOTTOM OTHER STATE/FEDERAL LEASE FARMSTEAD TOTAL Subject Improvements DWELLING REMOVAL OF OLD BUILDINGS O O O O O O O O O O O O O O O O O O O | Ad | | % Total 0.00% 0.00% 0.00% 0.00% 0.00% 0.00% 0.00% 0.00% 0.00% 0.00%
 0.00% 0.00% 0.00% 0.00% 0.00% 100.00% 100.00% 100.00% - <tr tr=""></tr> | Value Per Acre \$ 0.00 \$ 0.00 \$ 0.00 \$ 0.00 \$ 0.00 \$ 0.00 \$ 0.00 \$ 0.00 \$ 0.00 \$ 0.00 \$ 0.00 \$ 0.00 \$ 24,784.00 \$ 8,788.65 \$ 8,788.65 \$ - - - - - - - - - - - - - - - - - - - - - - - - - - - - - - - - - - - - | Total \$ 0 \$ 0 \$ 0 \$ 0 \$ 0 \$ 0 \$ 0 \$ 0 \$ 0 \$ 0 \$ 0 \$ 0 \$ 0 \$ 0 \$ 0 \$ 0 \$ 0 \$ 0 \$ 24,784 Contrib. Value \$ \$ 36,540 \$ 15,000) \$ - \$ - \$ - \$ - \$ - \$ - \$ - \$ - \$ - \$ - \$ - \$ - \$ | Sale #4
Category
RANGELAND
DRY CROPLAND
IRRIGATED CROP
HAYLAND
TAME PASTURE
RIVER BOTTOM
OTHER
STATE/FEDERAL LEASE
FARMSTEAD
TOTAL
LAND MIX ADJUSTMENT
Sale #4 Improvements | Sa
Aci | res
-
-
-
-
-
-
-
5.8
5.80 | Value Per Acre \$ 0.00 \$ 0.00 \$ 0.00 \$ 0.00 \$ 0.00 \$ 0.00 \$ 0.00 \$ 0.00 \$ 0.00 \$ 0.00 \$ 0.00 \$ 0.00 \$ 0.00 \$ 24,784.00 Size | \$ 7,638
7,638
5
5
5
0
5
0
0
0
0
0
0
0
0
0
0
0
0
0 | Total \$ - <tr td=""> <tr td=""> \$</tr></tr> | Subject Category RANGELAND DRY CROPLAND IRRIGATED CROP HAYLAND TAME PASTURE RIVER BOTTOM OTHER STATE/FEDERAL LEASE FARMSTEAD TOTAL Subject Improvements DWELLING REMOVAL OF OLD BUILDINGS O O O O O O O O O O O O O O O O O O O | Ad | | % Total 0.00% 0.00% 0.00% 0.00% 0.00% 0.00% 0.00% 0.00% 0.00% 0.00% 0.00% 0.00% 0.00% 0.00% 0.00% 100.00% 100.00% 100.00% - <tr td="" ttable<=""></tr> | Value Per Acre \$ 0.00 \$ 0.00 \$ 0.00 \$ 0.00 \$ 0.00 \$ 0.00 \$ 0.00 \$ 0.00 \$ 0.00 \$ 0.00 \$ 0.00 \$ 0.00 \$ 24,784.00 \$ 8,788.65 \$ 8,788.65 \$ - - - - - - - - - - - - - - - - - - - - - - - - - - - - - - - - - - - - | Total \$ 0 \$ 0 \$ 0 \$ 0 \$ 0 \$ 0 \$ 0 \$ 0 \$ 0 \$ 0 \$ 0 \$ 0 \$ 0 \$ 0 \$ 0 \$ 0 \$ 0 \$ 0 \$ 24,784 Contrib. Value \$ \$ 36,540 \$ 15,000) \$ - \$ - \$ - \$ - \$ - \$ - \$ - \$ - \$ - \$ - \$ - \$ - \$ | Sale #4
Category
RANGELAND
DRY CROPLAND
IRRIGATED CROP
HAYLAND
TAME PASTURE
RIVER BOTTOM
OTHER
STATE/FEDERAL LEASE
FARMSTEAD
TOTAL
LAND MIX ADJUSTMENT
Sale #4 Improvements | Sa
Aci | res
-
-
-
-
-
-
-
5.8
5.80 | Value Per Acre \$ 0.00 \$ 0.00 \$ 0.00 \$ 0.00 \$ 0.00 \$ 0.00 \$ 0.00 \$ 0.00 \$ 0.00 \$ 0.00 \$ 0.00 \$ 0.00 \$ 0.00 \$ 24,784.00 Size | \$ 7,638
7,638
5
5
5
0
5
0
0
0
0
0
0
0
0
0
0
0
0
0 | Total \$ - \$
 - \$ - \$ - \$ - \$ - \$ - \$ - \$ - <tr td=""> <tr td=""> \$</tr></tr> | Subject Category RANGELAND DRY CROPLAND IRRIGATED CROP HAYLAND TAME PASTURE RIVER BOTTOM OTHER STATE/FEDERAL LEASE FARMSTEAD TOTAL Subject Improvements DWELLING REMOVAL OF OLD BUILDINGS O O O O O O O O O O O O O O O O O O O | Ad | | % Total 0.00% 0.00% 0.00% 0.00% 0.00% 0.00% 0.00% 0.00% 0.00% 0.00% 0.00% 0.00% 0.00% 0.00% 0.00% 100.00% 100.00% 100.00% - <tr td="" ttable<=""></tr> | Value Per Acre \$ 0.00 \$ 0.00 \$ 0.00 \$ 0.00 \$ 0.00 \$ 0.00 \$ 0.00 \$ 0.00 \$ 0.00 \$ 0.00 \$ 0.00 \$ 0.00 \$ 24,784.00 \$ 8,788.65 \$ 8,788.65 \$ - - - - - - - - - - - - - - - - - - - - - - - - - - - - - - - - - - - - | Total \$ 0 \$ 0 \$ 0 \$ 0 \$ 0 \$ 0 \$ 0 \$ 0 \$ 0 \$ 0 \$ 0 \$ 0 \$ 0 \$ 0 \$ 0 \$ 0 \$ 0 \$ 0 \$ 24,784 Contrib. Value \$ \$ 36,540 \$ 15,000) \$ - \$ - \$ - \$ - \$ - \$ - \$ - \$ - \$ - \$ - \$ - \$ - \$ | | | | | | |
| Subject Category RANGELAND DRY CROPLAND IRRIGATED CROP HAYLAND TAME PASTURE RIVER BOTTOM OTHER STATE/FEDERAL LEASE FARMSTEAD TOTAL Subject Improvements DWELLING REMOVAL OF OLD BUILDINGS 0 0 0 0 0 0 0 0 0 0 0 0 0 0 0 0 0 0 0 | Ad | | % Total 0.00% 0.00% 0.00% 0.00% 0.00% 0.00% 100.00% 100.00% Size 812 1 - | Value Per Acre \$ 0.00 \$ 0.00 \$ 0.00 \$ 0.00 \$ 0.00 \$ 0.00 \$ 0.00 \$ 0.00 \$ 0.00 \$ 0.00 \$ 0.00 \$ 0.00 \$ 0.00 \$ 0.00 \$ 24,784.00 \$ 8,788.65 \$ 45.00 (15,000.00) - - - - - - - - - - - - - - - | Total \$ 0 \$ 0 \$ 0 \$ 0 \$ 0 \$ 0 \$ 0 \$ 0 \$ 0 \$ 0 \$ 0 \$ 0 \$ 0 \$ 0 \$ 24,784 Contrib. Value \$ \$ 24,784 Contrib. Value \$ \$ - \$ - \$ - \$ - \$ - \$ - \$ - \$ - \$ - \$ - \$ - \$ - \$ - \$ - \$ - \$ - \$ -

 | Sale #4
Category
RANGELAND
DRY CROPLAND
IRRIGATED CROP
HAYLAND
TAME PASTURE
RIVER BOTTOM
OTHER
STATE/FEDERAL LEASE
FARMSTEAD
TOTAL
LAND MIX ADJUSTMENT
Sale #4 Improvements | Sa
Aci | res
-
-
-
-
-
-
-
5.8
5.80 | Value Per Acre \$ 0.00 \$ 0.00 \$ 0.00 \$ 0.00 \$ 0.00 \$ 0.00 \$ 0.00 \$ 0.00 \$ 0.00 \$ 0.00 \$ 0.00 \$ 0.00 \$ 0.00 \$ 24,784.00 Size | \$ 7,638
7,638
5
5
5
0
5
0
0.00
0.00
0.00
0.00
0.00
0.00
0.00
0.00
0.00
0.00
0.00
0.00
0.00
0.00
0.00
0.00
0.00
0.00
0.00
0.00
0.00
0.00
0.00
0.00
0.00
0.00
0.00
0.00
0.00
0.00
0.00
0.00
0.00
0.00
0.00
0.00
0.00
0.00
0.00
0.00
0.00
0.00
0.00
0.00
0.00
0.00
0.00
0.00
0.00
0.00
0.00
0.00
0.00
0.00
0.00
0.00
0.00
0.00
0.00
0.00
0.00
0.00
0.00
0.00
0.00
0.00
0.00
0.00
0.00
0.00
0.00
0.00
0.00
0.00
0.00
0.00
0.00
0.00
0.00
0.00
0.00
0.00
0.00
0.00
0.00
0.00
0.00
0.00
0.00
0.00
0.00
0.00
0.00
0.00
0.00
0.00
0.00
0.00
0.00
0.00
0.00
0.00
0.00
0.00
0.00
0.00
0.00
0.00
0.00
0.00
0.00
0.00
0.00
0.00
0.00
0.00
0.00
0.00
0.00
0.00
0.00
0.00
0.00
0.00
0.00
0.00
0.00
0.00
0.00
0.00
0.00
0.00
0.00
0.00
0.00
0.00
0.00
0.00
0.00
0.00
0.00
0.00
0.00
0.00
0.00
0.00
0.00
0.00
0.00
0.00
0.00
0.00
0.00
0.00
0.00
0.00
0.00
0.00
0.00
0.00
0.00
0.00
0.00
0.00
0.00
0.00
0.00
0.00
0.00
0.00
0.00
0.00
0.00
0.00
0.00
0.00
0.00
0.00
0.00
0.00
0.00
0.00
0.00
0.00
0.00
0.00
0.00
0.00
0.00
0.00
0.00
0.00
0.00
0.00
0.00
0.00
0.00
0.00
0.00
0.00
0.00
0.00
0.00
0.00
0.00
0.00
0.00
0.00
0.00
0.00
0.00
0.00
0.00
0.00
0.00
0.00
0.00
0.00
0.00
0.00
0.00
0.00
0.00
0.00
0.00
0.00
0.00
0.00
0.00
0.00
0.00
0.00
0.00
0.00
0.00
0.00
0.00
0.00
0.00
0.00
0.00
0.00
0.00
0.00
0.00
0.00
0.00
0.00
0.00
0.00
0.00
0.00
0.00
0.00
0.00
0.00
0.00
0.00
0.00
0.00
0.00
0.00
0.00
0.00
0.00
0.00
0.00
0.00
0.00
0.00
0.00
0.00
0.00
0.00
0.00
0.00
0.00
0.00
0.00
0.00
0.00
0.00
0.00
0.00
0.00
0.00
0.00
0.00
0.00
0.00
0.00
0.00
0.00
0.00
0.00
0.00
0.00
0.00
0.00
0.00
0.00
0.00
0.00
0.00
0.00
0.00
0.00
0.00
0.00
0.00
0.00
0.00
0.00
0.00
0.00
0.00
0.00
0.00
0.00
0.00
0.00
0.00
0.00
0.00
0.00
0.00
0.00
0.00
0.00
0.00
0.00
0.00
0.00
0.00
0.00
0. | Total \$ - <tr td=""> <tr td=""> \$</tr></tr> | Subject Category RANGELAND DRY CROPLAND IRRIGATED CROP HAYLAND TAME PASTURE RIVER BOTTOM OTHER STATE/FEDERAL LEASE FARMSTEAD TOTAL Subject Improvements DWELLING REMOVAL OF OLD BUILDINGS 00 00 00 00 00 00 00 00 00 00 00 00 00 | Ad | | % Total 0.00% 0.00% 0.00% 0.00% 0.00% 0.00% 0.00% 0.00% 0.00% 0.00% 0.00% 0.00% 0.00% 100.00% 100.00% - | Value Per Acre \$ 0.00 \$ 0.00 \$ 0.00 \$ 0.00 \$ 0.00 \$ 0.00 \$ 0.00 \$ 0.00 \$ 0.00 \$ 0.00 \$ 0.00 \$ 0.00 \$ 24,784.00 \$ 8,788.65 \$ 45.00 (15,000.00) - - - - - - - - - - - - - - - - - - - - - - - - - - - - - | Total \$ 0 \$ 0 \$ 0 \$ 0 \$ 0 \$ 0 \$ 0 \$ 0 \$ 0 \$ 0 \$ 0 \$ 0 \$ 0 \$ 0 \$ 0 \$ 0 \$ 24,784 Contrib. Value \$ \$ 36,540 \$ - \$ - \$ - \$ -
 \$ - \$ - \$ - \$ - \$ - \$ - \$ - \$ - \$ - \$ - \$ - \$ - \$ - \$ - <tr table=""></tr> | Sale #4
Category
RANGELAND
DRY CROPLAND
IRRIGATED CROP
HAYLAND
TAME PASTURE
RIVER BOTTOM
OTHER
STATE/FEDERAL LEASE
FARMSTEAD
TOTAL
LAND MIX ADJUSTMENT
Sale #4 Improvements | Sa
Aci | res
-
-
-
-
-
-
-
5.8
5.80 | Value Per Acre \$ 0.00 \$ 0.00 \$ 0.00 \$ 0.00 \$ 0.00 \$ 0.00 \$ 0.00 \$ 0.00 \$ 0.00 \$ 0.00 \$ 0.00 \$ 0.00 \$ 0.00 \$ 24,784.00 Size | \$ 7,638
7,638
5
5
5
0
5
0
0
0
0
0
0
0
0
0
0
0
0
0 | Total \$ - <tr td=""> <tr td=""> <tr td=""> <tr <="" td=""><td>Subject Category RANGELAND DRY CROPLAND IRRIGATED CROP HAYLAND TAME PASTURE RIVER BOTTOM OTHER STATE/FEDERAL LEASE FARMSTEAD TOTAL Subject Improvements DWELLING REMOVAL OF OLD BUILDINGS O O O O O O O O O O O O O O O O O O O</td><td>Ad</td><td></td><td>% Total 0.00% 0.00% 0.00% 0.00% 0.00% 0.00% 0.00% 0.00% 0.00% 0.00% 0.00% 0.00% 0.00% 0.00% 0.00% 100.00% 100.00% 0.00% 0.00% 100.00% 0.00%</td><td>Value Per Acre \$ 0.00 \$ 0.00 \$ 0.00 \$ 0.00 \$ 0.00 \$ 0.00 \$ 0.00 \$ 0.00 \$ 0.00 \$ 0.00 \$ 0.00 \$ 0.00 \$ 24,784.00 \$ 8,788.65 \$ 45.00 (15,000.00) - - - - - - - - - - - - - - - - - - - - - - - - - - - - - - - - - </td><td>Total \$ 0 \$ 0 \$ 0 \$ 0 \$ 0 \$ 0 \$ 0 \$ 0 \$ 0 \$ 0 \$ 0 \$ 0 \$ 0 \$ 0 \$ 0 \$ 0 \$ 0 \$ 0 \$ 24,784 Contrib. Value \$ \$ 36,540 \$ 15,000) \$ - \$ - \$ - \$ - \$ - \$ - \$ - \$ - \$ - \$ - \$ - \$ - \$</td></tr><tr><td>Sale #4
Category
RANGELAND
DRY CROPLAND
IRRIGATED CROP
HAYLAND
TAME PASTURE
RIVER BOTTOM
OTHER
STATE/FEDERAL LEASE
FARMSTEAD
TOTAL
LAND MIX ADJUSTMENT
Sale #4 Improvements</td><td>Sa
Aci</td><td>res
-
-
-
-
-
-
-
5.8
5.80</td><td>Value Per Acre \$ 0.00 \$ 0.00 \$ 0.00 \$ 0.00 \$ 0.00 \$ 0.00 \$ 0.00 \$ 0.00 \$ 0.00 \$ 0.00 \$ 0.00 \$ 0.00 \$ 0.00 \$ 24,784.00 Size</td><td>\$ 7,638
7,638
5
5
5
0
5
0
0
0
0
0
0
0
0
0
0
0
0
0</td><td>Total \$ - <tr td=""> <tr td=""> \$</tr></tr></td><td>Subject Category RANGELAND DRY CROPLAND IRRIGATED CROP HAYLAND TAME PASTURE RIVER BOTTOM OTHER STATE/FEDERAL LEASE FARMSTEAD TOTAL Subject Improvements DWELLING REMOVAL OF OLD BUILDINGS O O O O O O O O O O O O O O O O O O O</td><td>Ad</td><td></td><td>% Total 0.00% 0.00% 0.00% 0.00% 0.00% 0.00% 0.00% 0.00% 0.00% 0.00% 0.00% 0.00% 0.00% 0.00% 0.00% 100.00% 100.00% 100.00% - <tr tr=""></tr></td><td>Value Per Acre \$ 0.00 \$ 0.00 \$ 0.00 \$ 0.00 \$ 0.00 \$ 0.00 \$ 0.00 \$ 0.00 \$ 0.00 \$ 0.00 \$ 0.00 \$ 0.00 \$ 24,784.00 \$ 8,788.65 \$ 8,788.65 \$ - - - - - - - - - - - - - - - - - - - - - - - - - - - - - - - - - - - -</td><td>Total \$ 0 \$ 0 \$ 0 \$ 0 \$ 0 \$ 0 \$ 0 \$ 0 \$ 0 \$ 0 \$ 0 \$ 0 \$ 0 \$ 0 \$ 0 \$ 0 \$ 0 \$ 0 \$ 24,784 Contrib. Value \$ \$ 36,540 \$ 15,000) \$ - \$ - \$ - \$ - \$ - \$ - \$ - \$ - \$ - \$ - \$ - \$ - \$</td></tr><tr><td>Sale
#4
Category
RANGELAND
DRY CROPLAND
IRRIGATED CROP
HAYLAND
TAME PASTURE
RIVER BOTTOM
OTHER
STATE/FEDERAL LEASE
FARMSTEAD
TOTAL
LAND MIX ADJUSTMENT
Sale #4 Improvements</td><td>Sa
Aci</td><td>res
-
-
-
-
-
-
-
5.8
5.80</td><td>Value Per Acre \$ 0.00 \$ 0.00 \$ 0.00 \$ 0.00 \$ 0.00 \$ 0.00 \$ 0.00 \$ 0.00 \$ 0.00 \$ 0.00 \$ 0.00 \$ 0.00 \$ 0.00 \$ 24,784.00 Size</td><td>\$ 7,638
7,638
5
5
5
0
5
0
0
0
0
0
0
0
0
0
0
0
0
0</td><td>Total \$ - <tr td=""> <tr td=""> \$</tr></tr></td><td>Subject Category RANGELAND DRY CROPLAND IRRIGATED CROP HAYLAND TAME PASTURE RIVER BOTTOM OTHER STATE/FEDERAL LEASE FARMSTEAD TOTAL Subject Improvements DWELLING REMOVAL OF OLD BUILDINGS O O O O O O O O O O O O O O O O O O O</td><td>Ad</td><td></td><td>% Total 0.00% 0.00% 0.00% 0.00% 0.00% 0.00% 0.00% 0.00% 0.00% 0.00% 0.00% 0.00% 0.00% 0.00% 0.00% 100.00% 100.00% 100.00% - <tr td="" ttable<=""></tr></td><td>Value Per Acre \$ 0.00 \$ 0.00 \$ 0.00 \$ 0.00 \$ 0.00 \$ 0.00 \$ 0.00 \$ 0.00 \$ 0.00 \$ 0.00 \$ 0.00 \$ 0.00 \$ 24,784.00 \$ 8,788.65 \$ 8,788.65 \$ - - - - - - - - - - - - - - - - - - - - - - - - - - - - - - - - - - - -</td><td>Total \$ 0 \$ 0 \$ 0 \$ 0 \$ 0 \$ 0 \$ 0 \$ 0 \$ 0 \$ 0 \$ 0 \$ 0 \$ 0 \$ 0 \$ 0 \$ 0 \$ 0 \$ 0 \$ 24,784 Contrib. Value \$ \$ 36,540 \$ 15,000) \$ - \$ - \$ - \$ - \$ - \$ - \$ - \$ - \$ - \$ - \$ - \$ - \$</td></tr><tr><td>Sale #4
Category
RANGELAND
DRY CROPLAND
IRRIGATED CROP
HAYLAND
TAME PASTURE
RIVER BOTTOM
OTHER
STATE/FEDERAL LEASE
FARMSTEAD
TOTAL
LAND MIX ADJUSTMENT
Sale #4 Improvements</td><td>Sa
Aci</td><td>res
-
-
-
-
-
-
-
5.8
5.80</td><td>Value Per Acre \$ 0.00 \$ 0.00 \$ 0.00 \$ 0.00 \$ 0.00 \$ 0.00 \$ 0.00 \$ 0.00 \$ 0.00 \$ 0.00 \$ 0.00 \$ 0.00 \$ 0.00 \$ 24,784.00 Size</td><td>\$ 7,638
7,638
5
5
5
0
5
0
0
0
0
0
0
0
0
0
0
0
0
0</td><td>Total \$ - <tr td=""> <tr td=""> \$</tr></tr></td><td>Subject Category RANGELAND DRY CROPLAND IRRIGATED CROP HAYLAND TAME PASTURE RIVER BOTTOM OTHER STATE/FEDERAL LEASE FARMSTEAD TOTAL Subject Improvements DWELLING REMOVAL OF OLD BUILDINGS O O O O O O O O O O O O O O O O O O O</td><td>Ad</td><td></td><td>% Total 0.00% 0.00% 0.00% 0.00% 0.00% 0.00% 0.00% 0.00% 0.00% 0.00% 0.00% 0.00% 0.00% 0.00% 0.00% 100.00% 100.00% 100.00% - <tr td="" ttable<=""></tr></td><td>Value Per Acre \$ 0.00 \$ 0.00 \$ 0.00 \$ 0.00 \$ 0.00 \$ 0.00 \$ 0.00 \$ 0.00 \$ 0.00 \$ 0.00 \$ 0.00 \$ 0.00 \$ 24,784.00 \$ 8,788.65 \$ 8,788.65 \$ - - - - - - - - - - - - - - - - - - - - - - - - - - - - - - - - - - - -</td><td>Total \$ 0 \$ 0 \$ 0 \$ 0 \$ 0 \$ 0 \$ 0 \$ 0 \$ 0 \$ 0 \$ 0 \$ 0 \$ 0 \$ 0 \$ 0 \$ 0 \$ 0 \$ 0 \$ 24,784 Contrib. Value \$ \$ 36,540 \$ 15,000) \$ - \$ - \$ - \$ - \$ - \$ - \$ - \$ - \$ - \$ - \$ - \$ - \$</td></tr></tr></tr></tr> | Subject Category RANGELAND DRY CROPLAND IRRIGATED CROP HAYLAND TAME PASTURE RIVER BOTTOM OTHER STATE/FEDERAL LEASE FARMSTEAD TOTAL Subject Improvements DWELLING REMOVAL OF OLD BUILDINGS O O O O O O O O O O O O O O O O O O O | Ad | | % Total 0.00% 0.00% 0.00% 0.00% 0.00% 0.00% 0.00% 0.00% 0.00% 0.00% 0.00% 0.00% 0.00% 0.00% 0.00% 100.00% 100.00% 0.00% 0.00% 100.00% 0.00% | Value Per Acre \$ 0.00 \$ 0.00 \$ 0.00 \$ 0.00 \$ 0.00 \$ 0.00 \$ 0.00 \$ 0.00 \$ 0.00 \$ 0.00 \$ 0.00 \$ 0.00 \$ 24,784.00 \$
8,788.65 \$ 45.00 (15,000.00) - - - - - - - - - - - - - - - - - - - - - - - - - - - - - - - - - | Total \$ 0 \$ 0 \$ 0 \$ 0 \$ 0 \$ 0 \$ 0 \$ 0 \$ 0 \$ 0 \$ 0 \$ 0 \$ 0 \$ 0 \$ 0 \$ 0 \$ 0 \$ 0 \$ 24,784 Contrib. Value \$ \$ 36,540 \$ 15,000) \$ - \$ - \$ - \$ - \$ - \$ - \$ - \$ - \$ - \$ - \$ - \$ - \$
 | Sale #4
Category
RANGELAND
DRY CROPLAND
IRRIGATED CROP
HAYLAND
TAME PASTURE
RIVER BOTTOM
OTHER
STATE/FEDERAL LEASE
FARMSTEAD
TOTAL
LAND MIX ADJUSTMENT
Sale #4 Improvements | Sa
Aci | res
-
-
-
-
-
-
-
5.8
5.80 | Value Per Acre \$ 0.00 \$ 0.00 \$ 0.00 \$ 0.00 \$ 0.00 \$ 0.00 \$ 0.00 \$ 0.00 \$ 0.00 \$ 0.00 \$ 0.00 \$ 0.00 \$ 0.00 \$ 24,784.00 Size | \$ 7,638
7,638
5
5
5
0
5
0
0
0
0
0
0
0
0
0
0
0
0
0 | Total \$ - <tr td=""> <tr td=""> \$</tr></tr> | Subject Category RANGELAND DRY CROPLAND IRRIGATED CROP HAYLAND TAME PASTURE RIVER BOTTOM OTHER STATE/FEDERAL LEASE FARMSTEAD TOTAL Subject Improvements DWELLING REMOVAL OF OLD BUILDINGS O O O O O O O O O O O O O O O O O O O | Ad | | % Total 0.00% 0.00% 0.00% 0.00% 0.00% 0.00% 0.00% 0.00% 0.00% 0.00%
 0.00% 0.00% 0.00% 0.00% 0.00% 100.00% 100.00% 100.00% - <tr tr=""></tr> | Value Per Acre \$ 0.00 \$ 0.00 \$ 0.00 \$ 0.00 \$ 0.00 \$ 0.00 \$ 0.00 \$ 0.00 \$ 0.00 \$ 0.00 \$ 0.00 \$ 0.00 \$ 24,784.00 \$ 8,788.65 \$ 8,788.65 \$ - - - - - - - - - - - - - - - - - - - - - - - - - - - - - - - - - - - - | Total \$ 0 \$ 0 \$ 0 \$ 0 \$ 0 \$ 0 \$ 0 \$ 0 \$ 0 \$ 0 \$ 0 \$ 0 \$ 0 \$ 0 \$ 0 \$ 0 \$ 0 \$ 0 \$ 24,784 Contrib. Value \$ \$ 36,540 \$ 15,000) \$ - \$ - \$ - \$ - \$ - \$ - \$ - \$ - \$ - \$ - \$ - \$ - \$ | Sale #4
Category
RANGELAND
DRY CROPLAND
IRRIGATED CROP
HAYLAND
TAME PASTURE
RIVER BOTTOM
OTHER
STATE/FEDERAL LEASE
FARMSTEAD
TOTAL
LAND MIX ADJUSTMENT
Sale #4 Improvements | Sa
Aci | res
-
-
-
-
-
-
-
5.8
5.80 | Value Per Acre \$ 0.00 \$ 0.00 \$ 0.00 \$ 0.00 \$ 0.00 \$ 0.00 \$ 0.00 \$ 0.00 \$ 0.00 \$ 0.00 \$ 0.00 \$ 0.00 \$ 0.00 \$ 24,784.00 Size | \$ 7,638
7,638
5
5
5
0
5
0
0
0
0
0
0
0
0
0
0
0
0
0 | Total \$ - <tr td=""> <tr td=""> \$</tr></tr> | Subject Category RANGELAND DRY CROPLAND IRRIGATED CROP HAYLAND TAME PASTURE RIVER BOTTOM OTHER STATE/FEDERAL LEASE FARMSTEAD TOTAL Subject Improvements DWELLING REMOVAL OF OLD BUILDINGS O O O O O O O O O O O O O O O O O O O | Ad | | % Total 0.00% 0.00% 0.00% 0.00% 0.00% 0.00% 0.00% 0.00% 0.00% 0.00% 0.00% 0.00% 0.00% 0.00% 0.00% 100.00% 100.00% 100.00% - <tr td="" ttable<=""></tr> | Value Per Acre \$ 0.00 \$ 0.00 \$ 0.00 \$ 0.00 \$ 0.00 \$ 0.00 \$ 0.00 \$ 0.00 \$ 0.00 \$ 0.00 \$ 0.00 \$ 0.00 \$ 24,784.00 \$ 8,788.65 \$ 8,788.65 \$ - - - - - - - - - - - - - - - - - - - - - - - - - - - - - - - - - - - - | Total \$ 0 \$ 0 \$ 0 \$ 0 \$ 0 \$ 0 \$ 0 \$ 0 \$ 0 \$ 0 \$ 0 \$ 0 \$ 0 \$ 0 \$ 0 \$ 0 \$ 0 \$ 0 \$ 24,784 Contrib. Value \$ \$ 36,540 \$ 15,000) \$ - \$ - \$ - \$ - \$ - \$ - \$ - \$ - \$ - \$ - \$ - \$ - \$ | Sale #4
Category
RANGELAND
DRY CROPLAND
IRRIGATED CROP
HAYLAND
TAME PASTURE
RIVER BOTTOM
OTHER
STATE/FEDERAL LEASE
FARMSTEAD
TOTAL
LAND MIX ADJUSTMENT
Sale #4 Improvements | Sa
Aci | res
-
-
-
-
-
-
-
5.8
5.80 | Value Per Acre \$ 0.00 \$ 0.00 \$ 0.00 \$ 0.00 \$ 0.00 \$ 0.00 \$ 0.00 \$ 0.00 \$ 0.00 \$ 0.00 \$ 0.00 \$ 0.00 \$ 0.00 \$ 24,784.00 Size | \$ 7,638
7,638
5
5
5
0
5
0
0
0
0
0
0
0
0
0
0
0
0
0 | Total \$ - \$
 - \$ - \$ - \$ - \$ - \$ - \$ - \$ - <tr td=""> <tr td=""> \$</tr></tr> | Subject Category RANGELAND DRY CROPLAND IRRIGATED CROP HAYLAND TAME PASTURE RIVER BOTTOM OTHER STATE/FEDERAL LEASE FARMSTEAD TOTAL Subject Improvements DWELLING REMOVAL OF OLD BUILDINGS O O O O O O O O O O O O O O O O O O O | Ad | | % Total 0.00% 0.00% 0.00% 0.00% 0.00% 0.00% 0.00% 0.00% 0.00% 0.00% 0.00% 0.00% 0.00% 0.00% 0.00% 100.00% 100.00% 100.00% - <tr td="" ttable<=""></tr> | Value Per Acre \$ 0.00 \$ 0.00 \$ 0.00 \$ 0.00 \$ 0.00 \$ 0.00 \$ 0.00 \$ 0.00 \$ 0.00 \$ 0.00 \$ 0.00 \$ 0.00 \$ 24,784.00 \$ 8,788.65 \$ 8,788.65 \$ - - - - - - - - - - - - - - - - - - - - - - - - - - - - - - - - - - - - | Total \$ 0 \$ 0 \$ 0 \$ 0 \$ 0 \$ 0 \$ 0 \$ 0 \$ 0 \$ 0 \$ 0 \$ 0 \$ 0 \$ 0 \$ 0 \$ 0 \$ 0 \$ 0 \$ 24,784 Contrib. Value \$ \$ 36,540 \$ 15,000) \$ - \$ - \$ - \$ - \$ - \$ - \$ - \$ - \$ - \$ - \$ - \$ - \$ | | | | | | |
| Subject Category RANGELAND DRY CROPLAND IRRIGATED CROP HAYLAND TAME PASTURE RIVER BOTTOM OTHER STATE/FEDERAL LEASE FARMSTEAD TOTAL Subject Improvements DWELLING REMOVAL OF OLD BUILDINGS 0 0 0 0 0 0 0 0 0 0 0 0 0 0 0 0 0 0 0 | Ad | | % Total 0.00% 0.00% 0.00% 0.00% 0.00% 0.00% 100.00% 100.00% Size 812 1 - | Value Per Acre \$ 0.00 \$ 0.00 \$ 0.00 \$ 0.00 \$ 0.00 \$ 0.00 \$ 0.00 \$ 0.00 \$ 0.00 \$ 0.00 \$ 0.00 \$ 0.00 \$ 0.00 \$ 0.00 \$ 24,784.00 \$ 8,788.65 \$ 45.00 (15,000.00) - - - - - - - - - - - - - - - | Total \$ 0 \$ 0 \$ 0 \$ 0 \$ 0 \$ 0 \$ 0 \$ 0 \$ 0 \$ 0 \$ 0 \$ 0 \$ 0 \$ 0 \$ 24,784 Contrib. Value \$ \$ 24,784 Contrib. Value \$ \$ - \$ - \$ - \$ - \$ - \$ - \$ - \$ - \$ - \$ - \$ - \$ - \$ - \$ - \$ - \$ - \$ -

 | Sale #4
Category
RANGELAND
DRY CROPLAND
IRRIGATED CROP
HAYLAND
TAME PASTURE
RIVER BOTTOM
OTHER
STATE/FEDERAL LEASE
FARMSTEAD
TOTAL
LAND MIX ADJUSTMENT
Sale #4 Improvements | Sa
Aci | res
-
-
-
-
-
-
-
5.8
5.80 | Value Per Acre \$ 0.00 \$ 0.00 \$ 0.00 \$ 0.00 \$ 0.00 \$ 0.00 \$ 0.00 \$ 0.00 \$ 0.00 \$ 0.00 \$ 0.00 \$ 0.00 \$ 0.00 \$ 24,784.00 Size | \$ 7,638
7,638
5
5
5
0
5
0
0.00
0.00
0.00
0.00
0.00
0.00
0.00
0.00
0.00
0.00
0.00
0.00
0.00
0.00
0.00
0.00
0.00
0.00
0.00
0.00
0.00
0.00
0.00
0.00
0.00
0.00
0.00
0.00
0.00
0.00
0.00
0.00
0.00
0.00
0.00
0.00
0.00
0.00
0.00
0.00
0.00
0.00
0.00
0.00
0.00
0.00
0.00
0.00
0.00
0.00
0.00
0.00
0.00
0.00
0.00
0.00
0.00
0.00
0.00
0.00
0.00
0.00
0.00
0.00
0.00
0.00
0.00
0.00
0.00
0.00
0.00
0.00
0.00
0.00
0.00
0.00
0.00
0.00
0.00
0.00
0.00
0.00
0.00
0.00
0.00
0.00
0.00
0.00
0.00
0.00
0.00
0.00
0.00
0.00
0.00
0.00
0.00
0.00
0.00
0.00
0.00
0.00
0.00
0.00
0.00
0.00
0.00
0.00
0.00
0.00
0.00
0.00
0.00
0.00
0.00
0.00
0.00
0.00
0.00
0.00
0.00
0.00
0.00
0.00
0.00
0.00
0.00
0.00
0.00
0.00
0.00
0.00
0.00
0.00
0.00
0.00
0.00
0.00
0.00
0.00
0.00
0.00
0.00
0.00
0.00
0.00
0.00
0.00
0.00
0.00
0.00
0.00
0.00
0.00
0.00
0.00
0.00
0.00
0.00
0.00
0.00
0.00
0.00
0.00
0.00
0.00
0.00
0.00
0.00
0.00
0.00
0.00
0.00
0.00
0.00
0.00
0.00
0.00
0.00
0.00
0.00
0.00
0.00
0.00
0.00
0.00
0.00
0.00
0.00
0.00
0.00
0.00
0.00
0.00
0.00
0.00
0.00
0.00
0.00
0.00
0.00
0.00
0.00
0.00
0.00
0.00
0.00
0.00
0.00
0.00
0.00
0.00
0.00
0.00
0.00
0.00
0.00
0.00
0.00
0.00
0.00
0.00
0.00
0.00
0.00
0.00
0.00
0.00
0.00
0.00
0.00
0.00
0.00
0.00
0.00
0.00
0.00
0.00
0.00
0.00
0.00
0.00
0.00
0.00
0.00
0.00
0.00
0.00
0.00
0.00
0.00
0.00
0.00
0.00
0.00
0.00
0.00
0.00
0.00
0.00
0.00
0.00
0.00
0.00
0.00
0.00
0.00
0.00
0.00
0.00
0.00
0.00
0.00
0.00
0.00
0.00
0.00
0.00
0.00
0.00
0.00
0.00
0.00
0.00
0.00
0.00
0.00
0.00
0.00
0.00
0.00
0.00
0.00
0.00
0.00
0.00
0.00
0.00
0.00
0.00
0.00
0.00
0.00
0.00
0.00
0.00
0.00
0.00
0.00
0.00
0.00
0.00
0.00
0.00
0.00
0.00
0.00
0.00
0.00
0.00
0.00
0.00
0.00
0.00
0.00
0.00
0.00
0.00
0.00
0.00
0.00
0.00
0.00
0.00
0.00
0. | Total \$ - <tr td=""> <tr td=""> \$</tr></tr> | Subject Category RANGELAND DRY CROPLAND IRRIGATED CROP HAYLAND TAME PASTURE RIVER BOTTOM OTHER STATE/FEDERAL LEASE FARMSTEAD TOTAL Subject Improvements DWELLING REMOVAL OF OLD BUILDINGS 00 00 00 00 00 00 00 00 00 00 00 00 00 | Ad | | % Total 0.00% 0.00% 0.00% 0.00% 0.00% 0.00% 0.00% 0.00% 0.00% 0.00% 0.00% 0.00% 0.00% 100.00% 100.00% - | Value Per Acre \$ 0.00 \$ 0.00 \$ 0.00 \$ 0.00 \$ 0.00 \$ 0.00 \$ 0.00 \$ 0.00 \$ 0.00 \$ 0.00 \$ 0.00 \$ 0.00 \$ 24,784.00 \$ 8,788.65 \$ 45.00 (15,000.00) - - - - - - - - - - - - - - - - - - - - - - - - - - - - - | Total \$ 0 \$ 0 \$ 0 \$ 0 \$ 0 \$ 0 \$ 0 \$ 0 \$ 0 \$ 0 \$ 0 \$ 0 \$ 0 \$ 0 \$ 0 \$ 0 \$ 24,784 Contrib. Value \$ \$ 36,540 \$ - \$ - \$ - \$ -
 \$ - \$ - \$ - \$ - \$ - \$ - \$ - \$ - \$ - \$ - \$ - \$ - \$ - \$ - <tr table=""></tr> | Sale #4
Category
RANGELAND
DRY CROPLAND
IRRIGATED CROP
HAYLAND
TAME PASTURE
RIVER BOTTOM
OTHER
STATE/FEDERAL LEASE
FARMSTEAD
TOTAL
LAND MIX ADJUSTMENT
Sale #4 Improvements | Sa
Aci | res
-
-
-
-
-
-
-
5.8
5.80 | Value Per Acre \$ 0.00 \$ 0.00 \$ 0.00 \$ 0.00 \$ 0.00 \$ 0.00 \$ 0.00 \$ 0.00 \$ 0.00 \$ 0.00 \$ 0.00 \$ 0.00 \$ 0.00 \$ 24,784.00 Size | \$ 7,638
7,638
5
5
5
0
5
0
0
0
0
0
0
0
0
0
0
0
0
0 | Total \$ - <tr td=""> <tr td=""> <tr td=""> <tr <="" td=""><td>Subject Category RANGELAND DRY CROPLAND IRRIGATED CROP HAYLAND TAME PASTURE RIVER BOTTOM OTHER STATE/FEDERAL LEASE FARMSTEAD TOTAL Subject Improvements DWELLING REMOVAL OF OLD BUILDINGS O O O O O O O O O O O O O O O O O O O</td><td>Ad</td><td></td><td>% Total 0.00% 0.00% 0.00% 0.00% 0.00% 0.00% 0.00% 0.00% 0.00% 0.00% 0.00% 0.00% 0.00% 0.00% 0.00% 100.00% 100.00% 0.00% 0.00% 100.00% 0.00%</td><td>Value Per Acre \$ 0.00 \$ 0.00 \$ 0.00 \$ 0.00 \$ 0.00 \$ 0.00 \$ 0.00 \$ 0.00 \$ 0.00 \$ 0.00 \$ 0.00 \$ 0.00 \$ 24,784.00 \$ 8,788.65 \$ 45.00 (15,000.00) - - - - - - - - - - - - - - - - - - - - - - - - - - - - - - - - - </td><td>Total \$ 0 \$ 0 \$ 0 \$ 0 \$ 0 \$ 0 \$ 0 \$ 0 \$ 0 \$ 0 \$ 0 \$ 0 \$ 0 \$ 0 \$ 0 \$ 0 \$ 0 \$ 0 \$ 24,784 Contrib. Value \$ \$ 36,540 \$ 15,000) \$ - \$ - \$ - \$ - \$ - \$ - \$ - \$ - \$ - \$ - \$ - \$ - \$</td></tr><tr><td>Sale #4
Category
RANGELAND
DRY CROPLAND
IRRIGATED CROP
HAYLAND
TAME PASTURE
RIVER BOTTOM
OTHER
STATE/FEDERAL LEASE
FARMSTEAD
TOTAL
LAND MIX ADJUSTMENT
Sale #4 Improvements</td><td>Sa
Aci</td><td>res
-
-
-
-
-
-
-
5.8
5.80</td><td>Value Per Acre \$ 0.00 \$ 0.00 \$ 0.00 \$ 0.00 \$ 0.00 \$ 0.00 \$ 0.00 \$ 0.00 \$ 0.00 \$ 0.00 \$ 0.00 \$ 0.00 \$ 0.00 \$ 24,784.00 Size</td><td>\$ 7,638
7,638
5
5
5
0
5
0
0
0
0
0
0
0
0
0
0
0
0
0</td><td>Total \$ - <tr td=""> <tr td=""> \$</tr></tr></td><td>Subject Category RANGELAND DRY CROPLAND IRRIGATED CROP HAYLAND TAME PASTURE RIVER BOTTOM OTHER STATE/FEDERAL LEASE FARMSTEAD TOTAL Subject Improvements DWELLING REMOVAL OF OLD BUILDINGS O O O O O O O O O O O O O O O O O O O</td><td>Ad</td><td></td><td>% Total 0.00% 0.00% 0.00% 0.00% 0.00% 0.00% 0.00% 0.00% 0.00% 0.00% 0.00% 0.00% 0.00% 0.00% 0.00% 100.00% 100.00% 100.00% - <tr tr=""></tr></td><td>Value Per Acre \$ 0.00 \$ 0.00 \$ 0.00 \$ 0.00 \$ 0.00 \$ 0.00 \$ 0.00 \$ 0.00 \$ 0.00 \$ 0.00 \$ 0.00 \$ 0.00 \$ 24,784.00 \$ 8,788.65 \$ 8,788.65 \$ - - - - - - - - - - - - - - - - - - - - - - - - - - - - - - - - - - - -</td><td>Total \$ 0 \$ 0 \$ 0 \$ 0 \$ 0 \$ 0 \$ 0 \$ 0 \$ 0 \$ 0 \$ 0 \$ 0 \$ 0 \$ 0 \$ 0 \$ 0 \$ 0 \$ 0 \$ 24,784 Contrib. Value \$ \$ 36,540 \$ 15,000) \$ - \$ - \$ - \$ - \$ - \$ - \$ - \$ - \$ - \$ - \$ - \$ - \$</td></tr><tr><td>Sale
#4
Category
RANGELAND
DRY CROPLAND
IRRIGATED CROP
HAYLAND
TAME PASTURE
RIVER BOTTOM
OTHER
STATE/FEDERAL LEASE
FARMSTEAD
TOTAL
LAND MIX ADJUSTMENT
Sale #4 Improvements</td><td>Sa
Aci</td><td>res
-
-
-
-
-
-
-
5.8
5.80</td><td>Value Per Acre \$ 0.00 \$ 0.00 \$ 0.00 \$ 0.00 \$ 0.00 \$ 0.00 \$ 0.00 \$ 0.00 \$ 0.00 \$ 0.00 \$ 0.00 \$ 0.00 \$ 0.00 \$ 24,784.00 Size</td><td>\$ 7,638
7,638
5
5
5
0
5
0
0
0
0
0
0
0
0
0
0
0
0
0</td><td>Total \$ - <tr td=""> <tr td=""> \$</tr></tr></td><td>Subject Category RANGELAND DRY CROPLAND IRRIGATED CROP HAYLAND TAME PASTURE RIVER BOTTOM OTHER STATE/FEDERAL LEASE FARMSTEAD TOTAL Subject Improvements DWELLING REMOVAL OF OLD BUILDINGS O O O O O O O O O O O O O O O O O O O</td><td>Ad</td><td></td><td>% Total 0.00% 0.00% 0.00% 0.00% 0.00% 0.00% 0.00% 0.00% 0.00% 0.00% 0.00% 0.00% 0.00% 0.00% 0.00% 100.00% 100.00% 100.00% - <tr td="" ttable<=""></tr></td><td>Value Per Acre \$ 0.00 \$ 0.00 \$ 0.00 \$ 0.00 \$ 0.00 \$ 0.00 \$ 0.00 \$ 0.00 \$ 0.00 \$ 0.00 \$ 0.00 \$ 0.00 \$ 24,784.00 \$ 8,788.65 \$ 8,788.65 \$ - - - - - - - - - - - - - - - - - - - - - - - - - - - - - - - - - - - -</td><td>Total \$ 0 \$ 0 \$ 0 \$ 0 \$ 0 \$ 0 \$ 0 \$ 0 \$ 0 \$ 0 \$ 0 \$ 0 \$ 0 \$ 0 \$ 0 \$ 0 \$ 0 \$ 0 \$ 24,784 Contrib. Value \$ \$ 36,540 \$ 15,000) \$ - \$ - \$ - \$ - \$ - \$ - \$ - \$ - \$ - \$ - \$ - \$ - \$</td></tr><tr><td>Sale #4
Category
RANGELAND
DRY CROPLAND
IRRIGATED CROP
HAYLAND
TAME PASTURE
RIVER BOTTOM
OTHER
STATE/FEDERAL LEASE
FARMSTEAD
TOTAL
LAND MIX ADJUSTMENT
Sale #4 Improvements</td><td>Sa
Aci</td><td>res
-
-
-
-
-
-
-
5.8
5.80</td><td>Value Per Acre \$ 0.00 \$ 0.00 \$ 0.00 \$ 0.00 \$ 0.00 \$ 0.00 \$ 0.00 \$ 0.00 \$ 0.00 \$ 0.00 \$ 0.00 \$ 0.00 \$ 0.00 \$ 24,784.00 Size</td><td>\$ 7,638
7,638
5
5
5
0
5
0
0
0
0
0
0
0
0
0
0
0
0
0</td><td>Total \$ - <tr td=""> <tr td=""> \$</tr></tr></td><td>Subject Category RANGELAND DRY CROPLAND IRRIGATED CROP HAYLAND TAME PASTURE RIVER BOTTOM OTHER STATE/FEDERAL LEASE FARMSTEAD TOTAL Subject Improvements DWELLING REMOVAL OF OLD BUILDINGS O O O O O O O O O O O O O O O O O O O</td><td>Ad</td><td></td><td>% Total 0.00% 0.00% 0.00% 0.00% 0.00% 0.00% 0.00% 0.00% 0.00% 0.00% 0.00% 0.00% 0.00% 0.00% 0.00% 100.00% 100.00% 100.00% - <tr td="" ttable<=""></tr></td><td>Value Per Acre \$ 0.00 \$ 0.00 \$ 0.00 \$ 0.00 \$ 0.00 \$ 0.00 \$ 0.00 \$ 0.00 \$ 0.00 \$ 0.00 \$ 0.00 \$ 0.00 \$ 24,784.00 \$ 8,788.65 \$ 8,788.65 \$ - - - - - - - - - - - - - - - - - - - - - - - - - - - - - - - - - - - -</td><td>Total \$ 0 \$ 0 \$ 0 \$ 0 \$ 0 \$ 0 \$ 0 \$ 0 \$ 0 \$ 0 \$ 0 \$ 0 \$ 0 \$ 0 \$ 0 \$ 0 \$ 0 \$ 0 \$ 24,784 Contrib. Value \$ \$ 36,540 \$ 15,000) \$ - \$ - \$ - \$ - \$ - \$ - \$ - \$ - \$ - \$ - \$ - \$ - \$</td></tr></tr></tr></tr> | Subject Category RANGELAND DRY CROPLAND IRRIGATED CROP HAYLAND TAME PASTURE RIVER BOTTOM OTHER STATE/FEDERAL LEASE FARMSTEAD TOTAL Subject Improvements DWELLING REMOVAL OF OLD BUILDINGS O O O O O O O O O O O O O O O O O O O | Ad | | % Total 0.00% 0.00% 0.00% 0.00% 0.00% 0.00% 0.00% 0.00% 0.00% 0.00% 0.00% 0.00% 0.00% 0.00% 0.00% 100.00% 100.00% 0.00% 0.00% 100.00% 0.00% | Value Per Acre \$ 0.00 \$ 0.00 \$ 0.00 \$ 0.00 \$ 0.00 \$ 0.00 \$ 0.00 \$ 0.00 \$ 0.00 \$ 0.00 \$ 0.00 \$ 0.00 \$ 24,784.00 \$
8,788.65 \$ 45.00 (15,000.00) - - - - - - - - - - - - - - - - - - - - - - - - - - - - - - - - - | Total \$ 0 \$ 0 \$ 0 \$ 0 \$ 0 \$ 0 \$ 0 \$ 0 \$ 0 \$ 0 \$ 0 \$ 0 \$ 0 \$ 0 \$ 0 \$ 0 \$ 0 \$ 0 \$ 24,784 Contrib. Value \$ \$ 36,540 \$ 15,000) \$ - \$ - \$ - \$ - \$ - \$ - \$ - \$ - \$ - \$ - \$ - \$ - \$
 | Sale #4
Category
RANGELAND
DRY CROPLAND
IRRIGATED CROP
HAYLAND
TAME PASTURE
RIVER BOTTOM
OTHER
STATE/FEDERAL LEASE
FARMSTEAD
TOTAL
LAND MIX ADJUSTMENT
Sale #4 Improvements | Sa
Aci | res
-
-
-
-
-
-
-
5.8
5.80 | Value Per Acre \$ 0.00 \$ 0.00 \$ 0.00 \$ 0.00 \$ 0.00 \$ 0.00 \$ 0.00 \$ 0.00 \$ 0.00 \$ 0.00 \$ 0.00 \$ 0.00 \$ 0.00 \$ 24,784.00 Size | \$ 7,638
7,638
5
5
5
0
5
0
0
0
0
0
0
0
0
0
0
0
0
0 | Total \$ - <tr td=""> <tr td=""> \$</tr></tr> | Subject Category RANGELAND DRY CROPLAND IRRIGATED CROP HAYLAND TAME PASTURE RIVER BOTTOM OTHER STATE/FEDERAL LEASE FARMSTEAD TOTAL Subject Improvements DWELLING REMOVAL OF OLD BUILDINGS O O O O O O O O O O O O O O O O O O O | Ad | | % Total 0.00% 0.00% 0.00% 0.00% 0.00% 0.00% 0.00% 0.00% 0.00% 0.00%
 0.00% 0.00% 0.00% 0.00% 0.00% 100.00% 100.00% 100.00% - <tr tr=""></tr> | Value Per Acre \$ 0.00 \$ 0.00 \$ 0.00 \$ 0.00 \$ 0.00 \$ 0.00 \$ 0.00 \$ 0.00 \$ 0.00 \$ 0.00 \$ 0.00 \$ 0.00 \$ 24,784.00 \$ 8,788.65 \$ 8,788.65 \$ - - - - - - - - - - - - - - - - - - - - - - - - - - - - - - - - - - - - | Total \$ 0 \$ 0 \$ 0 \$ 0 \$ 0 \$ 0 \$ 0 \$ 0 \$ 0 \$ 0 \$ 0 \$ 0 \$ 0 \$ 0 \$ 0 \$ 0 \$ 0 \$ 0 \$ 24,784 Contrib. Value \$ \$ 36,540 \$ 15,000) \$ - \$ - \$ - \$ - \$ - \$ - \$ - \$ - \$ - \$ - \$ - \$ - \$ | Sale #4
Category
RANGELAND
DRY CROPLAND
IRRIGATED CROP
HAYLAND
TAME PASTURE
RIVER BOTTOM
OTHER
STATE/FEDERAL LEASE
FARMSTEAD
TOTAL
LAND MIX ADJUSTMENT
Sale #4 Improvements | Sa
Aci | res
-
-
-
-
-
-
-
5.8
5.80 | Value Per Acre \$ 0.00 \$ 0.00 \$ 0.00 \$ 0.00 \$ 0.00 \$ 0.00 \$ 0.00 \$ 0.00 \$ 0.00 \$ 0.00 \$ 0.00 \$ 0.00 \$ 0.00 \$ 24,784.00 Size | \$ 7,638
7,638
5
5
5
0
5
0
0
0
0
0
0
0
0
0
0
0
0
0 | Total \$ - <tr td=""> <tr td=""> \$</tr></tr> | Subject Category RANGELAND DRY CROPLAND IRRIGATED CROP HAYLAND TAME PASTURE RIVER BOTTOM OTHER STATE/FEDERAL LEASE FARMSTEAD TOTAL Subject Improvements DWELLING REMOVAL OF OLD BUILDINGS O O O O O O O O O O O O O O O O O O O | Ad | | % Total 0.00% 0.00% 0.00% 0.00% 0.00% 0.00% 0.00% 0.00% 0.00% 0.00% 0.00% 0.00% 0.00% 0.00% 0.00% 100.00% 100.00% 100.00% - <tr td="" ttable<=""></tr> | Value Per Acre \$ 0.00 \$ 0.00 \$ 0.00 \$ 0.00 \$ 0.00 \$ 0.00 \$ 0.00 \$ 0.00 \$ 0.00 \$ 0.00 \$ 0.00 \$ 0.00 \$ 24,784.00 \$ 8,788.65 \$ 8,788.65 \$ - - - - - - - - - - - - - - - - - - - - - - - - - - - - - - - - - - - - | Total \$ 0 \$ 0 \$ 0 \$ 0 \$ 0 \$ 0 \$ 0 \$ 0 \$ 0 \$ 0 \$ 0 \$ 0 \$ 0 \$ 0 \$ 0 \$ 0 \$ 0 \$ 0 \$ 24,784 Contrib. Value \$ \$ 36,540 \$ 15,000) \$ - \$ - \$ - \$ - \$ - \$ - \$ - \$ - \$ - \$ - \$ - \$ - \$ | Sale #4
Category
RANGELAND
DRY CROPLAND
IRRIGATED CROP
HAYLAND
TAME PASTURE
RIVER BOTTOM
OTHER
STATE/FEDERAL LEASE
FARMSTEAD
TOTAL
LAND MIX ADJUSTMENT
Sale #4 Improvements | Sa
Aci | res
-
-
-
-
-
-
-
5.8
5.80 | Value Per Acre \$ 0.00 \$ 0.00 \$ 0.00 \$ 0.00 \$ 0.00 \$ 0.00 \$ 0.00 \$ 0.00 \$ 0.00 \$ 0.00 \$ 0.00 \$ 0.00 \$ 0.00 \$ 24,784.00 Size | \$ 7,638
7,638
5
5
5
0
5
0
0
0
0
0
0
0
0
0
0
0
0
0 | Total \$ - \$
 - \$ - \$ - \$ - \$ - \$ - \$ - \$ - <tr td=""> <tr td=""> \$</tr></tr> | Subject Category RANGELAND DRY CROPLAND IRRIGATED CROP HAYLAND TAME PASTURE RIVER BOTTOM OTHER STATE/FEDERAL LEASE FARMSTEAD TOTAL Subject Improvements DWELLING REMOVAL OF OLD BUILDINGS O O O O O O O O O O O O O O O O O O O | Ad | | % Total 0.00% 0.00% 0.00% 0.00% 0.00% 0.00% 0.00% 0.00% 0.00% 0.00% 0.00% 0.00% 0.00% 0.00% 0.00% 100.00% 100.00% 100.00% - <tr td="" ttable<=""></tr> | Value Per Acre \$ 0.00 \$ 0.00 \$ 0.00 \$ 0.00 \$ 0.00 \$ 0.00 \$ 0.00 \$ 0.00 \$ 0.00 \$ 0.00 \$ 0.00 \$ 0.00 \$ 24,784.00 \$ 8,788.65 \$ 8,788.65 \$ - - - - - - - - - - - - - - - - - - - - - - - - - - - - - - - - - - - - | Total \$ 0 \$ 0 \$ 0 \$ 0 \$ 0 \$ 0 \$ 0 \$ 0 \$ 0 \$ 0 \$ 0 \$ 0 \$ 0 \$ 0 \$ 0 \$ 0 \$ 0 \$ 0 \$ 24,784 Contrib. Value \$ \$ 36,540 \$ 15,000) \$ - \$ - \$ - \$ - \$ - \$ - \$ - \$ - \$ - \$ - \$ - \$ - \$ | | | | | | |
| Subject Category RANGELAND DRY CROPLAND IRRIGATED CROP HAYLAND TAME PASTURE RIVER BOTTOM OTHER STATE/FEDERAL LEASE FARMSTEAD TOTAL Subject Improvements DWELLING REMOVAL OF OLD BUILDINGS 0 0 0 0 0 0 0 0 0 0 0 0 0 0 0 0 0 0 0 | Ad | | % Total 0.00% 0.00% 0.00% 0.00% 0.00% 0.00% 100.00% 100.00% Size 812 1 - | Value Per Acre \$ 0.00 \$ 0.00 \$ 0.00 \$ 0.00 \$ 0.00 \$ 0.00 \$ 0.00 \$ 0.00 \$ 0.00 \$ 0.00 \$ 0.00 \$ 0.00 \$ 0.00 \$ 0.00 \$ 24,784.00 \$ 8,788.65 \$ 45.00 (15,000.00) - - - - - - - - - - - - - - - | Total \$ 0 \$ 0 \$ 0 \$ 0 \$ 0 \$ 0 \$ 0 \$ 0 \$ 0 \$ 0 \$ 0 \$ 0 \$ 0 \$ 0 \$ 24,784 Contrib. Value \$ \$ 24,784 Contrib. Value \$ \$ - \$ - \$ - \$ - \$ - \$ - \$ - \$ - \$ - \$ - \$ - \$ - \$ - \$ - \$ - \$ - \$ -

 | | | | | | | | | | | |
 | | | | | |
 | | | | |
 |
 | | | | | | | | | | | | | | | | | | | |
 | | | | | | | | | | | | | | | | | | | |
 | | | | | | | | | | | | |
| Sale #4
Category
RANGELAND
DRY CROPLAND
IRRIGATED CROP
HAYLAND
TAME PASTURE
RIVER BOTTOM
OTHER
STATE/FEDERAL LEASE
FARMSTEAD
TOTAL
LAND MIX ADJUSTMENT
Sale #4 Improvements | Sa
Aci | res
-
-
-
-
-
-
-
5.8
5.80 | Value Per Acre \$ 0.00 \$ 0.00 \$ 0.00 \$ 0.00 \$ 0.00 \$ 0.00 \$ 0.00 \$ 0.00 \$ 0.00 \$ 0.00 \$ 0.00 \$ 0.00 \$ 0.00 \$ 24,784.00 Size | \$ 7,638
7,638
5
5
5
0
5
0
0.00
0.00
0.00
0.00
0.00
0.00
0.00
0.00
0.00
0.00
0.00
0.00
0.00
0.00
0.00
0.00
0.00
0.00
0.00
0.00
0.00
0.00
0.00
0.00
0.00
0.00
0.00
0.00
0.00
0.00
0.00
0.00
0.00
0.00
0.00
0.00
0.00
0.00
0.00
0.00
0.00
0.00
0.00
0.00
0.00
0.00
0.00
0.00
0.00
0.00
0.00
0.00
0.00
0.00
0.00
0.00
0.00
0.00
0.00
0.00
0.00
0.00
0.00
0.00
0.00
0.00
0.00
0.00
0.00
0.00
0.00
0.00
0.00
0.00
0.00
0.00
0.00
0.00
0.00
0.00
0.00
0.00
0.00
0.00
0.00
0.00
0.00
0.00
0.00
0.00
0.00
0.00
0.00
0.00
0.00
0.00
0.00
0.00
0.00
0.00
0.00
0.00
0.00
0.00
0.00
0.00
0.00
0.00
0.00
0.00
0.00
0.00
0.00
0.00
0.00
0.00
0.00
0.00
0.00
0.00
0.00
0.00
0.00
0.00
0.00
0.00
0.00
0.00
0.00
0.00
0.00
0.00
0.00
0.00
0.00
0.00
0.00
0.00
0.00
0.00
0.00
0.00
0.00
0.00
0.00
0.00
0.00
0.00
0.00
0.00
0.00
0.00
0.00
0.00
0.00
0.00
0.00
0.00
0.00
0.00
0.00
0.00
0.00
0.00
0.00
0.00
0.00
0.00
0.00
0.00
0.00
0.00
0.00
0.00
0.00
0.00
0.00
0.00
0.00
0.00
0.00
0.00
0.00
0.00
0.00
0.00
0.00
0.00
0.00
0.00
0.00
0.00
0.00
0.00
0.00
0.00
0.00
0.00
0.00
0.00
0.00
0.00
0.00
0.00
0.00
0.00
0.00
0.00
0.00
0.00
0.00
0.00
0.00
0.00
0.00
0.00
0.00
0.00
0.00
0.00
0.00
0.00
0.00
0.00
0.00
0.00
0.00
0.00
0.00
0.00
0.00
0.00
0.00
0.00
0.00
0.00
0.00
0.00
0.00
0.00
0.00
0.00
0.00
0.00
0.00
0.00
0.00
0.00
0.00
0.00
0.00
0.00
0.00
0.00
0.00
0.00
0.00
0.00
0.00
0.00
0.00
0.00
0.00
0.00
0.00
0.00
0.00
0.00
0.00
0.00
0.00
0.00
0.00
0.00
0.00
0.00
0.00
0.00
0.00
0.00
0.00
0.00
0.00
0.00
0.00
0.00
0.00
0.00
0.00
0.00
0.00
0.00
0.00
0.00
0.00
0.00
0.00
0.00
0.00
0.00
0.00
0.00
0.00
0.00
0.00
0.00
0.00
0.00
0.00
0.00
0.00
0.00
0.00
0.00
0.00
0.00
0.00
0.00
0.00
0.00
0.00
0.00
0.00
0.00
0.00
0.00
0.00
0.00
0.00
0.00
0.00
0.00
0.00
0.00
0.00
0. | Total \$ - <tr td=""> <tr td=""> \$</tr></tr>

 | Subject Category RANGELAND DRY CROPLAND IRRIGATED CROP HAYLAND TAME PASTURE RIVER BOTTOM OTHER STATE/FEDERAL LEASE FARMSTEAD TOTAL Subject Improvements DWELLING REMOVAL OF OLD BUILDINGS 00 00 00 00 00 00 00 00 00 00 00 00 00 | Ad | | % Total 0.00% 0.00% 0.00% 0.00% 0.00% 0.00% 0.00% 0.00% 0.00% 0.00% 0.00% 0.00% 0.00% 100.00% 100.00% - | Value Per Acre \$ 0.00 \$ 0.00 \$ 0.00 \$ 0.00 \$ 0.00 \$ 0.00 \$ 0.00 \$ 0.00 \$ 0.00 \$ 0.00 \$ 0.00 \$ 0.00 \$ 24,784.00 \$ 8,788.65 \$ 45.00 (15,000.00) - - - - - - - - - - - - - - - - - - - - - - - - - - - - - | Total \$ 0 \$ 0 \$ 0 \$ 0 \$ 0 \$ 0 \$ 0 \$ 0 \$ 0 \$ 0 \$ 0 \$ 0 \$ 0 \$ 0 \$ 0 \$ 0 \$ 24,784 Contrib. Value \$ \$ 36,540 \$ - \$ - \$ - \$ - \$ - \$ - \$ - \$ - \$ - \$ - \$ - \$ - \$ - \$ - \$ - \$ - \$ - \$ - <tr table=""></tr> | | | | | |
 | | | | | |
 | | | | |
 |
 | | | | | | | | | | | | | | | | | | | |
 | | | | | | | | | | | | | | | | | | | |
 | | | | | | | | | | | | |
| | | | | |

 | | | | | | | | | | | |
 | | | | | |
 | | | | |
 |
 | | | | | | | | | | | | | | | | | | | |
 | | | | | | | | | | | | | | | | | | | |
 | | | | | | | | | | | | |
| | | | | |

 | | | | | | | | | | | |
 | | | | | |
 | | | | |
 |
 | | | | | | | | | | | | | | | | | | | |
 | | | | | | | | | | | | | | | | | | | |
 | | | | | | | | | | | | |
| | | | | |

 | | | | | | | | | | | |
 | | | | | |
 | | | | |
 |
 | | | | | | | | | | | | | | | | | | | |
 | | | | | | | | | | | | | | | | | | | |
 | | | | | | | | | | | | |
| Sale #4
Category
RANGELAND
DRY CROPLAND
IRRIGATED CROP
HAYLAND
TAME PASTURE
RIVER BOTTOM
OTHER
STATE/FEDERAL LEASE
FARMSTEAD
TOTAL
LAND MIX ADJUSTMENT
Sale #4 Improvements | Sa
Aci | res
-
-
-
-
-
-
-
5.8
5.80 | Value Per Acre \$ 0.00 \$ 0.00 \$ 0.00 \$ 0.00 \$ 0.00 \$ 0.00 \$ 0.00 \$ 0.00 \$ 0.00 \$ 0.00 \$ 0.00 \$ 0.00 \$ 0.00 \$ 24,784.00 Size | \$ 7,638
7,638
5
5
5
0
5
0
0
0
0
0
0
0
0
0
0
0
0
0 | Total \$ - <tr td=""> <tr td=""> <tr td=""> <tr <="" td=""><td>Subject Category RANGELAND DRY CROPLAND IRRIGATED CROP HAYLAND TAME PASTURE RIVER BOTTOM OTHER STATE/FEDERAL LEASE FARMSTEAD TOTAL Subject Improvements DWELLING REMOVAL OF OLD BUILDINGS O O O O O O O O O O O O O O O O O O O</td><td>Ad</td><td></td><td>% Total 0.00% 0.00% 0.00% 0.00% 0.00% 0.00% 0.00% 0.00% 0.00% 0.00% 0.00% 0.00% 0.00% 0.00% 0.00% 100.00% 100.00% 0.00% 0.00% 100.00% 0.00%</td><td>Value Per Acre \$ 0.00 \$ 0.00 \$ 0.00 \$ 0.00 \$ 0.00 \$ 0.00 \$ 0.00 \$ 0.00 \$ 0.00 \$ 0.00 \$ 0.00 \$ 0.00 \$ 24,784.00 \$ 8,788.65 \$ 45.00 (15,000.00) - - - - - - - - - - - - - - - - - - - - - - - - - - - - - - - - - </td><td>Total \$ 0 \$ 0 \$ 0 \$ 0 \$ 0 \$ 0 \$ 0 \$ 0 \$ 0 \$ 0 \$ 0 \$ 0 \$ 0 \$ 0 \$ 0 \$ 0 \$ 0 \$ 0 \$ 24,784 Contrib. Value \$ \$ 36,540 \$ 15,000) \$ - \$ - \$ - \$ - \$ - \$ - \$ - \$ - \$ - \$ - \$ - \$ - \$</td></tr><tr><td>Sale #4
Category
RANGELAND
DRY CROPLAND
IRRIGATED CROP
HAYLAND
TAME PASTURE
RIVER BOTTOM
OTHER
STATE/FEDERAL LEASE
FARMSTEAD
TOTAL
LAND MIX ADJUSTMENT
Sale #4 Improvements</td><td>Sa
Aci</td><td>res
-
-
-
-
-
-
-
5.8
5.80</td><td>Value Per Acre \$ 0.00 \$ 0.00 \$ 0.00 \$ 0.00 \$ 0.00 \$ 0.00 \$ 0.00 \$ 0.00 \$ 0.00 \$ 0.00 \$ 0.00 \$ 0.00 \$ 0.00 \$ 24,784.00 Size</td><td>\$ 7,638
7,638
5
5
5
0
5
0
0
0
0
0
0
0
0
0
0
0
0
0</td><td>Total \$ - <tr td=""> <tr td=""> \$</tr></tr></td><td>Subject Category RANGELAND DRY CROPLAND IRRIGATED CROP HAYLAND TAME PASTURE RIVER BOTTOM OTHER STATE/FEDERAL LEASE FARMSTEAD TOTAL Subject Improvements DWELLING REMOVAL OF OLD BUILDINGS O O O O O O O O O O O O O O O O O O O</td><td>Ad</td><td></td><td>% Total 0.00% 0.00% 0.00% 0.00% 0.00% 0.00% 0.00% 0.00% 0.00% 0.00% 0.00% 0.00% 0.00% 0.00% 0.00% 100.00% 100.00% 100.00% - <tr tr=""></tr></td><td>Value Per Acre
\$ 0.00 \$ 0.00 \$ 0.00 \$ 0.00 \$ 0.00 \$ 0.00 \$ 0.00 \$ 0.00 \$ 0.00 \$ 0.00 \$ 0.00 \$ 0.00 \$ 24,784.00 \$ 8,788.65 \$ 8,788.65 \$ - - - - - - - - - - - - - - - - - - - - - - - - - - - - - - - - - - - -</td><td>Total \$ 0 \$ 0 \$ 0 \$ 0 \$ 0 \$ 0 \$ 0 \$ 0 \$ 0 \$ 0 \$ 0 \$ 0 \$ 0 \$ 0 \$ 0 \$ 0 \$ 0 \$ 0 \$ 24,784 Contrib. Value \$ \$ 36,540 \$ 15,000) \$ - \$ - \$ - \$ - \$ - \$ - \$ - \$ - \$ - \$ - \$ - \$ - \$</td></tr><tr><td>Sale #4
Category
RANGELAND
DRY CROPLAND
IRRIGATED CROP
HAYLAND
TAME PASTURE
RIVER BOTTOM
OTHER
STATE/FEDERAL LEASE
FARMSTEAD
TOTAL
LAND MIX ADJUSTMENT
Sale #4 Improvements</td><td>Sa
Aci</td><td>res
-
-
-
-
-
-
-
5.8
5.80</td><td>Value Per Acre \$ 0.00 \$ 0.00 \$ 0.00 \$ 0.00 \$ 0.00 \$ 0.00 \$ 0.00 \$ 0.00 \$ 0.00 \$ 0.00 \$ 0.00 \$ 0.00 \$ 0.00 \$ 24,784.00 Size</td><td>\$ 7,638
7,638
5
5
5
0
5
0
0
0
0
0
0
0
0
0
0
0
0
0</td><td>Total \$ - <tr td=""> <tr td=""> \$</tr></tr></td><td>Subject Category RANGELAND DRY CROPLAND IRRIGATED CROP HAYLAND TAME PASTURE RIVER BOTTOM OTHER STATE/FEDERAL LEASE FARMSTEAD TOTAL Subject Improvements DWELLING REMOVAL OF OLD BUILDINGS O O O O O O O O O O O O O O O O O O O</td><td>Ad</td><td></td><td>% Total 0.00% 0.00% 0.00% 0.00% 0.00% 0.00% 0.00% 0.00% 0.00% 0.00% 0.00% 0.00% 0.00% 0.00% 0.00% 100.00% 100.00% 100.00% - <tr td="" ttable<=""></tr></td><td>Value Per Acre \$ 0.00 \$ 0.00 \$ 0.00 \$ 0.00 \$ 0.00 \$ 0.00 \$ 0.00 \$ 0.00 \$ 0.00 \$ 0.00 \$ 0.00 \$ 0.00 \$ 24,784.00 \$ 8,788.65 \$ 8,788.65 \$ - - - - - - - - - - - - - - - - - - - - - - - - - - - - - - - - - - - -</td><td>Total \$ 0 \$ 0 \$ 0 \$ 0 \$ 0 \$ 0 \$ 0 \$ 0 \$ 0 \$ 0 \$ 0 \$ 0 \$ 0 \$ 0 \$ 0 \$ 0 \$ 0 \$ 0 \$ 24,784 Contrib. Value \$ \$ 36,540 \$ 15,000) \$ - \$ - \$ - \$ - \$ - \$ - \$ - \$ - \$ - \$ - \$ - \$ - \$</td></tr><tr><td>Sale #4
Category
RANGELAND
DRY CROPLAND
IRRIGATED CROP
HAYLAND
TAME PASTURE
RIVER BOTTOM
OTHER
STATE/FEDERAL LEASE
FARMSTEAD
TOTAL
LAND MIX ADJUSTMENT
Sale #4 Improvements</td><td>Sa
Aci</td><td>res
-
-
-
-
-
-
-
5.8
5.80</td><td>Value Per Acre \$ 0.00 \$ 0.00 \$ 0.00 \$ 0.00 \$ 0.00 \$ 0.00 \$ 0.00 \$ 0.00 \$ 0.00 \$ 0.00 \$ 0.00 \$ 0.00 \$ 0.00 \$ 24,784.00 Size</td><td>\$ 7,638
7,638
5
5
5
0
5
0
0
0
0
0
0
0
0
0
0
0
0
0</td><td>Total \$ - <tr td=""> <tr td=""> \$</tr></tr></td><td>Subject Category RANGELAND DRY CROPLAND IRRIGATED CROP HAYLAND TAME PASTURE RIVER BOTTOM OTHER STATE/FEDERAL LEASE FARMSTEAD TOTAL Subject Improvements DWELLING REMOVAL OF OLD BUILDINGS O O O O O O O O O O O O O O O O O O O</td><td>Ad</td><td></td><td>% Total 0.00% 0.00% 0.00% 0.00% 0.00% 0.00% 0.00% 0.00% 0.00% 0.00% 0.00% 0.00% 0.00% 0.00% 0.00% 100.00% 100.00% 100.00% - <tr td="" ttable<=""></tr></td><td>Value Per Acre \$ 0.00 \$ 0.00 \$ 0.00 \$ 0.00 \$ 0.00 \$ 0.00 \$ 0.00 \$ 0.00 \$ 0.00 \$ 0.00 \$ 0.00 \$ 0.00 \$ 24,784.00 \$ 8,788.65 \$ 8,788.65 \$ - - - - - - - - - - - - - - - - - - - - - - - - - - - - - - - - - - - -</td><td>Total \$ 0 \$ 0 \$ 0 \$ 0 \$ 0 \$ 0 \$ 0 \$ 0 \$ 0 \$ 0 \$ 0 \$ 0 \$ 0 \$ 0 \$ 0 \$ 0 \$ 0 \$ 0 \$ 24,784 Contrib. Value \$ \$ 36,540 \$ 15,000) \$ - \$ - \$ - \$ - \$ -
 \$ - \$ - \$ - \$ - \$ - \$ - \$ - \$</td></tr></tr></tr></tr>
 | Subject Category RANGELAND DRY CROPLAND IRRIGATED CROP HAYLAND TAME PASTURE RIVER BOTTOM OTHER STATE/FEDERAL LEASE FARMSTEAD TOTAL Subject Improvements DWELLING REMOVAL OF OLD BUILDINGS O O O O O O O O O O O O O O O O O O O | Ad | | % Total 0.00% 0.00% 0.00% 0.00% 0.00% 0.00% 0.00% 0.00% 0.00% 0.00% 0.00% 0.00% 0.00% 0.00% 0.00% 100.00% 100.00% 0.00% 0.00% 100.00% 0.00% | Value Per Acre \$ 0.00 \$ 0.00 \$ 0.00 \$ 0.00 \$ 0.00 \$ 0.00 \$ 0.00 \$ 0.00 \$ 0.00 \$ 0.00 \$ 0.00 \$ 0.00 \$ 24,784.00 \$ 8,788.65 \$ 45.00 (15,000.00) - - - - - - - - - - - - - - - - - - - - - - - - - - - - - - - - - | Total \$ 0 \$ 0 \$ 0 \$ 0 \$ 0 \$ 0 \$ 0 \$ 0 \$ 0 \$ 0 \$ 0 \$ 0 \$ 0 \$ 0 \$ 0 \$ 0 \$ 0 \$ 0 \$ 24,784 Contrib. Value \$ \$ 36,540 \$ 15,000) \$ - \$ - \$ - \$ - \$ - \$ - \$ - \$ - \$ - \$ - \$ - \$ - \$ | Sale #4
Category
RANGELAND
DRY CROPLAND
IRRIGATED CROP
HAYLAND
TAME PASTURE
RIVER BOTTOM
OTHER
STATE/FEDERAL LEASE
FARMSTEAD
TOTAL
LAND MIX ADJUSTMENT
Sale #4 Improvements | Sa
Aci | res
-
-
-
-
-
-
-
5.8
5.80 | Value Per Acre \$ 0.00 \$ 0.00 \$ 0.00 \$ 0.00 \$ 0.00 \$ 0.00 \$ 0.00 \$ 0.00 \$ 0.00 \$ 0.00 \$ 0.00 \$ 0.00 \$ 0.00 \$ 24,784.00 Size | \$ 7,638
7,638
5
5
5
0
5
0
0
0
0
0
0
0
0
0
0
0
0
0 | Total \$ -
 \$ - \$ - \$ - \$ - \$ - \$ - \$ - \$ - \$ - \$ - \$ - \$ - \$ - \$ - <tr td=""> <tr td=""> \$</tr></tr> | Subject Category RANGELAND DRY CROPLAND IRRIGATED CROP HAYLAND TAME PASTURE RIVER BOTTOM OTHER STATE/FEDERAL LEASE FARMSTEAD TOTAL Subject Improvements DWELLING REMOVAL OF OLD BUILDINGS O O O O O O O O O O O O O O O O O O O | Ad | | % Total 0.00% 0.00% 0.00% 0.00% 0.00% 0.00% 0.00% 0.00% 0.00% 0.00% 0.00% 0.00% 0.00% 0.00% 0.00% 100.00% 100.00% 100.00% - <tr tr=""></tr> | Value Per Acre \$ 0.00 \$ 0.00 \$ 0.00 \$ 0.00 \$ 0.00 \$ 0.00 \$ 0.00 \$ 0.00 \$ 0.00 \$ 0.00 \$ 0.00 \$ 0.00 \$ 24,784.00 \$ 8,788.65 \$ 8,788.65 \$ - - - - - - - - - - - - - - - - - - - - - - - - - - - - - - - - - - - - | Total \$ 0 \$ 0 \$ 0 \$ 0 \$ 0 \$ 0 \$ 0 \$ 0 \$ 0 \$ 0 \$ 0 \$ 0 \$ 0 \$ 0 \$ 0 \$ 0 \$ 0 \$ 0 \$ 24,784 Contrib. Value \$ \$ 36,540 \$ 15,000) \$ - \$ - \$ - \$ - \$ - \$ - \$ - \$ - \$ - \$ - \$ - \$ - \$
 | Sale #4
Category
RANGELAND
DRY CROPLAND
IRRIGATED CROP
HAYLAND
TAME PASTURE
RIVER BOTTOM
OTHER
STATE/FEDERAL LEASE
FARMSTEAD
TOTAL
LAND MIX ADJUSTMENT
Sale #4 Improvements | Sa
Aci | res
-
-
-
-
-
-
-
5.8
5.80 | Value Per Acre \$ 0.00 \$ 0.00 \$ 0.00 \$ 0.00 \$ 0.00 \$ 0.00 \$ 0.00 \$ 0.00 \$ 0.00 \$ 0.00 \$ 0.00 \$ 0.00 \$ 0.00 \$ 24,784.00 Size | \$ 7,638
7,638
5
5
5
0
5
0
0
0
0
0
0
0
0
0
0
0
0
0
 | Total \$ - <tr td=""> <tr td=""> \$</tr></tr>
 | Subject Category RANGELAND DRY CROPLAND IRRIGATED CROP HAYLAND TAME PASTURE RIVER BOTTOM OTHER STATE/FEDERAL LEASE FARMSTEAD TOTAL Subject Improvements DWELLING REMOVAL OF OLD BUILDINGS O O O O O O O O O O O O O O O O O O O | Ad | | % Total 0.00% 0.00% 0.00% 0.00% 0.00% 0.00% 0.00% 0.00% 0.00% 0.00% 0.00% 0.00% 0.00% 0.00% 0.00% 100.00% 100.00% 100.00% - <tr td="" ttable<=""></tr> | Value Per Acre \$ 0.00 \$ 0.00 \$ 0.00 \$ 0.00 \$ 0.00 \$ 0.00 \$ 0.00 \$ 0.00 \$ 0.00 \$ 0.00 \$ 0.00 \$ 0.00 \$ 24,784.00 \$ 8,788.65 \$ 8,788.65 \$ - - - - - - - - - - - - - - - - - - - - - - - - - - - - - - - - - - - - | Total \$ 0 \$ 0 \$ 0 \$ 0 \$ 0 \$ 0 \$ 0 \$ 0 \$ 0 \$ 0 \$ 0 \$ 0 \$ 0 \$ 0 \$ 0 \$ 0 \$ 0 \$ 0 \$ 24,784 Contrib. Value \$ \$ 36,540 \$ 15,000) \$ - \$ - \$ - \$ - \$ - \$ - \$ - \$ - \$ - \$ - \$ - \$ - \$ | Sale #4
Category
RANGELAND
DRY CROPLAND
IRRIGATED CROP
HAYLAND
TAME PASTURE
RIVER BOTTOM
OTHER
STATE/FEDERAL LEASE
FARMSTEAD
TOTAL
LAND MIX ADJUSTMENT
Sale #4 Improvements | Sa
Aci | res
-
-
-
-
-
-
-
5.8
5.80 | Value Per Acre \$ 0.00 \$ 0.00 \$ 0.00 \$ 0.00 \$ 0.00 \$ 0.00 \$ 0.00 \$ 0.00 \$ 0.00
 \$ 0.00 \$ 0.00 \$ 0.00 \$ 0.00 \$ 24,784.00 Size | \$ 7,638
7,638
5
5
5
0
5
0
0
0
0
0
0
0
0
0
0
0
0
0 | Total \$ - <tr td=""> <tr td=""> \$</tr></tr> | Subject Category RANGELAND DRY CROPLAND IRRIGATED CROP HAYLAND TAME PASTURE RIVER BOTTOM OTHER STATE/FEDERAL LEASE FARMSTEAD TOTAL Subject Improvements DWELLING REMOVAL OF OLD BUILDINGS O O O O O O O O O O O O O O O O O O O | Ad | | % Total 0.00% 0.00% 0.00% 0.00% 0.00% 0.00% 0.00% 0.00% 0.00% 0.00% 0.00% 0.00% 0.00% 0.00% 0.00% 100.00% 100.00% 100.00% - <tr td="" ttable<=""></tr> | Value Per Acre \$ 0.00 \$ 0.00 \$ 0.00 \$ 0.00 \$ 0.00 \$ 0.00 \$ 0.00 \$ 0.00 \$ 0.00 \$ 0.00 \$ 0.00 \$ 0.00 \$ 24,784.00 \$ 8,788.65 \$ 8,788.65 \$ - - - - - - - - - - - - - - - - - - - - - - - - - - - - - - - - - - - - | Total \$ 0 \$ 0 \$ 0 \$ 0 \$ 0 \$ 0 \$ 0 \$ 0 \$ 0 \$ 0 \$ 0 \$ 0 \$ 0 \$ 0 \$ 0 \$ 0 \$ 0 \$ 0 \$ 24,784 Contrib. Value \$ \$ 36,540 \$ 15,000) \$ - \$ - \$ - \$ - \$ - \$ - \$ - \$ - \$ - \$ - \$ - \$ - \$ | | | | | | | | | | | |
 | | | | | | | | | | | | |
| Subject Category RANGELAND DRY CROPLAND IRRIGATED CROP HAYLAND TAME PASTURE RIVER BOTTOM OTHER STATE/FEDERAL LEASE FARMSTEAD TOTAL Subject Improvements DWELLING REMOVAL OF OLD BUILDINGS O O O O O O O O O O O O O O O O O O O | Ad | | % Total 0.00% 0.00% 0.00% 0.00% 0.00% 0.00% 0.00% 0.00% 0.00% 0.00% 0.00% 0.00% 0.00% 0.00% 0.00% 100.00% 100.00% 0.00% 0.00% 100.00% 0.00% | Value Per Acre \$ 0.00 \$ 0.00 \$ 0.00 \$ 0.00 \$ 0.00 \$ 0.00 \$ 0.00 \$ 0.00 \$ 0.00 \$ 0.00 \$ 0.00 \$ 0.00 \$ 24,784.00 \$ 8,788.65 \$ 45.00 (15,000.00) - - - - - - - - - - - - - - - - - - - - - - - - - - - - - - - - - | Total \$ 0 \$ 0 \$ 0 \$ 0 \$ 0 \$ 0 \$ 0 \$ 0 \$ 0 \$ 0 \$ 0 \$ 0 \$ 0 \$ 0 \$ 0 \$ 0 \$ 0 \$ 0 \$ 24,784 Contrib. Value \$ \$ 36,540 \$ 15,000) \$ - \$ - \$ - \$ - \$ - \$ - \$ - \$ - \$ - \$ - \$ - \$ - \$

 | Sale #4
Category
RANGELAND
DRY CROPLAND
IRRIGATED CROP
HAYLAND
TAME PASTURE
RIVER BOTTOM
OTHER
STATE/FEDERAL LEASE
FARMSTEAD
TOTAL
LAND MIX ADJUSTMENT
Sale #4 Improvements | Sa
Aci | res
-
-
-
-
-
-
-
5.8
5.80 | Value Per Acre \$ 0.00 \$ 0.00 \$ 0.00 \$ 0.00 \$ 0.00 \$ 0.00 \$ 0.00 \$ 0.00 \$ 0.00 \$ 0.00 \$ 0.00 \$ 0.00 \$ 0.00 \$ 24,784.00 Size | \$ 7,638
7,638
5
5
5
0
5
0
0
0
0
0
0
0
0
0
0
0
0
0 | Total \$ - <tr td=""> <tr td=""> \$</tr></tr> | Subject Category RANGELAND DRY CROPLAND IRRIGATED CROP HAYLAND TAME PASTURE RIVER BOTTOM OTHER STATE/FEDERAL LEASE FARMSTEAD TOTAL Subject Improvements DWELLING REMOVAL OF OLD BUILDINGS O O O O O O O O O O O O O O O O O O O | Ad | | % Total 0.00% 0.00% 0.00% 0.00% 0.00% 0.00% 0.00% 0.00% 0.00% 0.00% 0.00% 0.00% 0.00% 0.00% 0.00% 100.00% 100.00% 100.00% - <tr tr=""></tr> | Value Per Acre \$ 0.00 \$ 0.00 \$ 0.00 \$ 0.00 \$ 0.00 \$ 0.00 \$ 0.00 \$ 0.00 \$ 0.00 \$ 0.00 \$ 0.00 \$ 0.00 \$ 24,784.00 \$ 8,788.65 \$ 8,788.65 \$ - - - - - - - - - - - - - - - - - - - - - - - - - - - - - - - - - - - - | Total \$ 0 \$ 0 \$ 0 \$ 0 \$ 0 \$ 0 \$ 0 \$ 0 \$ 0 \$ 0 \$ 0 \$ 0 \$ 0 \$ 0 \$ 0 \$ 0 \$ 0 \$ 0 \$ 24,784 Contrib.
Value \$ \$ 36,540 \$ 15,000) \$ - \$ - \$ - \$ - \$ - \$ - \$ - \$ - \$ - \$ - \$ - \$ - \$ | Sale #4
Category
RANGELAND
DRY CROPLAND
IRRIGATED CROP
HAYLAND
TAME PASTURE
RIVER BOTTOM
OTHER
STATE/FEDERAL LEASE
FARMSTEAD
TOTAL
LAND MIX ADJUSTMENT
Sale #4 Improvements | Sa
Aci | res
-
-
-
-
-
-
-
5.8
5.80 | Value Per Acre \$ 0.00 \$ 0.00 \$ 0.00 \$ 0.00 \$ 0.00 \$ 0.00 \$ 0.00 \$ 0.00 \$ 0.00 \$ 0.00 \$ 0.00 \$ 0.00 \$ 0.00 \$ 24,784.00 Size | \$ 7,638
7,638
5
5
5
0
5
0
0
0
0
0
0
0
0
0
0
0
0
0 | Total \$ - <tr td=""> <tr td=""> \$</tr></tr>
 | Subject Category RANGELAND DRY CROPLAND IRRIGATED CROP HAYLAND TAME PASTURE RIVER BOTTOM OTHER STATE/FEDERAL LEASE FARMSTEAD TOTAL Subject Improvements DWELLING REMOVAL OF OLD BUILDINGS O O O O O O O O O O O O O O O O O O O | Ad | | % Total 0.00% 0.00% 0.00% 0.00% 0.00% 0.00% 0.00% 0.00% 0.00% 0.00% 0.00% 0.00% 0.00% 0.00% 0.00% 100.00% 100.00% 100.00% - <tr td="" ttable<=""></tr> | Value Per Acre \$ 0.00 \$ 0.00 \$ 0.00 \$ 0.00 \$ 0.00 \$ 0.00 \$ 0.00 \$ 0.00 \$ 0.00 \$ 0.00 \$ 0.00 \$ 0.00 \$ 24,784.00 \$
8,788.65 \$ 8,788.65 \$ - - - - - - - - - - - - - - - - - - - - - - - - - - - - - - - - - - - - | Total \$ 0 \$ 0 \$ 0 \$ 0 \$ 0 \$ 0 \$ 0 \$ 0 \$ 0 \$ 0 \$ 0 \$ 0 \$ 0 \$ 0 \$ 0 \$ 0 \$ 0 \$ 0 \$ 24,784 Contrib. Value \$ \$ 36,540 \$ 15,000) \$ - \$ - \$ - \$ - \$ - \$ - \$ - \$ - \$ - \$ - \$ - \$ - \$
 | Sale #4
Category
RANGELAND
DRY CROPLAND
IRRIGATED CROP
HAYLAND
TAME PASTURE
RIVER BOTTOM
OTHER
STATE/FEDERAL LEASE
FARMSTEAD
TOTAL
LAND MIX ADJUSTMENT
Sale #4 Improvements | Sa
Aci | res
-
-
-
-
-
-
-
5.8
5.80 | Value Per Acre \$ 0.00 \$ 0.00 \$ 0.00 \$ 0.00 \$ 0.00 \$ 0.00 \$ 0.00 \$ 0.00 \$ 0.00 \$ 0.00 \$ 0.00 \$ 0.00 \$ 0.00 \$ 24,784.00 Size | \$ 7,638
7,638
5
5
5
0
5
0
0
0
0
0
0
0
0
0
0
0
0
0 | Total \$ - <tr td=""> <tr td=""> \$</tr></tr> | Subject Category RANGELAND DRY CROPLAND IRRIGATED CROP HAYLAND TAME PASTURE RIVER BOTTOM OTHER STATE/FEDERAL LEASE FARMSTEAD TOTAL Subject Improvements DWELLING REMOVAL OF OLD BUILDINGS O O O O O O O O O O O O O O O O O O O | Ad | | % Total 0.00% 0.00% 0.00% 0.00% 0.00% 0.00% 0.00% 0.00% 0.00% 0.00%
 0.00% 0.00% 0.00% 0.00% 0.00% 100.00% 100.00% 100.00% - <tr td="" ttable<=""></tr> | Value Per Acre \$ 0.00 \$ 0.00 \$ 0.00 \$ 0.00 \$ 0.00 \$ 0.00 \$ 0.00 \$ 0.00 \$ 0.00 \$ 0.00 \$ 0.00 \$ 0.00 \$ 24,784.00 \$ 8,788.65 \$ 8,788.65 \$ - - - - - - - - - - - - - - - - - - - - - - - - - - - - - - - - - - - - | Total \$ 0 \$ 0 \$ 0 \$ 0 \$ 0 \$ 0 \$ 0 \$ 0 \$ 0 \$ 0 \$ 0 \$ 0 \$ 0 \$ 0 \$ 0 \$ 0 \$ 0 \$ 0 \$ 24,784 Contrib. Value \$ \$ 36,540 \$ 15,000) \$ - \$ - \$ - \$ - \$ - \$ - \$ - \$ - \$ - \$ - \$ - \$ - \$ | | | | | | | | | | | | | | | | | |
 | | | | | | | | | | | | |
| Subject Category RANGELAND DRY CROPLAND IRRIGATED CROP HAYLAND TAME PASTURE RIVER BOTTOM OTHER STATE/FEDERAL LEASE FARMSTEAD TOTAL Subject Improvements DWELLING REMOVAL OF OLD BUILDINGS O O O O O O O O O O O O O O O O O O O | Ad | | % Total 0.00% 0.00% 0.00% 0.00% 0.00% 0.00% 0.00% 0.00% 0.00% 0.00% 0.00% 0.00% 0.00% 0.00% 0.00% 100.00% 100.00% 0.00% 0.00% 100.00% 0.00% | Value Per Acre \$ 0.00 \$ 0.00 \$ 0.00 \$ 0.00 \$ 0.00 \$ 0.00 \$ 0.00 \$ 0.00 \$ 0.00 \$ 0.00 \$ 0.00 \$ 0.00 \$ 24,784.00 \$ 8,788.65 \$ 45.00 (15,000.00) - - - - - - - - - - - - - - - - - - - - - - - - - - - - - - - - - | Total \$ 0 \$ 0 \$ 0 \$ 0 \$ 0 \$ 0 \$ 0 \$ 0 \$ 0 \$ 0 \$ 0 \$ 0 \$ 0 \$ 0 \$ 0 \$ 0 \$ 0 \$ 0 \$ 24,784 Contrib. Value \$ \$ 36,540 \$ 15,000) \$ - \$ - \$ - \$ - \$ - \$ - \$ - \$ - \$ - \$ - \$ - \$ - \$

 | Sale #4
Category
RANGELAND
DRY CROPLAND
IRRIGATED CROP
HAYLAND
TAME PASTURE
RIVER BOTTOM
OTHER
STATE/FEDERAL LEASE
FARMSTEAD
TOTAL
LAND MIX ADJUSTMENT
Sale #4 Improvements | Sa
Aci | res
-
-
-
-
-
-
-
5.8
5.80 | Value Per Acre \$ 0.00 \$ 0.00 \$ 0.00 \$ 0.00 \$ 0.00 \$ 0.00 \$ 0.00 \$ 0.00 \$ 0.00 \$ 0.00 \$ 0.00 \$ 0.00 \$ 0.00 \$ 24,784.00 Size | \$ 7,638
7,638
5
5
5
0
5
0
0
0
0
0
0
0
0
0
0
0
0
0 | Total \$ - <tr td=""> <tr td=""> \$</tr></tr> | Subject Category RANGELAND DRY CROPLAND IRRIGATED CROP HAYLAND TAME PASTURE RIVER BOTTOM OTHER STATE/FEDERAL LEASE FARMSTEAD TOTAL Subject Improvements DWELLING REMOVAL OF OLD BUILDINGS O O O O O O O O O O O O O O O O O O O | Ad | | % Total 0.00% 0.00% 0.00% 0.00% 0.00% 0.00% 0.00% 0.00% 0.00% 0.00% 0.00% 0.00% 0.00% 0.00% 0.00% 100.00% 100.00% 100.00% - <tr tr=""></tr> | Value Per Acre \$ 0.00 \$ 0.00 \$ 0.00 \$ 0.00 \$ 0.00 \$ 0.00 \$ 0.00 \$ 0.00 \$ 0.00 \$ 0.00 \$ 0.00 \$ 0.00 \$ 24,784.00 \$ 8,788.65 \$ 8,788.65 \$ - - - - - - - - - - - - - - - - - - - - - - - - - - - - - - - - - - - - | Total \$ 0 \$ 0 \$ 0 \$ 0 \$ 0 \$ 0 \$ 0 \$ 0 \$ 0 \$ 0 \$ 0 \$ 0 \$ 0 \$ 0 \$ 0 \$ 0 \$ 0 \$ 0 \$ 24,784 Contrib.
Value \$ \$ 36,540 \$ 15,000) \$ - \$ - \$ - \$ - \$ - \$ - \$ - \$ - \$ - \$ - \$ - \$ - \$ | Sale #4
Category
RANGELAND
DRY CROPLAND
IRRIGATED CROP
HAYLAND
TAME PASTURE
RIVER BOTTOM
OTHER
STATE/FEDERAL LEASE
FARMSTEAD
TOTAL
LAND MIX ADJUSTMENT
Sale #4 Improvements | Sa
Aci | res
-
-
-
-
-
-
-
5.8
5.80 | Value Per Acre \$ 0.00 \$ 0.00 \$ 0.00 \$ 0.00 \$ 0.00 \$ 0.00 \$ 0.00 \$ 0.00 \$ 0.00 \$ 0.00 \$ 0.00 \$ 0.00 \$ 0.00 \$ 24,784.00 Size | \$ 7,638
7,638
5
5
5
0
5
0
0
0
0
0
0
0
0
0
0
0
0
0 | Total \$ - <tr td=""> <tr td=""> \$</tr></tr>
 | Subject Category RANGELAND DRY CROPLAND IRRIGATED CROP HAYLAND TAME PASTURE RIVER BOTTOM OTHER STATE/FEDERAL LEASE FARMSTEAD TOTAL Subject Improvements DWELLING REMOVAL OF OLD BUILDINGS O O O O O O O O O O O O O O O O O O O | Ad | | % Total 0.00% 0.00% 0.00% 0.00% 0.00% 0.00% 0.00% 0.00% 0.00% 0.00% 0.00% 0.00% 0.00% 0.00% 0.00% 100.00% 100.00% 100.00% - <tr td="" ttable<=""></tr> | Value Per Acre \$ 0.00 \$ 0.00 \$ 0.00 \$ 0.00 \$ 0.00 \$ 0.00 \$ 0.00 \$ 0.00 \$ 0.00 \$ 0.00 \$ 0.00 \$ 0.00 \$ 24,784.00 \$
8,788.65 \$ 8,788.65 \$ - - - - - - - - - - - - - - - - - - - - - - - - - - - - - - - - - - - - | Total \$ 0 \$ 0 \$ 0 \$ 0 \$ 0 \$ 0 \$ 0 \$ 0 \$ 0 \$ 0 \$ 0 \$ 0 \$ 0 \$ 0 \$ 0 \$ 0 \$ 0 \$ 0 \$ 24,784 Contrib. Value \$ \$ 36,540 \$ 15,000) \$ - \$ - \$ - \$ - \$ - \$ - \$ - \$ - \$ - \$ - \$ - \$ - \$
 | Sale #4
Category
RANGELAND
DRY CROPLAND
IRRIGATED CROP
HAYLAND
TAME PASTURE
RIVER BOTTOM
OTHER
STATE/FEDERAL LEASE
FARMSTEAD
TOTAL
LAND MIX ADJUSTMENT
Sale #4 Improvements | Sa
Aci | res
-
-
-
-
-
-
-
5.8
5.80 | Value Per Acre \$ 0.00 \$ 0.00 \$ 0.00 \$ 0.00 \$ 0.00 \$ 0.00 \$ 0.00 \$ 0.00 \$ 0.00 \$ 0.00 \$ 0.00 \$ 0.00 \$ 0.00 \$ 24,784.00 Size | \$ 7,638
7,638
5
5
5
0
5
0
0
0
0
0
0
0
0
0
0
0
0
0 | Total \$ - <tr td=""> <tr td=""> \$</tr></tr> | Subject Category RANGELAND DRY CROPLAND IRRIGATED CROP HAYLAND TAME PASTURE RIVER BOTTOM OTHER STATE/FEDERAL LEASE FARMSTEAD TOTAL Subject Improvements DWELLING REMOVAL OF OLD BUILDINGS O O O O O O O O O O O O O O O O O O O | Ad | | % Total 0.00% 0.00% 0.00% 0.00% 0.00% 0.00% 0.00% 0.00% 0.00% 0.00%
 0.00% 0.00% 0.00% 0.00% 0.00% 100.00% 100.00% 100.00% - <tr td="" ttable<=""></tr> | Value Per Acre \$ 0.00 \$ 0.00 \$ 0.00 \$ 0.00 \$ 0.00 \$ 0.00 \$ 0.00 \$ 0.00 \$ 0.00 \$ 0.00 \$ 0.00 \$ 0.00 \$ 24,784.00 \$ 8,788.65 \$ 8,788.65 \$ - - - - - - - - - - - - - - - - - - - - - - - - - - - - - - - - - - - - | Total \$ 0 \$ 0 \$ 0 \$ 0 \$ 0 \$ 0 \$ 0 \$ 0 \$ 0 \$ 0 \$ 0 \$ 0 \$ 0 \$ 0 \$ 0 \$ 0 \$ 0 \$ 0 \$ 24,784 Contrib. Value \$ \$ 36,540 \$ 15,000) \$ - \$ - \$ - \$ - \$ - \$ - \$ - \$ - \$ - \$ - \$ - \$ - \$ | | | | | | | | | | | | | | | | | |
 | | | | | | | | | | | | |
| Subject Category RANGELAND DRY CROPLAND IRRIGATED CROP HAYLAND TAME PASTURE RIVER BOTTOM OTHER STATE/FEDERAL LEASE FARMSTEAD TOTAL Subject Improvements DWELLING REMOVAL OF OLD BUILDINGS O O O O O O O O O O O O O O O O O O O | Ad | | % Total 0.00% 0.00% 0.00% 0.00% 0.00% 0.00% 0.00% 0.00% 0.00% 0.00% 0.00% 0.00% 0.00% 0.00% 0.00% 100.00% 100.00% 0.00% 0.00% 100.00% 0.00% | Value Per Acre \$ 0.00 \$ 0.00 \$ 0.00 \$ 0.00 \$ 0.00 \$ 0.00 \$ 0.00 \$ 0.00 \$ 0.00 \$ 0.00 \$ 0.00 \$ 0.00 \$ 24,784.00 \$ 8,788.65 \$ 45.00 (15,000.00) - - - - - - - - - - - - - - - - - - - - - - - - - - - - - - - - - | Total \$ 0 \$ 0 \$ 0 \$ 0 \$ 0 \$ 0 \$ 0 \$ 0 \$ 0 \$ 0 \$ 0 \$ 0 \$ 0 \$ 0 \$ 0 \$ 0 \$ 0 \$ 0 \$ 24,784 Contrib. Value \$ \$ 36,540 \$ 15,000) \$ - \$ - \$ - \$ - \$ - \$ - \$ - \$ - \$ - \$ - \$ - \$ - \$

 | Sale #4
Category
RANGELAND
DRY CROPLAND
IRRIGATED CROP
HAYLAND
TAME PASTURE
RIVER BOTTOM
OTHER
STATE/FEDERAL LEASE
FARMSTEAD
TOTAL
LAND MIX ADJUSTMENT
Sale #4 Improvements | Sa
Aci | res
-
-
-
-
-
-
-
5.8
5.80 | Value Per Acre \$ 0.00 \$ 0.00 \$ 0.00 \$ 0.00 \$ 0.00 \$ 0.00 \$ 0.00 \$ 0.00 \$ 0.00 \$ 0.00 \$ 0.00 \$ 0.00 \$ 0.00 \$ 24,784.00 Size | \$ 7,638
7,638
5
5
5
0
5
0
0
0
0
0
0
0
0
0
0
0
0
0 | Total \$ - <tr td=""> <tr td=""> \$</tr></tr> | Subject Category RANGELAND DRY CROPLAND IRRIGATED CROP HAYLAND TAME PASTURE RIVER BOTTOM OTHER STATE/FEDERAL LEASE FARMSTEAD TOTAL Subject Improvements DWELLING REMOVAL OF OLD BUILDINGS O O O O O O O O O O O O O O O O O O O | Ad | | % Total 0.00% 0.00% 0.00% 0.00% 0.00% 0.00% 0.00% 0.00% 0.00% 0.00% 0.00% 0.00% 0.00% 0.00% 0.00% 100.00% 100.00% 100.00% - <tr tr=""></tr> | Value Per Acre \$ 0.00 \$ 0.00 \$ 0.00 \$ 0.00 \$ 0.00 \$ 0.00 \$ 0.00 \$ 0.00 \$ 0.00 \$ 0.00 \$ 0.00 \$ 0.00 \$ 24,784.00 \$ 8,788.65 \$ 8,788.65 \$ - - - - - - - - - - - - - - - - - - - - - - - - - - - - - - - - - - - - | Total \$ 0 \$ 0 \$ 0 \$ 0 \$ 0 \$ 0 \$ 0 \$ 0 \$ 0 \$ 0 \$ 0 \$ 0 \$ 0 \$ 0 \$ 0 \$ 0 \$ 0 \$ 0 \$ 24,784 Contrib.
Value \$ \$ 36,540 \$ 15,000) \$ - \$ - \$ - \$ - \$ - \$ - \$ - \$ - \$ - \$ - \$ - \$ - \$ | Sale #4
Category
RANGELAND
DRY CROPLAND
IRRIGATED CROP
HAYLAND
TAME PASTURE
RIVER BOTTOM
OTHER
STATE/FEDERAL LEASE
FARMSTEAD
TOTAL
LAND MIX ADJUSTMENT
Sale #4 Improvements | Sa
Aci | res
-
-
-
-
-
-
-
5.8
5.80 | Value Per Acre \$ 0.00 \$ 0.00 \$ 0.00 \$ 0.00 \$ 0.00 \$ 0.00 \$ 0.00 \$ 0.00 \$ 0.00 \$ 0.00 \$ 0.00 \$ 0.00 \$ 0.00 \$ 24,784.00 Size | \$ 7,638
7,638
5
5
5
0
5
0
0
0
0
0
0
0
0
0
0
0
0
0 | Total \$ - <tr td=""> <tr td=""> \$</tr></tr>
 | Subject Category RANGELAND DRY CROPLAND IRRIGATED CROP HAYLAND TAME PASTURE RIVER BOTTOM OTHER STATE/FEDERAL LEASE FARMSTEAD TOTAL Subject Improvements DWELLING REMOVAL OF OLD BUILDINGS O O O O O O O O O O O O O O O O O O O | Ad | | % Total 0.00% 0.00% 0.00% 0.00% 0.00% 0.00% 0.00% 0.00% 0.00% 0.00% 0.00% 0.00% 0.00% 0.00% 0.00% 100.00% 100.00% 100.00% - <tr td="" ttable<=""></tr> | Value Per Acre \$ 0.00 \$ 0.00 \$ 0.00 \$ 0.00 \$ 0.00 \$ 0.00 \$ 0.00 \$ 0.00 \$ 0.00 \$ 0.00 \$ 0.00 \$ 0.00 \$ 24,784.00 \$
8,788.65 \$ 8,788.65 \$ - - - - - - - - - - - - - - - - - - - - - - - - - - - - - - - - - - - - | Total \$ 0 \$ 0 \$ 0 \$ 0 \$ 0 \$ 0 \$ 0 \$ 0 \$ 0 \$ 0 \$ 0 \$ 0 \$ 0 \$ 0 \$ 0 \$ 0 \$ 0 \$ 0 \$ 24,784 Contrib. Value \$ \$ 36,540 \$ 15,000) \$ - \$ - \$ - \$ - \$ - \$ - \$ - \$ - \$ - \$ - \$ - \$ - \$
 | Sale #4
Category
RANGELAND
DRY CROPLAND
IRRIGATED CROP
HAYLAND
TAME PASTURE
RIVER BOTTOM
OTHER
STATE/FEDERAL LEASE
FARMSTEAD
TOTAL
LAND MIX ADJUSTMENT
Sale #4 Improvements | Sa
Aci | res
-
-
-
-
-
-
-
5.8
5.80 | Value Per Acre \$ 0.00 \$ 0.00 \$ 0.00 \$ 0.00 \$ 0.00 \$ 0.00 \$ 0.00 \$ 0.00 \$ 0.00 \$ 0.00 \$ 0.00 \$ 0.00 \$ 0.00 \$ 24,784.00 Size | \$ 7,638
7,638
5
5
5
0
5
0
0
0
0
0
0
0
0
0
0
0
0
0 | Total \$ - <tr td=""> <tr td=""> \$</tr></tr> | Subject Category RANGELAND DRY CROPLAND IRRIGATED CROP HAYLAND TAME PASTURE RIVER BOTTOM OTHER STATE/FEDERAL LEASE FARMSTEAD TOTAL Subject Improvements DWELLING REMOVAL OF OLD BUILDINGS O O O O O O O O O O O O O O O O O O O | Ad | | % Total 0.00% 0.00% 0.00% 0.00% 0.00% 0.00% 0.00% 0.00% 0.00% 0.00%
 0.00% 0.00% 0.00% 0.00% 0.00% 100.00% 100.00% 100.00% - <tr td="" ttable<=""></tr> | Value Per Acre \$ 0.00 \$ 0.00 \$ 0.00 \$ 0.00 \$ 0.00 \$ 0.00 \$ 0.00 \$ 0.00 \$ 0.00 \$ 0.00 \$ 0.00 \$ 0.00 \$ 24,784.00 \$ 8,788.65 \$ 8,788.65 \$ - - - - - - - - - - - - - - - - - - - - - - - - - - - - - - - - - - - - | Total \$ 0 \$ 0 \$ 0 \$ 0 \$ 0 \$ 0 \$ 0 \$ 0 \$ 0 \$ 0 \$ 0 \$ 0 \$ 0 \$ 0 \$ 0 \$ 0 \$ 0 \$ 0 \$ 24,784 Contrib. Value \$ \$ 36,540 \$ 15,000) \$ - \$ - \$ - \$ - \$ - \$ - \$ - \$ - \$ - \$ - \$ - \$ - \$ | | | | | | | | | | | | | | | | | |
 | | | | | | | | | | | | |
| Subject Category RANGELAND DRY CROPLAND IRRIGATED CROP HAYLAND TAME PASTURE RIVER BOTTOM OTHER STATE/FEDERAL LEASE FARMSTEAD TOTAL Subject Improvements DWELLING REMOVAL OF OLD BUILDINGS O O O O O O O O O O O O O O O O O O O | Ad | | % Total 0.00% 0.00% 0.00% 0.00% 0.00% 0.00% 0.00% 0.00% 0.00% 0.00% 0.00% 0.00% 0.00% 0.00% 0.00% 100.00% 100.00% 0.00% 0.00% 100.00% 0.00% | Value Per Acre \$ 0.00 \$ 0.00 \$ 0.00 \$ 0.00 \$ 0.00 \$ 0.00 \$ 0.00 \$ 0.00 \$ 0.00 \$ 0.00 \$ 0.00 \$ 0.00 \$ 24,784.00 \$ 8,788.65 \$ 45.00 (15,000.00) - - - - - - - - - - - - - - - - - - - - - - - - - - - - - - - - - | Total \$ 0 \$ 0 \$ 0 \$ 0 \$ 0 \$ 0 \$ 0 \$ 0 \$ 0 \$ 0 \$ 0 \$ 0 \$ 0 \$ 0 \$ 0 \$ 0 \$ 0 \$ 0 \$ 24,784 Contrib. Value \$ \$ 36,540 \$ 15,000) \$ - \$ - \$ - \$ - \$ - \$ - \$ - \$ - \$ - \$ - \$ - \$ - \$

 | | | | | | | | | | | |
 | | | | | |
 | | | | |
 |
 | | | | | | | | | | | | | | | | | | | |
 | | | | | | | | | | | | | | | | | | | |
 | | | | | | | | | | | | |
| Sale #4
Category
RANGELAND
DRY CROPLAND
IRRIGATED CROP
HAYLAND
TAME PASTURE
RIVER BOTTOM
OTHER
STATE/FEDERAL LEASE
FARMSTEAD
TOTAL
LAND MIX ADJUSTMENT
Sale #4 Improvements | Sa
Aci | res
-
-
-
-
-
-
-
5.8
5.80 | Value Per Acre \$ 0.00 \$ 0.00 \$ 0.00 \$ 0.00 \$ 0.00 \$ 0.00 \$ 0.00 \$ 0.00 \$ 0.00 \$ 0.00 \$ 0.00 \$ 0.00 \$ 0.00 \$ 24,784.00 Size | \$ 7,638
7,638
5
5
5
0
5
0
0
0
0
0
0
0
0
0
0
0
0
0 | Total \$ - <tr td=""> <tr td=""> \$</tr></tr>

 | Subject Category RANGELAND DRY CROPLAND IRRIGATED CROP HAYLAND TAME PASTURE RIVER BOTTOM OTHER STATE/FEDERAL LEASE FARMSTEAD TOTAL Subject Improvements DWELLING REMOVAL OF OLD BUILDINGS O O O O O O O O O O O O O O O O O O O | Ad | | % Total 0.00% 0.00% 0.00% 0.00% 0.00% 0.00% 0.00% 0.00% 0.00% 0.00% 0.00% 0.00% 0.00% 0.00% 0.00% 100.00% 100.00% 100.00% - <tr tr=""></tr> | Value Per Acre \$ 0.00 \$ 0.00 \$ 0.00 \$ 0.00 \$ 0.00 \$ 0.00 \$ 0.00 \$ 0.00 \$ 0.00 \$ 0.00 \$ 0.00 \$ 0.00 \$ 24,784.00 \$ 8,788.65 \$ 8,788.65 \$ - - - - - - - - - - - - - - - - - - - - - - - - - - - - - - - - - - - - | Total \$ 0 \$ 0 \$ 0 \$ 0 \$ 0 \$ 0 \$ 0 \$ 0 \$ 0 \$ 0 \$ 0 \$ 0 \$ 0 \$ 0 \$ 0 \$ 0 \$ 0 \$ 0 \$ 24,784 Contrib. Value \$ \$ 36,540 \$ 15,000) \$ - \$ - \$ - \$ - \$ - \$ - \$ - \$ - \$ - \$ - \$ - \$ - \$ | | | | | |
 | | | | | |
 | | | | |
 |
 | | | | | | | | | | | | | | | | | | | |
 | | | | | | | | | | | | | | | | | | | |
 | | | | | | | | | | | | |
| | | | | |

 | | | | | | | | | | | |
 | | | | | |
 | | | | |
 |
 | | | | | | | | | | | | | | | | | | | |
 | | | | | | | | | | | | | | | | | | | |
 | | | | | | | | | | | | |
| | | | | |

 | | | | | | | | | | | |
 | | | | | |
 | | | | |
 |
 | | | | | | | | | | | | | | | | | | | |
 | | | | | | | | | | | | | | | | | | | |
 | | | | | | | | | | | | |
| | | | | |

 | | | | | | | | | | | |
 | | | | | |
 | | | | |
 |
 | | | | | | | | | | | | | | | | | | | |
 | | | | | | | | | | | | | | | | | | | |
 | | | | | | | | | | | | |
| Sale #4
Category
RANGELAND
DRY CROPLAND
IRRIGATED CROP
HAYLAND
TAME PASTURE
RIVER BOTTOM
OTHER
STATE/FEDERAL LEASE
FARMSTEAD
TOTAL
LAND MIX ADJUSTMENT
Sale #4 Improvements | Sa
Aci | res
-
-
-
-
-
-
-
5.8
5.80 | Value Per Acre \$ 0.00 \$ 0.00 \$ 0.00 \$ 0.00 \$ 0.00 \$ 0.00 \$ 0.00 \$ 0.00 \$ 0.00 \$ 0.00 \$ 0.00 \$ 0.00 \$ 0.00 \$ 24,784.00 Size | \$ 7,638
7,638
5
5
5
0
5
0
0
0
0
0
0
0
0
0
0
0
0
0 | Total \$ - <tr td=""> <tr td=""> \$</tr></tr>

 | Subject Category RANGELAND DRY CROPLAND IRRIGATED CROP HAYLAND TAME PASTURE RIVER BOTTOM OTHER STATE/FEDERAL LEASE FARMSTEAD TOTAL Subject Improvements DWELLING REMOVAL OF OLD BUILDINGS O O O O O O O O O O O O O O O O O O O | Ad | | % Total 0.00% 0.00% 0.00% 0.00% 0.00% 0.00% 0.00% 0.00% 0.00% 0.00% 0.00% 0.00% 0.00% 0.00% 0.00% 100.00% 100.00% 100.00% - <tr td="" ttable<=""></tr> | Value Per Acre \$ 0.00 \$ 0.00 \$ 0.00 \$ 0.00 \$ 0.00 \$ 0.00 \$ 0.00 \$ 0.00 \$ 0.00 \$ 0.00 \$ 0.00 \$ 0.00 \$ 24,784.00 \$ 8,788.65 \$ 8,788.65 \$ - - - - - - - - - - - - - - - - - - - - - - - - - - - - - - - - - - - - | Total \$ 0 \$ 0 \$ 0 \$ 0 \$ 0 \$ 0 \$ 0 \$ 0 \$ 0 \$ 0 \$ 0 \$ 0 \$ 0 \$ 0 \$ 0 \$ 0 \$ 0 \$ 0 \$ 24,784 Contrib. Value \$ \$ 36,540 \$ 15,000) \$ - \$ - \$ - \$ - \$ - \$ - \$ - \$ - \$ - \$ - \$ - \$ - \$ | | | | | |
 | | | | | |
 | | | | |
 |
 | | | | | | | | | | | | | | | | | | | |
 | | | | | | | | | | | | | | | | | | | |
 | | | | | | | | | | | | |
| | | | | |

 | | | | | | | | | | | |
 | | | | | |
 | | | | |
 |
 | | | | | | | | | | | | | | | | | | | |
 | | | | | | | | | | | | | | | | | | | |
 | | | | | | | | | | | | |
| | | | | |

 | | | | | | | | | | | |
 | | | | | |
 | | | | |
 |
 | | | | | | | | | | | | | | | | | | | |
 | | | | | | | | | | | | | | | | | | | |
 | | | | | | | | | | | | |
| | | | | |

 | | | | | | | | | | | |
 | | | | | |
 | | | | |
 |
 | | | | | | | | | | | | | | | | | | | |
 | | | | | | | | | | | | | | | | | | | |
 | | | | | | | | | | | | |
| Sale #4
Category
RANGELAND
DRY CROPLAND
IRRIGATED CROP
HAYLAND
TAME PASTURE
RIVER BOTTOM
OTHER
STATE/FEDERAL LEASE
FARMSTEAD
TOTAL
LAND MIX ADJUSTMENT
Sale #4 Improvements | Sa
Aci | res
-
-
-
-
-
-
-
5.8
5.80 | Value Per Acre \$ 0.00 \$ 0.00 \$ 0.00 \$ 0.00 \$ 0.00 \$ 0.00 \$ 0.00 \$ 0.00 \$ 0.00 \$ 0.00 \$ 0.00 \$ 0.00 \$ 0.00 \$ 24,784.00 Size | \$ 7,638
7,638
5
5
5
0
5
0
0
0
0
0
0
0
0
0
0
0
0
0 | Total \$ - <tr td=""> <tr td=""> \$</tr></tr>

 | Subject Category RANGELAND DRY CROPLAND IRRIGATED CROP HAYLAND TAME PASTURE RIVER BOTTOM OTHER STATE/FEDERAL LEASE FARMSTEAD TOTAL Subject Improvements DWELLING REMOVAL OF OLD BUILDINGS O O O O O O O O O O O O O O O O O O O | Ad | | % Total 0.00% 0.00% 0.00% 0.00% 0.00% 0.00% 0.00% 0.00% 0.00% 0.00% 0.00% 0.00% 0.00% 0.00% 0.00% 100.00% 100.00% 100.00% - <tr td="" ttable<=""></tr> | Value Per Acre \$ 0.00 \$ 0.00 \$ 0.00 \$ 0.00 \$ 0.00 \$ 0.00 \$ 0.00 \$ 0.00 \$ 0.00 \$ 0.00 \$ 0.00 \$ 0.00 \$ 24,784.00 \$ 8,788.65 \$ 8,788.65 \$ - - - - - - - - - - - - - - - - - - - - - - - - - - - - - - - - - - - - | Total \$ 0 \$ 0 \$ 0 \$ 0 \$ 0 \$ 0 \$ 0 \$ 0 \$ 0 \$ 0 \$ 0 \$ 0 \$ 0 \$ 0 \$ 0 \$ 0 \$ 0 \$ 0 \$ 24,784 Contrib. Value \$ \$ 36,540 \$ 15,000) \$ - \$ - \$ - \$ - \$ - \$ - \$ - \$ - \$ - \$ - \$ - \$ - \$ | | | | | |
 | | | | | |
 | | | | |
 |
 | | | | | | | | | | | | | | | | | | | |
 | | | | | | | | | | | | | | | | | | | |
 | | | | | | | | | | | | |
| | | | | |

 | | | | | | | | | | | |
 | | | | | |
 | | | | |
 |
 | | | | | | | | | | | | | | | | | | | |
 | | | | | | | | | | | | | | | | | | | |
 | | | | | | | | | | | | |
| | | | | |

 | | | | | | | | | | | |
 | | | | | |
 | | | | |
 |
 | | | | | | | | | | | | | | | | | | | |
 | | | | | | | | | | | | | | | | | | | |
 | | | | | | | | | | | | |
| | | | | |

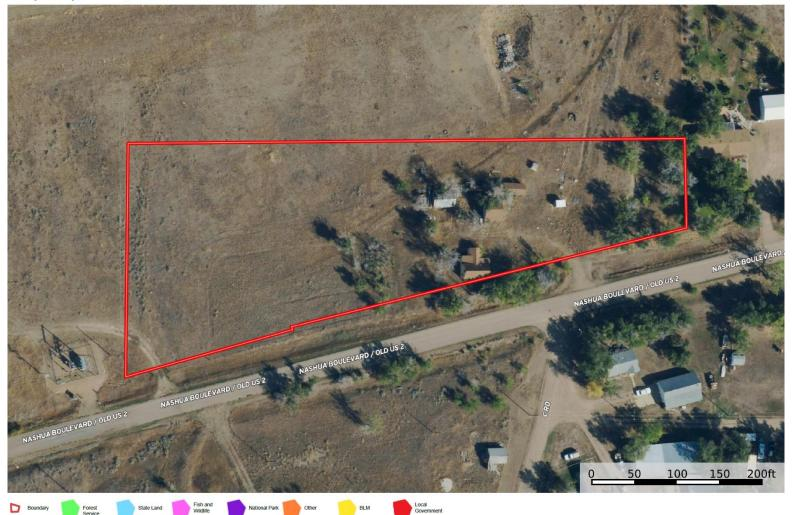
 | | | | | | | | | | | |
 | | | | | |
 | | | | |
 |
 | | | | | | | | | | | | | | | | | | | |
 | | | | | | | | | | | | | | | | | | | |
 | | | | | | | | | | | | |

Sale #5	Sal	e –	Value			Subject	Suk	oject	%	Value	
Category	Acr		Per Acre		Total	Category		cres	Total	Per Acre	Total
RANGELAND		-	\$ 0.00		\$-	RANGELAND		-	0.00%		\$ 0
DRY CROPLAND		-	\$ 0.00		\$-	DRY CROPLAND		-	0.00%		
IRRIGATED CROP		-	\$ 0.00		\$ -	IRRIGATED CROP		-	0.00%		
HAYLAND		-	\$ 0.00		\$ -	HAYLAND		-	0.00%		-
TAME PASTURE		-	\$ 0.00		\$ -	TAME PASTURE		-	0.00%		
RIVER BOTTOM		-	\$ 0.00		\$ -	RIVER BOTTOM		-	0.00%		\$ 0
OTHER		-	\$ 0.00		\$ -	OTHER		-	0.00%		\$ 0
STATE/FEDERAL LEASE		-	\$ -		\$ -	STATE/FEDERAL LEASE		-	0.00%	\$ -	\$ 0
FARMSTEAD		1.2	\$ 20,161.00		\$ 25,000	FARMSTEAD		2.82	<u>100.00%</u>	, .,	\$ 20,161
TOTAL		1.24	\$ 20,161.00		\$ 25,000	TOTAL		2.82	100.00%	\$ 7,149.29	\$ 20,161
LAND MIX ADJUSTMENT				\$0							
										4 4 4 4 4	
Sale #5 Improvements	Utility	Cond.	Size	\$/Unit		Subject Improvements		Cond.	Size	\$/Unit	Contrib. Value
				0.00		DWELLING	POOR	POOR	812	45.00	36,540.00
				0.00	\$ 0		0	0	1	-15000.00	(15,000.00)
	╉──┤			0.00	\$ 0	0		0	-	0.00	-
	+			0.00		0		0	-	0.00	-
	+			0.00				0	-	0.00	-
	╉		ļ	0.00			-	0	-	0.00	-
				0.00	•			-	-		-
				0.00	\$ 0	0		0	-	0.00	-
				0.00			-	0	-	0.00	-
				0.00				0	-	0.00	-
				0.00		-	-	0	-	0.00	-
				0.00	\$0 \$0			0	-	0.00	-
				0.00		•	0	0	-	0.00	
TOTAL			Per Acre	\$ -	\$0	TOTAL			Per Acre	\$ 7,638.30	\$ 21,540
IMPROVEMENT ADJUSTME	:NI			\$ 7,638							
Sale #6	Sal		Value			Cubicat	C. J		%	Value	
Category	Acr		Per Acre		Total	Subject Category		o <mark>ject</mark> Cres	Total	Per Acre	Total
	Acr	C 3	FEIACIE		Total	category	A(163	Total	FEIACIE	Total
RANGELAND											
DRY CROPLAND		-	\$ 0.00		Ś.,	RANGELAND			0.00%	\$ 0.00	\$
IUNT UNUPLAND		-	\$ 0.00 \$ 0.00		\$ - \$ -	RANGELAND DRY CROPLAND		-	0.00%		
		-	\$ 0.00		\$ -	DRY CROPLAND			0.00%	\$ 0.00	\$ 0
IRRIGATED CROP		-	\$ 0.00 \$ 0.00		\$ - \$ -	DRY CROPLAND IRRIGATED CROP		-	0.00% 0.00%	\$ 0.00 \$ 0.00	\$ 0 \$ 0
IRRIGATED CROP HAYLAND		-	\$ 0.00 \$ 0.00 \$ 0.00		\$ - \$ - \$ -	DRY CROPLAND IRRIGATED CROP HAYLAND		-	0.00% 0.00% 0.00%	\$ 0.00 \$ 0.00 \$ 0.00	\$ 0 \$ 0 \$ 0
IRRIGATED CROP HAYLAND TAME PASTURE		-	\$ 0.00 \$ 0.00 \$ 0.00 \$ 0.00		\$ - \$ - \$ - \$ -	DRY CROPLAND IRRIGATED CROP HAYLAND TAME PASTURE		-	0.00% 0.00%	\$ 0.00 \$ 0.00 \$ 0.00 \$ 0.00	\$ 0 \$ 0 \$ 0 \$ 0 \$ 0
IRRIGATED CROP HAYLAND TAME PASTURE RIVER BOTTOM		-	\$ 0.00 \$ 0.00 \$ 0.00 \$ 0.00 \$ 0.00 \$ 0.00		\$ - \$ - \$ - \$ - \$ - \$ -	DRY CROPLAND IRRIGATED CROP HAYLAND TAME PASTURE RIVER BOTTOM			0.00% 0.00% 0.00% 0.00%	\$ 0.00 \$ 0.00 \$ 0.00 \$ 0.00 \$ 0.00 \$ 0.00	\$ 0 \$ 0 \$ 0 \$ 0 \$ 0 \$ 0 \$ 0
IRRIGATED CROP HAYLAND TAME PASTURE RIVER BOTTOM OTHER		-	\$ 0.00 \$ 0.00 \$ 0.00 \$ 0.00 \$ 0.00 \$ 0.00 \$ 0.00		\$ - \$ - \$ - \$ - \$ - \$ - \$ - \$ - \$ -	DRY CROPLAND IRRIGATED CROP HAYLAND TAME PASTURE RIVER BOTTOM OTHER			0.00% 0.00% 0.00% 0.00% 0.00%	\$ 0.00 \$ 0.00 \$ 0.00 \$ 0.00 \$ 0.00 \$ 0.00 \$ 0.00	\$ 0 \$ 0 \$ 0 \$ 0 \$ 0 \$ 0 \$ 0
IRRIGATED CROP HAYLAND TAME PASTURE RIVER BOTTOM		-	\$ 0.00 \$ 0.00 \$ 0.00 \$ 0.00 \$ 0.00 \$ 0.00		\$ - \$ - \$ - \$ - \$ - \$ - \$ - \$ - \$ - \$ -	DRY CROPLAND IRRIGATED CROP HAYLAND TAME PASTURE RIVER BOTTOM			0.00% 0.00% 0.00% 0.00%	\$ 0.00 \$ 0.00 \$ 0.00 \$ 0.00 \$ 0.00 \$ 0.00 \$ 0.00	\$ 0 \$ 0 \$ 0 \$ 0 \$ 0 \$ 0 \$ 0 \$ 0 \$ 0 \$ 0
IRRIGATED CROP HAYLAND TAME PASTURE RIVER BOTTOM OTHER STATE/FEDERAL LEASE		-	\$ 0.00 \$ 0.00 \$ 0.00 \$ 0.00 \$ 0.00 \$ 0.00 \$ - \$ 24,883.00		\$ - \$ - \$ - \$ - \$ - \$ - \$ - \$ - \$ - \$ -	DRY CROPLAND IRRIGATED CROP HAYLAND TAME PASTURE RIVER BOTTOM OTHER STATE/FEDERAL LEASE			0.00% 0.00% 0.00% 0.00% 0.00% 0.00%	\$ 0.00 \$ 0.00 \$ 0.00 \$ 0.00 \$ 0.00 \$ 0.00 \$ - \$ 24,883.00	\$ 0 \$ 0 \$ 0 \$ 0 \$ 0 \$ 0 \$ 0 \$ 0 \$ 0 \$ 0
IRRIGATED CROP HAYLAND TAME PASTURE RIVER BOTTOM OTHER STATE/FEDERAL LEASE FARMSTEAD		- - - - - - 0.77	\$ 0.00 \$ 0.00 \$ 0.00 \$ 0.00 \$ 0.00 \$ 0.00 \$ 0.00 \$ 0.00 \$ 0.00	\$ 0	\$ - \$ <td>DRY CROPLAND IRRIGATED CROP HAYLAND TAME PASTURE RIVER BOTTOM OTHER STATE/FEDERAL LEASE FARMSTEAD</td> <td></td> <td>- - - - - - - 2.82</td> <td>0.00% 0.00% 0.00% 0.00% 0.00% 0.00% <u>100.00%</u></td> <td>\$ 0.00 0 0.00 0 0.00 0 0.00 0 0.00 0 0.00 0 0.00 0 0 0.00 0 0 0 0 0 0 0 0 0 0 0 0 0 0 0 0 0 0 0</td> <td>\$ 0 \$ 0 \$ 0 \$ 0 \$ 0 \$ 0 \$ 0 \$ 0 \$ 0 \$ 0</td>	DRY CROPLAND IRRIGATED CROP HAYLAND TAME PASTURE RIVER BOTTOM OTHER STATE/FEDERAL LEASE FARMSTEAD		- - - - - - - 2.82	0.00% 0.00% 0.00% 0.00% 0.00% 0.00% <u>100.00%</u>	\$ 0.00 0 0.00 0 0.00 0 0.00 0 0.00 0 0.00 0 0.00 0 0 0.00 0 0 0 0 0 0 0 0 0 0 0 0 0 0 0 0 0 0 0	\$ 0 \$ 0 \$ 0 \$ 0 \$ 0 \$ 0 \$ 0 \$ 0 \$ 0 \$ 0
IRRIGATED CROP HAYLAND TAME PASTURE RIVER BOTTOM OTHER STATE/FEDERAL LEASE FARMSTEAD TOTAL		- - - - - - 0.77	\$ 0.00 \$ 0.00 \$ 0.00 \$ 0.00 \$ 0.00 \$ 0.00 \$ - \$ 24,883.00	\$ 0	\$ - \$ <td>DRY CROPLAND IRRIGATED CROP HAYLAND TAME PASTURE RIVER BOTTOM OTHER STATE/FEDERAL LEASE FARMSTEAD</td> <td></td> <td>- - - - - - - 2.82</td> <td>0.00% 0.00% 0.00% 0.00% 0.00% 0.00% <u>100.00%</u></td> <td>\$ 0.00 0 0.00 0 0.00 0 0.00 0 0.00 0 0.00 0 0.00 0 0 0.00 0 0 0 0 0 0 0 0 0 0 0 0 0 0 0 0 0 0 0</td> <td>\$ 0 \$ 0 \$ 0 \$ 0 \$ 0 \$ 0 \$ 0 \$ 0 \$ 0 \$ 0</td>	DRY CROPLAND IRRIGATED CROP HAYLAND TAME PASTURE RIVER BOTTOM OTHER STATE/FEDERAL LEASE FARMSTEAD		- - - - - - - 2.82	0.00% 0.00% 0.00% 0.00% 0.00% 0.00% <u>100.00%</u>	\$ 0.00 0 0.00 0 0.00 0 0.00 0 0.00 0 0.00 0 0.00 0 0 0.00 0 0 0 0 0 0 0 0 0 0 0 0 0 0 0 0 0 0 0	\$ 0 \$ 0 \$ 0 \$ 0 \$ 0 \$ 0 \$ 0 \$ 0 \$ 0 \$ 0
IRRIGATED CROP HAYLAND TAME PASTURE RIVER BOTTOM OTHER STATE/FEDERAL LEASE FARMSTEAD TOTAL	Utility	- - - - - 0.77 0.77	\$ 0.00 \$ 0.00 \$ 0.00 \$ 0.00 \$ 0.00 \$ 0.00 \$ - \$ 24,883.00	\$ 0	\$ - \$ - \$ - \$ - \$ - \$ - \$ - \$ - \$ - \$ - \$ - \$ - \$ - \$ - \$ - \$ 19,160	DRY CROPLAND IRRIGATED CROP HAYLAND TAME PASTURE RIVER BOTTOM OTHER STATE/FEDERAL LEASE FARMSTEAD	Utility	- - - - - - - 2.82	0.00% 0.00% 0.00% 0.00% 0.00% 0.00% <u>100.00%</u>	\$ 0.00 0 0.00 0 0.00 0 0.00 0 0.00 0 0.00 0 0.00 0 0 0.00 0 0 0 0 0 0 0 0 0 0 0 0 0 0 0 0 0 0 0	\$ 0 \$ 0 \$ 0 \$ 0 \$ 0 \$ 0 \$ 0 \$ 0 \$ 0 \$ 0
IRRIGATED CROP HAYLAND TAME PASTURE RIVER BOTTOM OTHER STATE/FEDERAL LEASE FARMSTEAD TOTAL LAND MIX ADJUSTMENT	Utility A	- - - - - 0.77 0.77	\$ 0.00 \$ 0.00 \$ 0.00 \$ 0.00 \$ 0.00 \$ 0.00 \$ - \$ 24,883.00 \$ 24,883.00		\$ - \$ - \$ - \$ - \$ - \$ - \$ - \$ - \$ 19,160 \$ 19,160 \$ 19,160	DRY CROPLAND IRRIGATED CROP HAYLAND TAME PASTURE RIVER BOTTOM OTHER STATE/FEDERAL LEASE FARMSTEAD TOTAL	Utility POOR	- - - - - 2.82 2.82	0.00% 0.00% 0.00% 0.00% 0.00% <u>100.00%</u> 100.00%	\$ 0.00 \$ 0.00 \$ 0.00 \$ 0.00 \$ 0.00 \$ 0.00 \$ 0.00 \$ 24,883.00 \$ 8,823.76	\$ 0 \$ 0 \$ 0 \$ 0 \$ 0 \$ 0 \$ 0 \$ 24,883 \$ 24,883 Contrib. Value
IRRIGATED CROP HAYLAND TAME PASTURE RIVER BOTTOM OTHER STATE/FEDERAL LEASE FARMSTEAD TOTAL LAND MIX ADJUSTMENT Sale #6 Improvements		- - - - - 0.77 0.77	\$ 0.00 \$ 0.00 \$ 0.00 \$ 0.00 \$ 0.00 \$ 0.00 \$ - \$ 24,883.00 \$ 24,883.00 \$ 24,883.00	\$/Unit	\$ - \$ - \$ - \$ - \$ - \$ - \$ - \$ -	DRY CROPLAND IRRIGATED CROP HAYLAND TAME PASTURE RIVER BOTTOM OTHER STATE/FEDERAL LEASE FARMSTEAD TOTAL Subject Improvements	POOR	- - - - 2.82 2.82 Cond.	0.00% 0.00% 0.00% 0.00% 0.00% 100.00% 100.00% Size	\$ 0.00 0 0.00 0 0.00 0 0.00 0 0.00 0 0.00 0 0.00 0 0 0.00 0 0 0 0 0 0 0 0 0 0 0 0 0 0 0 0 0 0 0	\$ 0 \$ 0 \$ 0 \$ 0 \$ 0 \$ 0 \$ 0 \$ 0 \$ 0 \$ 24,883 \$ 24,840 \$ 36,540 \$
IRRIGATED CROP HAYLAND TAME PASTURE RIVER BOTTOM OTHER STATE/FEDERAL LEASE FARMSTEAD TOTAL LAND MIX ADJUSTMENT Sale #6 Improvements DWELLING	A	- - - - 0.77 0.77 0.77	\$ 0.00 \$ 0.00 \$ 0.00 \$ 0.00 \$ 0.00 \$ 0.00 \$ 0.00 \$ 24,883.00 \$ 24,883.00 \$ 24,883.00 \$ 24,883.00	\$/Unit 72.00	\$ - \$ - \$ - \$ - \$ - \$ - \$ - \$ - \$ - \$ - \$ 19,160 \$ 19,160 \$ 19,160 \$ 139,968 \$ 25,872	DRY CROPLAND IRRIGATED CROP HAYLAND TAME PASTURE RIVER BOTTOM OTHER STATE/FEDERAL LEASE FARMSTEAD TOTAL Subject Improvements DWELLING	POOR 0	- - - - 2.82 2.82 2.82 Cond. POOR	0.00% 0.00% 0.00% 0.00% 0.00% 100.00% 100.00% Size 812	\$ 0.00 0 0.00 0 0 0.00 0 0 0.00 0 0 0.00 0 0 0 0 0 0 0 0 0 0 0 0 0 0 0 0 0 0 0	\$ 0 \$ 0 \$ 0 \$ 0 \$ 0 \$ 0 \$ 0 \$ 0 \$ 0 \$ 24,883 \$ 24,540 \$ 36,540 \$ 4,640 \$ 4,640 \$ 5,640 \$
IRRIGATED CROP HAYLAND TAME PASTURE RIVER BOTTOM OTHER STATE/FEDERAL LEASE FARMSTEAD TOTAL LAND MIX ADJUSTMENT Sale #6 Improvements DWELLING	A	- - - - 0.77 0.77 0.77	\$ 0.00 \$ 0.00 \$ 0.00 \$ 0.00 \$ 0.00 \$ 0.00 \$ 0.00 \$ 24,883.00 \$ 24,883.00 \$ 24,883.00 \$ 24,883.00	\$/Unit 72.00 21.00	\$ - \$ - \$ - \$ - \$ - \$ - \$ - \$ -	DRY CROPLAND IRRIGATED CROP HAYLAND TAME PASTURE RIVER BOTTOM OTHER STATE/FEDERAL LEASE FARMSTEAD TOTAL Subject Improvements DWELLING REMOVAL OF OLD BUILDINGS 0	POOR 0 0	- - - - 2.82 2.82 Cond. POOR 0	0.00% 0.00% 0.00% 0.00% 0.00% 100.00% 100.00% Size 812 1	\$ 0.00 0 0.00 0 0.00 0 0 0.00 0 0 0.00 0 0 0 0 0 0 0 0 0 0 0 0 0 0 0 0 0 0 0	\$ 0 \$ 0 \$ 0 \$ 0 \$ 0 \$ 0 \$ 0 \$ 0 \$ 0 \$ 0
IRRIGATED CROP HAYLAND TAME PASTURE RIVER BOTTOM OTHER STATE/FEDERAL LEASE FARMSTEAD TOTAL LAND MIX ADJUSTMENT Sale #6 Improvements DWELLING	A	- - - - 0.77 0.77 0.77	\$ 0.00 \$ 0.00 \$ 0.00 \$ 0.00 \$ 0.00 \$ 0.00 \$ 0.00 \$ 24,883.00 \$ 24,883.00 \$ 24,883.00 \$ 24,883.00	\$/Unit 72.00 21.00 0.00	\$ - \$ - \$ - \$ - \$ 5 - \$ 5 - \$ 5 - \$ 5 - \$ 5 - \$ 5 - \$ 5 - \$ 5 - \$ 5 - \$ 5 - \$ 5 - \$ 5 - \$ 5 - \$ 5 - \$ - \$	DRY CROPLAND IRRIGATED CROP HAYLAND TAME PASTURE RIVER BOTTOM OTHER STATE/FEDERAL LEASE FARMSTEAD TOTAL Subject Improvements DWELLING REMOVAL OF OLD BUILDINGS 0	POOR 0 0 0	- - - - 2.82 2.82 2.82 Cond. POOR 0 0	0.00% 0.00% 0.00% 0.00% 0.00% 100.00% 100.00% Size 812 1 -	\$ 0.00 0 0.00 0 0.00 0 0.00 0 0 0.00 0 0 0 0 0 0 0 0 0 0 0 0 0 0 0 0 0 0 0	\$ 0 \$ 0 \$ 0 \$ 0 \$ 0 \$ 0 \$ 0 \$ 0 \$ 0 \$ 0
IRRIGATED CROP HAYLAND TAME PASTURE RIVER BOTTOM OTHER STATE/FEDERAL LEASE FARMSTEAD TOTAL LAND MIX ADJUSTMENT Sale #6 Improvements DWELLING	A	- - - - 0.77 0.77 0.77	\$ 0.00 \$ 0.00 \$ 0.00 \$ 0.00 \$ 0.00 \$ 0.00 \$ 0.00 \$ 24,883.00 \$ 24,883.00 \$ 24,883.00 \$ 24,883.00	\$/Unit 72.00 21.00 0.00 0.00	\$ - \$ - \$ - \$ - \$ - \$ - \$ - \$ - \$ - \$ -	DRY CROPLAND IRRIGATED CROP HAYLAND TAME PASTURE RIVER BOTTOM OTHER STATE/FEDERAL LEASE FARMSTEAD TOTAL Subject Improvements DWELLING REMOVAL OF OLD BUILDINGS 0	POOR 0 0 0 0	- - - - 2.82 2.82 2.82 Cond. POOR 0 0	0.00% 0.00% 0.00% 0.00% 0.00% 100.00% 100.00% Size 812 1 -	\$ 0.00 0 0.00 0 0.00 0 0.00 0 0.00 0 0.00 0 0.00 0.00	\$ 0 \$ 0 \$ 0 \$ 0 \$ 0 \$ 0 \$ 0 \$ 0 \$ 0 \$ 0
IRRIGATED CROP HAYLAND TAME PASTURE RIVER BOTTOM OTHER STATE/FEDERAL LEASE FARMSTEAD TOTAL LAND MIX ADJUSTMENT Sale #6 Improvements DWELLING	A	- - - - 0.77 0.77 0.77	\$ 0.00 \$ 0.00 \$ 0.00 \$ 0.00 \$ 0.00 \$ 0.00 \$ 0.00 \$ 24,883.00 \$ 24,883.00 \$ 24,883.00 \$ 24,883.00	\$/Unit 72.00 21.00 0.00 0.00	\$ - \$ - \$ - \$ - \$ - \$ - \$ - \$ - \$ - \$ - \$ 19,160 \$ 139,968 \$ 25,872 \$ 0 \$ 0 \$ 0 \$ 0 \$ 0	DRY CROPLAND IRRIGATED CROP HAYLAND TAME PASTURE RIVER BOTTOM OTHER STATE/FEDERAL LEASE FARMSTEAD TOTAL Subject Improvements DWELLING REMOVAL OF OLD BUILDINGS 0 0 0 0 0 0 0 0 0 0 0 0 0	POOR 0 0 0 0 0	- - - - 2.82 2.82 2.82 POOR 0 0 0 0	0.00% 0.00% 0.00% 0.00% 0.00% 100.00% 100.00% Size 812 1 -	\$ 0.00 0 0.00 0 0.00 0 0.00 0 0.00 0 0 0 0 0 0 0 0 0 0 0 0 0 0 0 0 0 0	\$ 0 \$ 0 \$ 0 \$ 0 \$ 0 \$ 0 \$ 0 \$ 0 \$ 0 \$ 0
IRRIGATED CROP HAYLAND TAME PASTURE RIVER BOTTOM OTHER STATE/FEDERAL LEASE FARMSTEAD TOTAL LAND MIX ADJUSTMENT Sale #6 Improvements DWELLING	A	- - - - 0.77 0.77 0.77	\$ 0.00 \$ 0.00 \$ 0.00 \$ 0.00 \$ 0.00 \$ 0.00 \$ 0.00 \$ 24,883.00 \$ 24,883.00 \$ 24,883.00 \$ 24,883.00	\$/Unit 72.00 21.00 0.00 0.00 0.00 0.00	\$ - \$ - \$ - \$ - \$ - \$ - \$ - \$ - \$ - \$ - \$ 19,160 \$ 139,968 \$ 25,872 \$ 0 \$ 0 \$ 0 \$ 0 \$ 0 \$ 0 \$ 0	DRY CROPLAND IRRIGATED CROP HAYLAND TAME PASTURE RIVER BOTTOM OTHER STATE/FEDERAL LEASE FARMSTEAD TOTAL Subject Improvements DWELLING REMOVAL OF OLD BUILDINGS 0 0 0 0 0 0 0 0 0 0 0 0 0	POOR 0 0 0 0 0 0 0	- - - - 2.82 2.82 2.82 POOR 0 0 0 0 0	0.00% 0.00% 0.00% 0.00% 0.00% 100.00% 100.00% Size 812 1 - -	\$ 0.00 0 0.00 0 0.00 0 0.00 0 0.00 0 0.00 0 0.00 0.00	\$ 0 \$ 0 \$ 0 \$ 0 \$ 0 \$ 0 \$ 0 \$ 0 \$ 0 \$ 0
IRRIGATED CROP HAYLAND TAME PASTURE RIVER BOTTOM OTHER STATE/FEDERAL LEASE FARMSTEAD TOTAL LAND MIX ADJUSTMENT Sale #6 Improvements DWELLING	A	- - - - 0.77 0.77 0.77	\$ 0.00 \$ 0.00 \$ 0.00 \$ 0.00 \$ 0.00 \$ 0.00 \$ 0.00 \$ 24,883.00 \$ 24,883.00 \$ 24,883.00 \$ 24,883.00	\$/Unit 72.00 21.00 0.00 0.00 0.00 0.00	\$ - \$ - \$ - \$ - \$ - \$ - \$ - \$ - \$ - \$ - \$ 19,160 \$ 139,968 \$ 25,872 \$ 0 \$ 0 \$ 0 \$ 0 \$ 0 \$ 0 \$ 0 \$ 0 \$ 0 \$ 0	DRY CROPLAND IRRIGATED CROP HAYLAND TAME PASTURE RIVER BOTTOM OTHER STATE/FEDERAL LEASE FARMSTEAD TOTAL Subject Improvements DWELLING REMOVAL OF OLD BUILDINGS 0 0 0 0 0 0 0 0 0 0 0 0 0	POOR 0 0 0 0 0 0 0 0	- - - - 2.82 2.82 2.82 Cond. POOR 0 0 0 0 0 0 0	0.00% 0.00% 0.00% 0.00% 0.00% 100.00% 100.00% Size 812 1 - - - -	\$ 0.00 0 0.00 0 0.00 0 0.00 0 0.00 0 0.00 0 0.00 0.00	\$ 0 \$ 0 \$ 0 \$ 0 \$ 0 \$ 0 \$ 0 \$ 0 \$ 0 \$ 0
IRRIGATED CROP HAYLAND TAME PASTURE RIVER BOTTOM OTHER STATE/FEDERAL LEASE FARMSTEAD TOTAL LAND MIX ADJUSTMENT Sale #6 Improvements DWELLING	A	- - - - 0.77 0.77 0.77	\$ 0.00 \$ 0.00 \$ 0.00 \$ 0.00 \$ 0.00 \$ 0.00 \$ 0.00 \$ 24,883.00 \$ 24,883.00 \$ 24,883.00 \$ 24,883.00	\$/Unit 72.00 21.00 0.00 0.00 0.00 0.00 0.00	\$ - \$ - \$ - \$ - \$ - \$ - \$ - \$ - \$ - \$ - \$ 19,160 \$ 139,968 \$ 25,872 \$ 0 \$ 0 \$ 0 \$ 0 \$ 0 \$ 0 \$ 0 \$ 0 \$ 0 \$ 0 \$ 0	DRY CROPLAND IRRIGATED CROP HAYLAND TAME PASTURE RIVER BOTTOM OTHER STATE/FEDERAL LEASE FARMSTEAD TOTAL Subject Improvements DWELLING REMOVAL OF OLD BUILDINGS 0 0 0 0 0 0 0 0 0 0 0 0 0	POOR 0 0 0 0 0 0 0 0 0 0	- - - - 2.82 2.82 2.82 2.82 0 POOR 0 0 0 0 0 0 0 0 0 0 0 0 0 0 0 0 0 0	0.00% 0.00% 0.00% 0.00% 0.00% 100.00% 100.00% Size 812 1 - - - - - -	\$ 0.00 0 0.00 0 0.00 0 0.00 0 0.00 0 0.00 0 0.00 0.00	\$ 0 \$ 0 \$ 0 \$ 0 \$ 0 \$ 0 \$ 0 \$ 0
IRRIGATED CROP HAYLAND TAME PASTURE RIVER BOTTOM OTHER STATE/FEDERAL LEASE FARMSTEAD TOTAL LAND MIX ADJUSTMENT Sale #6 Improvements DWELLING	A	- - - - 0.77 0.77 0.77	\$ 0.00 \$ 0.00 \$ 0.00 \$ 0.00 \$ 0.00 \$ 0.00 \$ 0.00 \$ 24,883.00 \$ 24,883.00 \$ 24,883.00 \$ 24,883.00	\$/Unit 72.00 21.00 0.00 0.00 0.00 0.00 0.00 0.00	\$ - \$ - \$ - \$ - \$ - \$ - \$ - \$ - \$ - \$ - \$ 19,160 \$ 19,160 \$ 139,968 \$ 25,872 \$ 0 \$ 0 \$ 0 \$ 0 \$ 0 \$ 0 \$ 0 \$ 0 \$ 0 \$ 0 \$ 0	DRY CROPLAND IRRIGATED CROP HAYLAND TAME PASTURE RIVER BOTTOM OTHER STATE/FEDERAL LEASE FARMSTEAD TOTAL Subject Improvements DWELLING REMOVAL OF OLD BUILDINGS 0 0 0 0 0 0 0 0 0 0 0 0 0	POOR 0 0 0 0 0 0 0 0 0 0 0 0	- - - - 2.82 2.82 2.82 2.82 0 0 0 0 0 0 0 0 0 0 0 0 0 0 0 0 0 0 0	0.00% 0.00% 0.00% 0.00% 0.00% 100.00% 100.00% Size 812 1 - - - - - - - - - - -	\$ 0.00 0 0.00 0 0.00 0 0.00 0 0.00 0 0.00 0	\$ 0 \$ 0 \$ 0 \$ 0 \$ 0 \$ 0 \$ 0 \$ 0 \$ 0 \$ 0
IRRIGATED CROP HAYLAND TAME PASTURE RIVER BOTTOM OTHER STATE/FEDERAL LEASE FARMSTEAD TOTAL LAND MIX ADJUSTMENT Sale #6 Improvements DWELLING	A	- - - - 0.77 0.77 0.77	\$ 0.00 \$ 0.00 \$ 0.00 \$ 0.00 \$ 0.00 \$ 0.00 \$ 0.00 \$ 24,883.00 \$ 24,883.00 \$ 24,883.00 \$ 24,883.00	\$/Unit 72.00 21.00 0.00 0.00 0.00 0.00 0.00 0.00	\$ - \$ - \$ - \$ - \$ - \$ - \$ - \$ - \$ - \$ - \$ 19,160 \$ 19,160 \$ 139,968 \$ 25,872 \$ 0 \$ 0 \$ 0 \$ 0 \$ 0 \$ 0 \$ 0 \$ 0 \$ 0 \$ 0 \$ 0 \$ 0 \$ 0 \$ 0 \$ 0	DRY CROPLAND IRRIGATED CROP HAYLAND TAME PASTURE RIVER BOTTOM OTHER STATE/FEDERAL LEASE FARMSTEAD TOTAL Subject Improvements DWELLING REMOVAL OF OLD BUILDINGS 0 0 0 0 0 0 0 0 0 0 0 0 0	POOR 0 0 0 0 0 0 0 0 0 0 0 0 0 0	- - - - 2.82 2.82 2.82 POOR 0 0 0 0 0 0 0 0 0 0 0 0 0 0 0 0 0 0	0.00% 0.00% 0.00% 0.00% 0.00% 100.00% 100.00% Size 812 1 - - - - - - - - - - - - - - - - - -	\$ 0.00 0 0 0 0 0 0 0 0 0 0 0 0 0 0 0 0 0 0	\$ 0 \$ 0 \$ 0 \$ 0 \$ 0 \$ 0 \$ 0 \$ 0 \$ 0 \$ 0
IRRIGATED CROP HAYLAND TAME PASTURE RIVER BOTTOM OTHER STATE/FEDERAL LEASE FARMSTEAD TOTAL LAND MIX ADJUSTMENT Sale #6 Improvements DWELLING	A	- - - - 0.77 0.77 0.77	\$ 0.00 \$ 0.00 \$ 0.00 \$ 0.00 \$ 0.00 \$ 0.00 \$ 0.00 \$ 24,883.00 \$ 24,883.00 \$ 24,883.00 \$ 24,883.00	\$/Unit 72.00 21.00 0.00 0.00 0.00 0.00 0.00 0.00	\$ - \$ - \$ - \$ - \$ - \$ - \$ - \$ - \$ - \$ - \$ - \$ 19,160 \$ 139,968 \$ 25,872 \$ 00 \$ 00 \$ 00 \$ 0 \$ 0 \$ 0 \$ 0 \$ 0 \$ 0 \$ 0 \$ 0 \$ 0 \$ 0 \$ 0 \$ 0 \$ 0 \$ 0 \$ 0 \$ 0	DRY CROPLAND IRRIGATED CROP HAYLAND TAME PASTURE RIVER BOTTOM OTHER STATE/FEDERAL LEASE FARMSTEAD TOTAL Subject Improvements DWELLING REMOVAL OF OLD BUILDINGS 0 0 0 0 0 0 0 0 0 0 0 0 0	POOR 0 0 0 0 0 0 0 0 0 0 0 0 0 0	- - - - 2.82 2.82 2.82 POOR 0 0 0 0 0 0 0 0 0 0 0 0 0 0 0 0 0 0	0.00% 0.00% 0.00% 0.00% 0.00% 100.00% 100.00% Size 812 1 - - - - - - - - - - - - - - - - - -	\$ 0.00 0 0 0 0 0 0 0 0 0 0 0 0 0 0 0 0 0 0 0	\$ 0 \$ 0 \$ 0 \$ 0 \$ 0 \$ 0 \$ 0 \$ 0 \$ 0 \$ 0
IRRIGATED CROP HAYLAND TAME PASTURE RIVER BOTTOM OTHER STATE/FEDERAL LEASE FARMSTEAD TOTAL LAND MIX ADJUSTMENT Sale #6 Improvements DWELLING	A	- - - - 0.77 0.77 0.77	\$ 0.00 \$ 0.00 \$ 0.00 \$ 0.00 \$ 0.00 \$ 0.00 \$ 0.00 \$ 24,883.00 \$ 24,883.00 \$ 24,883.00 \$ 24,883.00	\$/Unit 72.00 21.00 0.00 0.00 0.00 0.00 0.00 0.00	\$ - \$ - \$ - \$ - \$ - \$ - \$ - \$ - \$ - \$ - \$ - \$ 19,160 \$ 139,968 \$ 139,968 \$ 25,872 \$ 00 \$ 00 \$ 00 \$ 0 \$ 0 \$ 0 \$ 0 \$ 0 \$ 0 \$ 0 \$ 0 \$ 0 \$ 0 \$ 0 \$ 0 \$ 0 \$ 0 \$ 0 \$ 0 \$ 0	DRY CROPLAND IRRIGATED CROP HAYLAND TAME PASTURE RIVER BOTTOM OTHER STATE/FEDERAL LEASE FARMSTEAD TOTAL Subject Improvements DWELLING REMOVAL OF OLD BUILDINGS 0 0 0 0 0 0 0 0 0 0 0 0 0	POOR 0 0 0 0 0 0 0 0 0 0 0 0 0 0	- - - - 2.82 2.82 2.82 2.82 POOR 0 0 0 0 0 0 0 0 0 0 0 0 0 0 0 0 0 0	0.00% 0.00% 0.00% 0.00% 0.00% 100.00% 100.00% Size 812 1 - - - - - - - - - - - - - - - - - -	\$ 0.00 0 0 0 0 0 0 0 0 0 0 0 0 0 0 0 0 0 0 0	\$ 0 \$ 0 \$ 0 \$ 0 \$ 0 \$ 0 \$ 0 \$ 0 \$ 0 \$ 0


Sale #7	Sa	le	Value			Subject	Sub	oject	%	Value	
Category	Ac		Per Acre		Total	Category		cres	Total	Per Acre	Total
RANGELAND		-	\$ 0.00		\$-	RANGELAND		-	0.00%	\$ 0.00	\$ 0
DRY CROPLAND		-	\$ 0.00		\$-	DRY CROPLAND		-	0.00%		
IRRIGATED CROP		-	\$ 0.00		\$-	IRRIGATED CROP		-	0.00%	-	\$ 0
HAYLAND		-	\$ 0.00		\$-	HAYLAND		-	0.00%	•	\$ 0
TAME PASTURE		-	\$ 0.00		\$-	TAME PASTURE		-	0.00%		
RIVER BOTTOM		-	\$ 0.00		\$-	RIVER BOTTOM	-		0.00%	1	\$ 0
OTHER		-	\$ 0.00		\$ -	OTHER		-	0.00%		•
STATE/FEDERAL LEASE		-	\$ -		\$ -	STATE/FEDERAL LEASE		-	0.00%		\$ 0
FARMSTEAD		0.18	\$ 26,111.00		\$ 4,700	FARMSTEAD		2.82	<u>100.00%</u>	<u> </u>	\$ 26,111
TOTAL		0.18	\$ 26,111.00		\$ 4,700	TOTAL		2.82	100.00%	\$ 9,259.22	\$ 26,111
LAND MIX ADJUSTMENT	-			\$0							
								-			
Sale #7 Improvements	Utility	Cond.	Size	\$/Unit		Subject Improvements		Cond.	Size	\$/Unit	Contrib. Value
DWELLING	Α	Α	1,860	83.00	. ,	DWELLING	POOR	POOR	812	45.00	36,540
DETACHED GARAGE	Α	Α	960	27.00	\$ 25,920	REMOVAL OF OLD BUILDINGS	0	0	1	-15000.00	(15,000)
				0.00	\$0	0	0	0	-	0.00	-
				0.00		-		0	-	0.00	-
				0.00		0	0	0	-	0.00	-
				0.00	\$0	0	0	0	-	0.00	-
				0.00	\$0	0	0	0	-	0.00	-
				0.00	\$0	0	0	0	-	0.00	-
				0.00	\$0	0	0	0	-	0.00	-
				0.00	\$0	0	0	0	-	0.00	-
				0.00	\$0	0	0	0	-	0.00	-
				0.00	\$0	0	0	0	-	0.00	-
				0.00	\$0	0	0	0	-	0.00	-
TOTAL			Per Acre	###########	\$ 180,300	TOTAL			Per Acre	\$ 7,638.30	\$ 21,540
IMPROVEMENT ADJUSTME	INT			(\$ 994,028)							
Sale #8	Sa	le	Value			Subject	Subject		%	Value	
Category	Ac	res	Per Acre		Total	Category	Ac	res	Total	Per Acre	Total
							Acres				
RANGELAND											
		-	\$ 0.00		\$ -	RANGELAND		-	0.00%		
DRY CROPLAND		-	\$ 0.00 \$ 0.00		\$ - \$ -	RANGELAND DRY CROPLAND		-	0.00%	\$ 0.00	\$ 0
										\$ 0.00 \$ 0.00	\$ 0
DRY CROPLAND		-	\$ 0.00		\$-	DRY CROPLAND		-	0.00%	\$ 0.00 \$ 0.00 \$ 0.00	\$ 0 \$ 0
DRY CROPLAND IRRIGATED CROP		-	\$ 0.00 \$ 0.00		\$ - \$ -	DRY CROPLAND IRRIGATED CROP		-	0.00% 0.00%	\$ 0.00 \$ 0.00 \$ 0.00 \$ 0.00	\$ 0 \$ 0 \$ 0 \$ 0 \$ 0
DRY CROPLAND IRRIGATED CROP HAYLAND		-	\$ 0.00 \$ 0.00 \$ 0.00		\$ - \$ - \$ -	DRY CROPLAND IRRIGATED CROP HAYLAND			0.00% 0.00% 0.00%	\$ 0.00 \$ 0.00 \$ 0.00 \$ 0.00 \$ 0.00	\$ 0 \$ 0 \$ 0 \$ 0 \$ 0 \$ 0 \$ 0
DRY CROPLAND IRRIGATED CROP HAYLAND TAME PASTURE		-	\$ 0.00 \$ 0.00 \$ 0.00 \$ 0.00		\$ - \$ - \$ - \$ -	DRY CROPLAND IRRIGATED CROP HAYLAND TAME PASTURE			0.00% 0.00% 0.00% 0.00%	\$ 0.00 \$ 0.00 \$ 0.00 \$ 0.00 \$ 0.00 \$ 0.00 \$ 0.00	\$ 0 \$ 0 \$ 0 \$ 0 \$ 0 \$ 0 \$ 0 \$ 0 \$ 0
DRY CROPLAND IRRIGATED CROP HAYLAND TAME PASTURE RIVER BOTTOM			\$ 0.00 \$ 0.00 \$ 0.00 \$ 0.00 \$ 0.00 \$ 0.00		\$ - \$ - \$ - \$ - \$ - \$ - \$ - \$ - \$ - \$ -	DRY CROPLAND IRRIGATED CROP HAYLAND TAME PASTURE RIVER BOTTOM			0.00% 0.00% 0.00% 0.00%	\$ 0.00 \$ 0.00 \$ 0.00 \$ 0.00 \$ 0.00 \$ 0.00 \$ 0.00 \$ 0.00	\$ 0 \$ 0 \$ 0 \$ 0 \$ 0 \$ 0 \$ 0 \$ 0 \$ 0
DRY CROPLAND IRRIGATED CROP HAYLAND TAME PASTURE RIVER BOTTOM OTHER			\$ 0.00 \$ 0.00 \$ 0.00 \$ 0.00 \$ 0.00 \$ 0.00 \$ 0.00		\$ - \$ - \$ - \$ - \$ - \$ - \$ - \$ - \$ - \$ -	DRY CROPLAND IRRIGATED CROP HAYLAND TAME PASTURE RIVER BOTTOM OTHER			0.00% 0.00% 0.00% 0.00% 0.00%	\$ 0.00 \$ 0.00 \$ 0.00 \$ 0.00 \$ 0.00 \$ 0.00 \$ 0.00 \$ -	\$ 0 \$ 0 \$ 0 \$ 0 \$ 0 \$ 0 \$ 0 \$ 0 \$ 0 \$ 0
DRY CROPLAND IRRIGATED CROP HAYLAND TAME PASTURE RIVER BOTTOM OTHER STATE/FEDERAL LEASE			\$ 0.00 \$ 0.00 \$ 0.00 \$ 0.00 \$ 0.00 \$ 0.00 \$ 0.00 \$ -		\$ - \$ - \$ - \$ - \$ - \$ - \$ - \$ - \$ - \$ -	DRY CROPLAND IRRIGATED CROP HAYLAND TAME PASTURE RIVER BOTTOM OTHER STATE/FEDERAL LEASE			0.00% 0.00% 0.00% 0.00% 0.00% 0.00%	\$ 0.00 \$ 0.00	\$ 0 \$ 0 \$ 0 \$ 0 \$ 0 \$ 0 \$ 0 \$ 0 \$ 0 \$ 0
DRY CROPLAND IRRIGATED CROP HAYLAND TAME PASTURE RIVER BOTTOM OTHER STATE/FEDERAL LEASE FARMSTEAD		- - - - - - 6.13	\$ 0.00 \$ 0.00 \$ 0.00 \$ 0.00 \$ 0.00 \$ 0.00 \$ - \$ 18,012.00	\$ 0	\$ - \$ - \$ - \$ - \$ - \$ - \$ - \$ - \$ - \$ - \$ - \$ - \$ - \$ - \$ - \$ - \$ - \$ -	DRY CROPLAND IRRIGATED CROP HAYLAND TAME PASTURE RIVER BOTTOM OTHER STATE/FEDERAL LEASE FARMSTEAD		- - - - - - 2.82	0.00% 0.00% 0.00% 0.00% 0.00% 0.00% <u>100.00%</u>	\$ 0.00 \$ 0.00	\$ 0 \$ 0 \$ 0 \$ 0 \$ 0 \$ 0 \$ 0 \$ 0 \$ 0 \$ 0
DRY CROPLAND IRRIGATED CROP HAYLAND TAME PASTURE RIVER BOTTOM OTHER STATE/FEDERAL LEASE FARMSTEAD TOTAL		- - - - - - 6.13	\$ 0.00 \$ 0.00 \$ 0.00 \$ 0.00 \$ 0.00 \$ 0.00 \$ - \$ 18,012.00	\$ 0	\$ - \$ - \$ - \$ - \$ - \$ - \$ - \$ - \$ - \$ - \$ - \$ - \$ - \$ - \$ - \$ - \$ - \$ -	DRY CROPLAND IRRIGATED CROP HAYLAND TAME PASTURE RIVER BOTTOM OTHER STATE/FEDERAL LEASE FARMSTEAD		- - - - - - 2.82	0.00% 0.00% 0.00% 0.00% 0.00% 0.00% <u>100.00%</u>	\$ 0.00 \$ 0.00	\$ 0 \$ 0 \$ 0 \$ 0 \$ 0 \$ 0 \$ 0 \$ 0 \$ 0 \$ 0
DRY CROPLAND IRRIGATED CROP HAYLAND TAME PASTURE RIVER BOTTOM OTHER STATE/FEDERAL LEASE FARMSTEAD TOTAL	Utility	- - - - - 6.13 6.13	\$ 0.00 \$ 0.00 \$ 0.00 \$ 0.00 \$ 0.00 \$ 0.00 \$ - \$ 18,012.00	\$ 0 \$/Unit	\$ - \$ - \$ - \$ - \$ - \$ - \$ - \$ - \$ - \$ - \$ - \$ - \$ - \$ - \$ - \$ - \$ 110,414	DRY CROPLAND IRRIGATED CROP HAYLAND TAME PASTURE RIVER BOTTOM OTHER STATE/FEDERAL LEASE FARMSTEAD	Utility	- - - - - - - - - - - - - - - - - - -	0.00% 0.00% 0.00% 0.00% 0.00% 0.00% <u>100.00%</u>	\$ 0.00 \$ 0.00	\$ 0 \$ 0 \$ 0 \$ 0 \$ 0 \$ 0 \$ 0 \$ 0 \$ 0 \$ 0
DRY CROPLAND IRRIGATED CROP HAYLAND TAME PASTURE RIVER BOTTOM OTHER STATE/FEDERAL LEASE FARMSTEAD TOTAL LAND MIX ADJUSTMENT Sale #8 Improvements DWELLING	Utility	- - - - - 6.13 6.13	\$ 0.00 \$ 0.00 \$ 0.00 \$ 0.00 \$ 0.00 \$ 0.00 \$ - \$ 18,012.00 \$ 18,012.00		\$ - \$ - \$ - \$ - \$ - \$ - \$ - \$ - \$ - \$ - \$ 110,414 Contrib. Value	DRY CROPLAND IRRIGATED CROP HAYLAND TAME PASTURE RIVER BOTTOM OTHER STATE/FEDERAL LEASE FARMSTEAD TOTAL	Utility POOR	- - - - - - - - - - - - - - - - - - -	0.00% 0.00% 0.00% 0.00% 0.00% 100.00% 100.00%	\$ 0.00 \$	\$ 0 \$ 0 \$ 0 \$ 0 \$ 0 \$ 0 \$ 0 \$ 0
DRY CROPLAND IRRIGATED CROP HAYLAND TAME PASTURE RIVER BOTTOM OTHER STATE/FEDERAL LEASE FARMSTEAD TOTAL LAND MIX ADJUSTMENT Sale #8 Improvements		- - - - 6.13 6.13	\$ 0.00 \$ 0.00 \$ 0.00 \$ 0.00 \$ 0.00 \$ 0.00 \$ - \$ 18,012.00 \$ 18,012.00 \$ 18,012.00	\$/Unit 75.00 24.00	\$ - \$ - \$ - \$ - \$ - \$ - \$ - \$ -	DRY CROPLAND IRRIGATED CROP HAYLAND TAME PASTURE RIVER BOTTOM OTHER STATE/FEDERAL LEASE FARMSTEAD TOTAL Subject Improvements		- - - - 2.82 2.82 2.82	0.00% 0.00% 0.00% 0.00% 0.00% 100.00% 100.00% Size	\$ 0.00 \$ 0.00 \$ 0.00 \$ 0.00 \$ 0.00 \$ 0.00 \$ 0.00 \$ 0.00 \$ 18,012.00 \$ 6,387.23 \$/Unit	\$ 0 \$ 0 \$ 0 \$ 0 \$ 0 \$ 0 \$ 0 \$ 0 \$ 0 \$ 0
DRY CROPLAND IRRIGATED CROP HAYLAND TAME PASTURE RIVER BOTTOM OTHER STATE/FEDERAL LEASE FARMSTEAD TOTAL LAND MIX ADJUSTMENT Sale #8 Improvements DWELLING	A	- - - - 6.13 6.13 Cond. F	\$ 0.00 \$ 0.00 \$ 0.00 \$ 0.00 \$ 0.00 \$ 0.00 \$ - \$ 18,012.00 \$ 18,012.00 \$ 18,012.00 \$ 12,00	\$/Unit 75.00 24.00 0.00	\$ - \$ - \$ - \$ - \$ - \$ - \$ - \$ - \$ - \$ -	DRY CROPLAND IRRIGATED CROP HAYLAND TAME PASTURE RIVER BOTTOM OTHER STATE/FEDERAL LEASE FARMSTEAD TOTAL Subject Improvements DWELLING REMOVAL OF OLD BUILDINGS	POOR 0 0	- - - - 2.82 2.82 2.82 Cond. POOR	0.00% 0.00% 0.00% 0.00% 0.00% 100.00% 100.00% Size 812	\$ 0.00 \$ 0.00 \$ 0.00 \$ 0.00 \$ 0.00 \$ 0.00 \$ 0.00 \$ 0.00 \$ - \$ 18,012.00 \$ 6,387.23 \$ 18,012.00 \$ 6,387.23 \$ 18,012.00 \$ - \$ - \$ 18,012.00 \$ - \$ - \$ 18,012.00 \$ - \$ - \$ - \$ 18,012.00 \$ - \$ - \$ - \$ - \$ - \$ - \$ - \$ -	\$ 0 \$ 0 \$ 0 \$ 0 \$ 0 \$ 0 \$ 0 \$ 0 \$ 0 \$ 0
DRY CROPLAND IRRIGATED CROP HAYLAND TAME PASTURE RIVER BOTTOM OTHER STATE/FEDERAL LEASE FARMSTEAD TOTAL LAND MIX ADJUSTMENT Sale #8 Improvements DWELLING	A	- - - - 6.13 6.13 Cond. F	\$ 0.00 \$ 0.00 \$ 0.00 \$ 0.00 \$ 0.00 \$ 0.00 \$ - \$ 18,012.00 \$ 18,012.00 \$ 18,012.00 \$ 12,00	\$/Unit 75.00 24.00 0.00 0.00	\$	DRY CROPLAND IRRIGATED CROP HAYLAND TAME PASTURE RIVER BOTTOM OTHER STATE/FEDERAL LEASE FARMSTEAD TOTAL Subject Improvements DWELLING REMOVAL OF OLD BUILDINGS	POOR 0 0	- - - - 2.82 2.82 Cond. POOR 0	0.00% 0.00% 0.00% 0.00% 0.00% 100.00% 100.00% Size 812 1	\$ 0.00 \$ 0.00 \$ 0.00 \$ 0.00 \$ 0.00 \$ 0.00 \$ 0.00 \$ - \$ 18,012.00 \$ 6,387.23 \$/Unit \$/Unit 45.00 -15000.00	\$ 0 \$ 0 \$ 0 \$ 0 \$ 0 \$ 0 \$ 0 \$ 0
DRY CROPLAND IRRIGATED CROP HAYLAND TAME PASTURE RIVER BOTTOM OTHER STATE/FEDERAL LEASE FARMSTEAD TOTAL LAND MIX ADJUSTMENT Sale #8 Improvements DWELLING	A	- - - - 6.13 6.13 Cond. F	\$ 0.00 \$ 0.00 \$ 0.00 \$ 0.00 \$ 0.00 \$ 0.00 \$ - \$ 18,012.00 \$ 18,012.00 \$ 18,012.00 \$ 12,00	\$/Unit 75.00 24.00 0.00	\$	DRY CROPLAND IRRIGATED CROP HAYLAND TAME PASTURE RIVER BOTTOM OTHER STATE/FEDERAL LEASE FARMSTEAD TOTAL Subject Improvements DWELLING REMOVAL OF OLD BUILDINGS 0	POOR 0 0 0	- - - - 2.82 2.82 2.82 Cond. POOR 0 0	0.00% 0.00% 0.00% 0.00% 0.00% 100.00% 100.00% Size 812 1 -	\$ 0.00 \$ 0.00 \$ 0.00 \$ 0.00 \$ 0.00 \$ 0.00 \$ 0.00 \$ 0.00 \$ - \$ 18,012.00 \$ 6,387.23 \$ 18,012.00 \$ 6,387.23 \$ 18,012.00 \$ - \$ - \$ 18,012.00 \$ - \$ - \$ 18,012.00 \$ - \$ - \$ - \$ 18,012.00 \$ - \$ - \$ - \$ - \$ - \$ - \$ - \$ -	\$ 0 \$ 0 \$ 0 \$ 0 \$ 0 \$ 0 \$ 0 \$ 0
DRY CROPLAND IRRIGATED CROP HAYLAND TAME PASTURE RIVER BOTTOM OTHER STATE/FEDERAL LEASE FARMSTEAD TOTAL LAND MIX ADJUSTMENT Sale #8 Improvements DWELLING	A	- - - - 6.13 6.13 Cond. F	\$ 0.00 \$ 0.00 \$ 0.00 \$ 0.00 \$ 0.00 \$ 0.00 \$ - \$ 18,012.00 \$ 18,012.00 \$ 18,012.00 \$ 12,00	\$/Unit 75.00 24.00 0.00 0.00	\$	DRY CROPLAND IRRIGATED CROP HAYLAND TAME PASTURE RIVER BOTTOM OTHER STATE/FEDERAL LEASE FARMSTEAD TOTAL Subject Improvements DWELLING REMOVAL OF OLD BUILDINGS 0 0	POOR 0 0 0 0	- - - - 2.82 2.82 2.82 Cond. POOR 0 0	0.00% 0.00% 0.00% 0.00% 0.00% 100.00% 100.00% Size 812 1 -	\$ 0.00 \$ 0.00 \$ 0.00 \$ 0.00 \$ 0.00 \$ 0.00 \$ 0.00 \$ 0.00 \$ - \$ 18,012.00 \$ 6,387.23 \$ 18,012.00 \$ - \$ - \$ 18,012.00 \$ - \$ - \$ 18,012.00 \$ - \$ - \$ - \$ 18,012.00 \$ - \$ - \$ - \$ - \$ - \$ - \$ - \$ -	\$ 0 \$ 0 \$ 0 \$ 0 \$ 0 \$ 0 \$ 0 \$ 0 \$ 0 \$ 0
DRY CROPLAND IRRIGATED CROP HAYLAND TAME PASTURE RIVER BOTTOM OTHER STATE/FEDERAL LEASE FARMSTEAD TOTAL LAND MIX ADJUSTMENT Sale #8 Improvements DWELLING	A	- - - - 6.13 6.13 Cond. F	\$ 0.00 \$ 0.00 \$ 0.00 \$ 0.00 \$ 0.00 \$ 0.00 \$ - \$ 18,012.00 \$ 18,012.00 \$ 18,012.00 \$ 12,00	\$/Unit 75.00 24.00 0.00 0.00 0.00	\$ - \$ - \$ - \$ - \$ - \$ - \$ - \$ - \$ - \$ - \$ 110,414 \$ 110,414 \$ 90,000 \$ 90,000 \$ 90,000 \$ 0 \$ 0 \$ 0 \$ 0 \$ 0 \$ 0 \$ 0 \$ 0	DRY CROPLAND IRRIGATED CROP HAYLAND TAME PASTURE RIVER BOTTOM OTHER STATE/FEDERAL LEASE FARMSTEAD TOTAL Subject Improvements DWELLING REMOVAL OF OLD BUILDINGS 0 0	POOR 0 0 0 0 0	- - - - 2.82 2.82 2.82 Cond. POOR 0 0 0	0.00% 0.00% 0.00% 0.00% 0.00% 100.00% 5ize 812 1 -	\$ 0.00 \$ 0.00	\$ 0 \$ 0 0 \$ 0 0 \$ 0 0 \$ 0 \$
DRY CROPLAND IRRIGATED CROP HAYLAND TAME PASTURE RIVER BOTTOM OTHER STATE/FEDERAL LEASE FARMSTEAD TOTAL LAND MIX ADJUSTMENT Sale #8 Improvements DWELLING	A	- - - - 6.13 6.13 Cond. F	\$ 0.00 \$ 0.00 \$ 0.00 \$ 0.00 \$ 0.00 \$ 0.00 \$ - \$ 18,012.00 \$ 18,012.00 \$ 18,012.00 \$ 12,00	\$/Unit 75.00 24.00 0.00 0.00 0.00 0.00	\$ - \$ - \$ - \$ - \$ - \$ - \$ - \$ - \$ - \$ - \$ 110,414 Contrib. Value \$ 90,000 \$ 90,000 \$ 0 \$ 0 \$ 0 \$ 0 \$ 0 \$ 0 \$ 0 \$ 0 \$ 0 \$ 0	DRY CROPLAND IRRIGATED CROP HAYLAND TAME PASTURE RIVER BOTTOM OTHER STATE/FEDERAL LEASE FARMSTEAD TOTAL Subject Improvements DWELLING REMOVAL OF OLD BUILDINGS 0 0 0	POOR 0 0 0 0 0 0 0	- - - - 2.82 2.82 2.82 POOR 0 0 0 0 0	0.00% 0.00% 0.00% 0.00% 0.00% 100.00% 5ize 812 1 - -	\$ 0.00 \$ 0.00 \$ 0.00 \$ 0.00 \$ 0.00 \$ 0.00 \$ 0.00 \$ 5 18,012.00 \$ 6,387.23 \$ 5 45.00 -15000.00 0.00 0.00 0.00 0.00 0.00 0.00 0	\$ 0 \$ 0 0 \$ 0 0 \$ 0 0 \$ 0 \$
DRY CROPLAND IRRIGATED CROP HAYLAND TAME PASTURE RIVER BOTTOM OTHER STATE/FEDERAL LEASE FARMSTEAD TOTAL LAND MIX ADJUSTMENT Sale #8 Improvements DWELLING	A	- - - - 6.13 6.13 Cond. F	\$ 0.00 \$ 0.00 \$ 0.00 \$ 0.00 \$ 0.00 \$ 0.00 \$ - \$ 18,012.00 \$ 18,012.00 \$ 18,012.00 \$ 12,00	\$/Unit 75.00 24.00 0.00 0.00 0.00 0.00 0.00	\$ - \$ - \$ - \$ - \$ - \$ - \$ - \$ - \$ - \$ - \$ 110,414 Contrib. Value \$ 90,000 \$ 90,000 \$ 90,000 \$ 0 \$ 0 \$ 0 \$ 0 \$ 0 \$ 0 \$ 0 \$ 0 \$ 0 \$ 0	DRY CROPLAND IRRIGATED CROP HAYLAND TAME PASTURE RIVER BOTTOM OTHER STATE/FEDERAL LEASE FARMSTEAD TOTAL Subject Improvements DWELLING REMOVAL OF OLD BUILDINGS 0 0 0 0 0	POOR 0 0 0 0 0 0 0 0	- - - - 2.82 2.82 2.82 Cond. POOR 0 0 0 0 0 0 0 0	0.00% 0.00% 0.00% 0.00% 0.00% 100.00% 100.00% Size 812 1 - - - -	\$ 0.00 \$ 0.00 \$ 0.00 \$ 0.00 \$ 0.00 \$ 0.00 \$ 0.00 \$ 18,012.00 \$ 6,387.23 \$ \$ //Unit 45.00 -15000.00 0.00 0.00 0.00 0.00 0.00 0.00 0	\$ 0 \$ 0 0 \$ 0 0 \$ 0 0 \$ 0 0 \$ 0 0 0 \$ 0 0 \$ 0 \$
DRY CROPLAND IRRIGATED CROP HAYLAND TAME PASTURE RIVER BOTTOM OTHER STATE/FEDERAL LEASE FARMSTEAD TOTAL LAND MIX ADJUSTMENT Sale #8 Improvements DWELLING	A	- - - - 6.13 6.13 Cond. F	\$ 0.00 \$ 0.00 \$ 0.00 \$ 0.00 \$ 0.00 \$ 0.00 \$ - \$ 18,012.00 \$ 18,012.00 \$ 18,012.00 \$ 12,00	\$/Unit 75.00 24.00 0.00 0.00 0.00 0.00 0.00 0.00	\$ - \$ - \$ - \$ - \$ - \$ - \$ - \$ - \$ - \$ - \$ 110,414 Contrib. Value \$ 90,000 \$ 90,000 \$ 90,000 \$ 00 \$ 00 \$ 0 \$ 0 \$ 0 \$ 0 \$ 0 \$ 0 \$ 0 \$ 0	DRY CROPLAND IRRIGATED CROP HAYLAND TAME PASTURE RIVER BOTTOM OTHER STATE/FEDERAL LEASE FARMSTEAD TOTAL Subject Improvements DWELLING REMOVAL OF OLD BUILDINGS 0 0 0 0 0 0 0 0 0 0 0 0 0	POOR 0 0 0 0 0 0 0 0 0 0	- - - - 2.82 2.82 2.82 Cond. POOR 0 0 0 0 0 0 0 0 0 0 0 0 0 0 0 0 0 0	0.00% 0.00% 0.00% 0.00% 0.00% 100.00% 100.00% Size 812 1 - - - - - - -	\$ 0.00 \$ 0.00 \$ 0.00 \$ 0.00 \$ 0.00 \$ 0.00 \$ 0.00 \$ 18,012.00 \$ 6,387.23 \$ \$ \$ \$ \$ \$ \$ \$ \$ \$ \$ \$ \$ \$ \$ \$ \$ \$	\$ 0 \$ 0 0 \$ 0 \$ 0 0 \$ 0 0 \$ 0 0 \$ 0 0 \$ 0 \$
DRY CROPLAND IRRIGATED CROP HAYLAND TAME PASTURE RIVER BOTTOM OTHER STATE/FEDERAL LEASE FARMSTEAD TOTAL LAND MIX ADJUSTMENT Sale #8 Improvements DWELLING	A	- - - - 6.13 6.13 Cond. F	\$ 0.00 \$ 0.00 \$ 0.00 \$ 0.00 \$ 0.00 \$ 0.00 \$ - \$ 18,012.00 \$ 18,012.00 \$ 18,012.00 \$ 12,00	\$/Unit 75.00 24.00 0.00 0.00 0.00 0.00 0.00 0.00	\$ - \$ - \$ - \$ - \$ - \$ - \$ - \$ - \$ - \$ - \$ - \$ - \$ - \$ - \$ - \$ - \$ - \$ 00 \$ 00 \$ 0 \$ 0 \$ 0 \$ 0 \$ 0 \$ 0 \$ 0 \$ 0 \$ 0 \$ 0	DRY CROPLAND IRRIGATED CROP HAYLAND TAME PASTURE RIVER BOTTOM OTHER STATE/FEDERAL LEASE FARMSTEAD TOTAL Subject Improvements DWELLING REMOVAL OF OLD BUILDINGS 0 0 0 0 0 0 0 0 0 0 0 0 0	POOR 0 0 0 0 0 0 0 0 0 0 0 0	- - - - 2.82 2.82 2.82 0 0 0 0 0 0 0 0 0 0 0 0 0 0 0 0 0 0 0	0.00% 0.00% 0.00% 0.00% 0.00% 100.00% 100.00% Size 812 1 - - - - - - - - - - -	\$ 0.00 \$ 0.00 0.00 0.00 0.00 0.00 0.00 0.00 0.00 0.00 0.00	\$ 0 \$ 0 0 \$ 0 0 \$ 0 0 \$ 0 0 \$ 0 0 0 \$ 0 0 \$ 0 \$
DRY CROPLAND IRRIGATED CROP HAYLAND TAME PASTURE RIVER BOTTOM OTHER STATE/FEDERAL LEASE FARMSTEAD TOTAL LAND MIX ADJUSTMENT Sale #8 Improvements DWELLING	A	- - - - 6.13 6.13 Cond. F	\$ 0.00 \$ 0.00 \$ 0.00 \$ 0.00 \$ 0.00 \$ 0.00 \$ - \$ 18,012.00 \$ 18,012.00 \$ 18,012.00 \$ 12,00	\$/Unit 75.00 24.00 0.00 0.00 0.00 0.00 0.00 0.00	\$ - \$ - \$ - \$ - \$ - \$ - \$ - \$ - \$ - \$ - \$ - \$ - \$ - \$ - \$ - \$ - \$ - \$ 00 \$ 00 \$ 00 \$ 0 \$ 0 \$ 0 \$ 0 \$ 0 \$ 0 \$ 0 \$ 0 \$ 0 \$ 0	DRY CROPLAND IRRIGATED CROP HAYLAND TAME PASTURE RIVER BOTTOM OTHER STATE/FEDERAL LEASE FARMSTEAD TOTAL Subject Improvements DWELLING REMOVAL OF OLD BUILDINGS 0 0 0 0 0 0 0 0 0 0 0 0 0 0 0 0 0 0 0	POOR 0 0 0 0 0 0 0 0 0 0 0 0 0	- - - - 2.82 2.82 2.82 2.82 0 0 0 0 0 0 0 0 0 0 0 0 0 0 0 0 0 0 0	0.00% 0.00% 0.00% 0.00% 0.00% 100.00% Size 812 1 - - - - - - - - - - - - - - - - - -	\$ 0.00 \$ 0.00 \$ 0.00 \$ 0.00 \$ 0.00 \$ 0.00 \$ 18,012.00 \$ 18,012.00 \$ 18,012.00 \$ 18,012.00 \$ 18,012.00 \$ 0.00 0.00	\$ 0 \$ 0 0 \$ 0 0 \$ 0 0 \$ 0 \$
DRY CROPLAND IRRIGATED CROP HAYLAND TAME PASTURE RIVER BOTTOM OTHER STATE/FEDERAL LEASE FARMSTEAD TOTAL LAND MIX ADJUSTMENT Sale #8 Improvements DWELLING	A	- - - - 6.13 6.13 Cond. F	\$ 0.00 \$ 0.00 \$ 0.00 \$ 0.00 \$ 0.00 \$ 0.00 \$ - \$ 18,012.00 \$ 18,012.00 \$ 18,012.00 \$ 12,00	\$/Unit 75.00 24.00 0.00 0.00 0.00 0.00 0.00 0.00	\$ - \$ - \$ - \$ - \$ - \$ - \$ - \$ - \$ - \$ - \$ 110,414 \$ 110,414 \$ 90,000 \$ 90,000 \$ 90,000 \$ 0 \$ 0 \$ 0 \$ 0 \$ 0 \$ 0 \$ 0 \$ 0 \$ 0 \$ 0 \$ 0 \$ 0 \$ 0 \$ 0	DRY CROPLAND IRRIGATED CROP HAYLAND TAME PASTURE RIVER BOTTOM OTHER STATE/FEDERAL LEASE FARMSTEAD TOTAL Subject Improvements DWELLING REMOVAL OF OLD BUILDINGS 0 0 0 0 0 0 0 0 0 0 0 0 0	POOR 0 0 0 0 0 0 0 0 0 0 0 0 0 0	- - - - 2.82 2.82 2.82 POOR 0 0 0 0 0 0 0 0 0 0 0 0 0 0 0 0 0 0	0.00% 0.00% 0.00% 0.00% 0.00% 100.00% 100.00% Size 812 1 - - - - - - - - - - - - - - - - - -	\$ 0.00 \$ 0.00 \$ 0.00 \$ 0.00 \$ 0.00 \$ 0.00 \$ 0.00 \$ 0.00 \$ 5 5 5 5 5 5 5 5 5 5 5 5 5 5 5 5 5 5	\$ 0 \$ 18,012 \$ 18,012 Contrib. Value 36,540 (15,000)
DRY CROPLAND IRRIGATED CROP HAYLAND TAME PASTURE RIVER BOTTOM OTHER STATE/FEDERAL LEASE FARMSTEAD TOTAL LAND MIX ADJUSTMENT Sale #8 Improvements DWELLING	A	- - - - 6.13 6.13 Cond. F	\$ 0.00 \$ 0.00 \$ 0.00 \$ 0.00 \$ 0.00 \$ 0.00 \$ - \$ 18,012.00 \$ 18,012.00 \$ 18,012.00 \$ 12,00	\$/Unit 75.00 24.00 0.00 0.00 0.00 0.00 0.00 0.00	\$ - \$ - \$ - \$ - \$ - \$ - \$ - \$ - \$ - \$ - \$ 110,414 Contrib. Value \$ 90,000 \$ 90,000 \$ 00 \$ 00 \$ 00 \$ 0 \$ 0 \$ 0 \$ 0 \$ 0 \$ 0 \$ 0 \$ 0 \$ 0 \$ 0 \$ 0 \$ 0 \$ 0 \$ 0 \$ 0 \$ 0	DRY CROPLAND IRRIGATED CROP HAYLAND TAME PASTURE RIVER BOTTOM OTHER STATE/FEDERAL LEASE FARMSTEAD TOTAL Subject Improvements DWELLING REMOVAL OF OLD BUILDINGS 0 0 0 0 0 0 0 0 0 0 0 0 0	POOR 0 0 0 0 0 0 0 0 0 0 0 0 0 0	- - - - 2.82 2.82 2.82 POOR 0 0 0 0 0 0 0 0 0 0 0 0 0 0 0 0 0 0	0.00% 0.00% 0.00% 0.00% 0.00% 100.00% 100.00% Size 812 1 - - - - - - - - - - - - - - - - - -	\$ 0.00 \$ 0.00 \$ 0.00 \$ 0.00 \$ 0.00 \$ 0.00 \$ 0.00 \$ 0.00 \$ 0.00 0.0	\$ 0 \$ 18,012 \$ 18,012 \$ 18,012 \$ 0 \$ 18,012 \$ 0 \$ 18,012 \$ 0 \$ 0 0 \$ 0 0 0 \$ 0 0 \$ 0 0 \$ 0 0 \$ 0 \$

PROPERTY MAP

State of Montana Sale #2040 Valley County, Montana, AC +/-



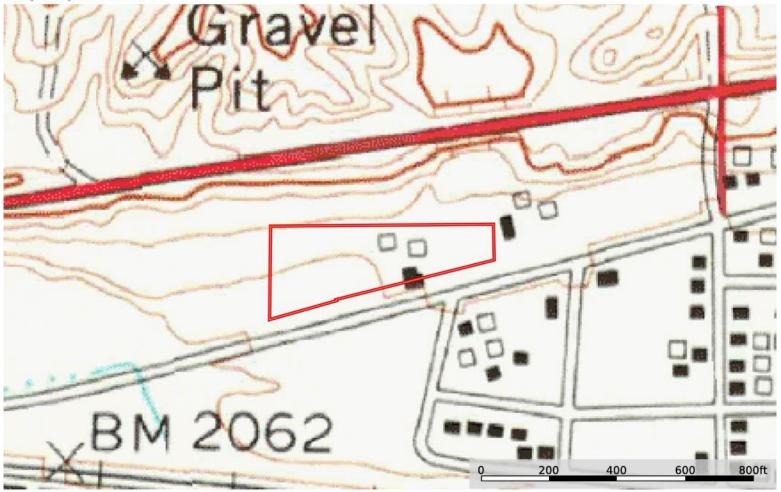
Scott Crosby scottcrosby@crosbyanalytics.com



The information contained herein was obtained from sources deemed to be reliable. Land id¹⁴⁸ Services makes no warranties or guarantees as to the completeness or accuracy thereof.

ТОРО МАР

State of Montana Sale #2040 Valley County, Montana, AC +/-



D Boundary

Scott Crosby scottcrosby@crosbyanalytics.com



ain was obtained from sources In a manufactor contained named was obtained from solutions benefit to be infable. Land M^{rsc} Services makes no warranties or guarantees as to the omplateness or accuracy thereof.

SOILS MAP

State of Montana Sale #2040 Valley County, Montana, AC +/-



Scott Crosby scottcrosby@crosbyanalytics.com



|D Boundary 2.81 ac

SOIL CODE	SOIL DESCRIPTION	ACRES	%	CPI	NCCPI	CAP
46	Phillips loam, 0 to 4 percent slopes	2.5	88.97	0	18	3e
60	Sunburst clay loam, 15 to 60 percent slopes	0.31	11.03	0	4	7e
TOTALS		2.81(*)	100%	-	16.46	3.44

(*) Total acres may differ in the second decimal compared to the sum of each acreage soil. This is due to a round error because we only show the acres of each soil with two decimal.

Capability Legend

Increased Limitations and Hazards

Decreased Adaptability and Freedom of Choice Users

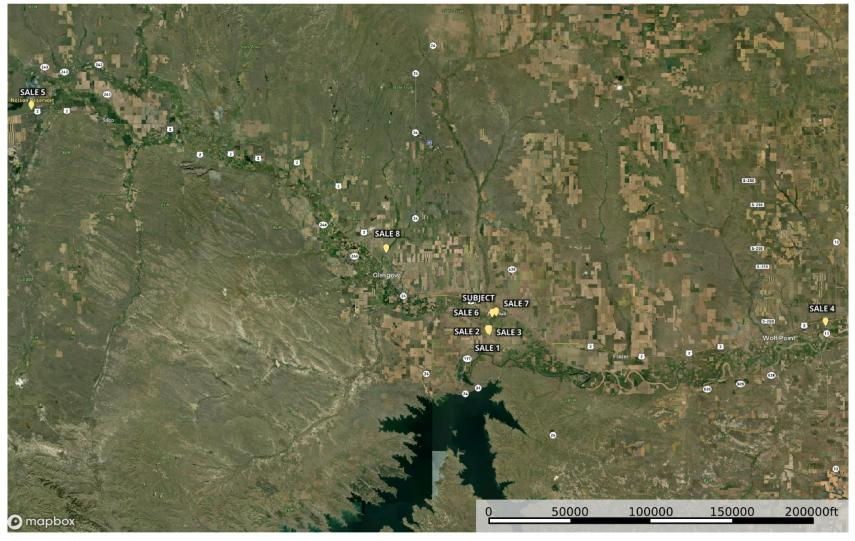
Land, Capability									
	1	2	3	4	5	6	7	8	
'Wild Life'	٠	•	٠	•	•	•	•	•	
Forestry	٠	٠	٠	٠	٠	٠	•		
Limited	•	٠	•	٠	•	٠	•		
Moderate	•	•	٠	•	•	•			
Intense	•	•	•	•	•				
Limited	٠	٠	٠	٠					
Moderate	•	٠	٠						
Intense	٠	٠							
Very Intense	٠								

Grazing Cultivation

- (c) climatic limitations (e) susceptibility to erosion
- (s) soil limitations within the rooting zone (w) excess of water

COMPARABLE SALES LOCATION MAP

State of Montana Sale #2040 Comparable Sales Location Valley County, Montana, AC +/-



Marker 1 🌟 Star 1 D Boundary

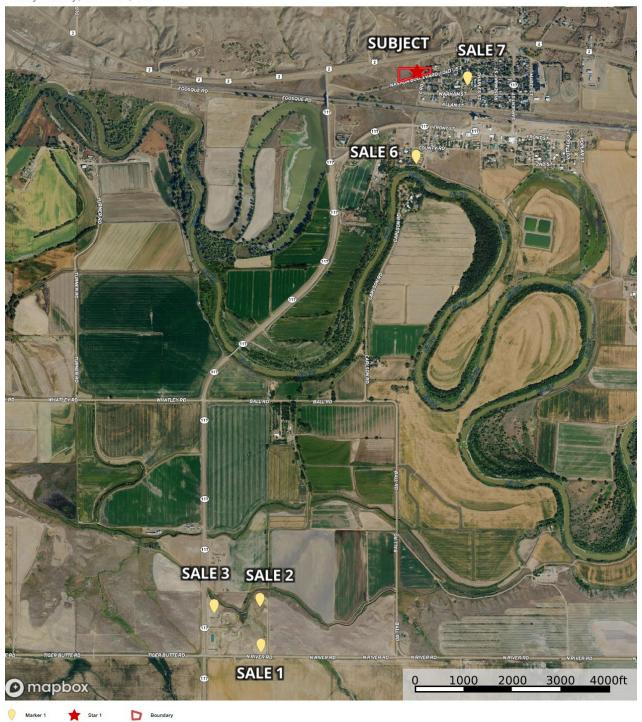
Scott Crosby scottcrosby@crosbyanalytics.com



The information contained herein was obtained from sources deemed to be reliable. Land id™ Services makes no warranties or guarantees as to the completeness or accuracy thereof.

COMPARABLE SALES LOCATION MAP ZOOMED IN

State of Montana Sale #2040 Comparable Sales Location Valley County, Montana, AC +/-



Scott Crosby scottcrosby@crosbyanalytics.com



The information contained herein was obtained from sources deemed to be reliable. Land id* Services makes no warranties or guarantees as to the completeness or accuracy thereof.

Exposure Time

When analyzing sales to determine an exposure time for the subject, sales were sought that had influences like the subject. There were 90 sales analyzed. The following is the analysis:

Number of Sales Analyzed	90
Max Months on Market	25.00
Min Months on Market	0.07
Mean Months	5.15
Median Months	3

Out of these 90 sales, only 11 were over 12 months (25, 18.67, 15, 20.03, 19, 21.53, 18, 22.5, 21.83, 21.23, 19.37).

Growth %		8.6	59%	
Average	\$162,418	\$167,750	\$188,094	\$208,554
	\$106,000			
	\$215,000		\$128,500	
	\$117,000	\$180,000	\$185,000	\$63,500
	\$83	\$325,000	\$234,750	\$92,375
	\$339,900	\$96,750	\$230,000	\$265,500
	\$83,327	\$35,000	\$200,000	\$195,000
	\$118,000	\$48,000	\$125,000	\$435,000
	\$167,450	\$220,000	\$189,000	\$200,000
	\$315,000	\$269,500	\$212,500	\$208,500
	Median Sales Price - 2020	Median Sales Price - 2021	Median Sales Price - 2022	Median Sales Price - 2023
	Market Adjustment Support Median Sales Price - 2020			

October 27, 2022 400 11330-00 Page 1 of 1 General Abstract

	STATE OF MONTANA
1	DEPARTMENT OF NATURAL RESOURCES AND CONSERVATION
	1424 9TH A VENUE P.O. BOX 201601 HELENA, MONTANA 59620-1601
	GENERAL ABSTRACT
Water Right Number:	400 11330-00 STATEMENT OF CLAIM
	Version: 1 ORIGINAL RIGHT
0	Version Status: ACTIVE
Owners:	MONTANA STATE BOARD OF LAND COMMISSIONERS TRUST LAND MANAGEMENT DIVISION PO BOX 201601 HELENA, MT 59620-1601
Priority Date:	APRIL 15, 1931
Enforceable Priority Date: APRIL 15, 1931	
Type of Historical Right	: USE
Purpose (use):	DOMESTIC
Maximum Flow Rate:	5.00 GPM
Maximum Volume:	2.00 AC-FT
Households:	1
Maximum Acres:	0.50
Source Name:	GROUNDWATER
Source Type:	GROUNDWATER
Point of Diversion and Means of Diversion:	
<u>m</u> 1	GovtLot Otr Sec Sec Twp Rge County SWNESE 36 28N 41E VALLEY
Period of Diversio Diversion Means:	n: JANUARY 1 TO DECEMBER 31 WELL
Period of Use:	JANUARY 1 to DECEMBER 31
Place of Use: <u>ID</u> <u>Acres</u> 1 0.50 Total: 0.50	SWNESE 36 28N 41E VALLEY

Remarks:

STARTING IN 2008, PERIOD OF DIVERSION WAS ADDED TO MOST CLAIM ABSTRACTS, INCLUDING THIS ONE.